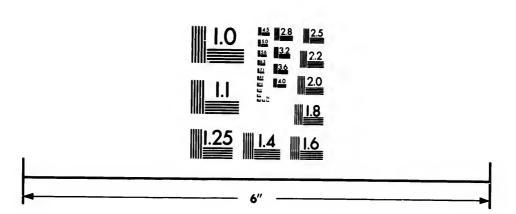


IMAGE EVALUATION TEST TARGET (MT-3)



Photographic Sciences Corporation

23 WEST MAIN STREET WEBSTER, N.Y. 14580 (716) 872-4503

SIM STATE STATE OF THE STATE OF



CIHM/ICMH Microfiche Series. CIHM/ICMH Collection de microfiches.



Canadian Institute for Historical Microreproductions / Institut canadian de microreproductions historiques



(C) 1983

## Technical and Bibliographic Notes/Notes techniques et bibliographiques

Th to

Th po of file

Or be the sic otl firs sic or

The sha

Ma diff ent beg rigi req me

	12X	16X	20X		24X		28X		32X
			1						
	item is filmed at the locument est filmé a 14X					26X		30X	
Q	Additional commer Commentaires sup		Various pagings.						
	Blank leaves added appear within the thave been omitted its e peut que certa lors d'une restaurat mais, lorsque cela pas été filmées.	during restora ext. Whenever from filming/ lines pages blar tion apparaisser	tion ma; possible, these nches ajoutées nt dans le texte,		Pages wh slips, tissi ensure the Les pages obscurcies etc., ont é obtenir la	ues, etc., best po totaleme par un ité filmée	have bee ssible ima ent ou par feuillet d'o es à nouve	n refilm ge/ tielleme errata, u eau de fa	ed to int ne pelure,
	Tight binding may along interior marg Lare liure serrée pe	in/ ut causer de l'o	ombre ou de la		Only editi Seule édit				
	Bound with other n Relié avec d'autres				Includes s Comprend				ire
	Coloured plates and Planches et/ou illus				Quality of Qualité in			on	
	Coloured ink (i.e. o Encre de couleur (i.				Showthro Transpare				
	Coloured maps/ Cartes géographiqu	ies en couleur			Pages det Pages dét				
	Cover title missing, Le titre de couvertu				Pages disc Pages déc				
	Covers restored and Couverture restaure				Pages res Pages res				
	Covers damaged/ Couverture endomi	magée			Pages dar Pages end		ies		
	Coloured covers/ Couverture de coul	eur			Coloured Pages de				
The Institute has attempted to obtain the best original copy available for filming. Features of this copy which may be bibliographically unique, which may alter any of the images in the reproduction, or which may significantly change the usual method of filming, are checked below.			qu'il de c poin une mod	L'Institut a microfilmé le meilleur exemplaire qu'il lui a été possible de se procurer. Les détails de cet exemplaire qui sont peut-être uniques du point de vue bibliographique, qui peuvent modifier une image reproduite, ou qui peuvent exiger une modification dans la méthode normale de filmage sont indiqués ci-dessous.					

re étails es du nodifier

s au nodifier er une ilmage

es

errata i to

e pelure, on à

32X

The copy filmed here has been reproduced thanks to the generosity of:

Library of the Public Archives of Canada

The images appearing here are the best quality possible considering the condition and legibility of the original copy and in keeping with the filming contract specifications.

Original copies in printed paper covers are filmed beginning with the front cover and ending on the last page with a printed or illustrated impression, or the back cover when appropriate. All other original copies are filmed beginning on the first page with a printed or illustrated impression, and ending on the last page with a printed or illustrated impression.

The last recorded frame on each microfiche shall contain the symbol → (meaning "CONTINUED"), or the symbol ▼ (meaning "END"), whichever applies.

Maps, plates, charts, etc., may be filmed at different reduction ratios. Those too large to be entirely included in one exposure are filmed beginning in the upper left hand corner, left to right and top to bottom, as many frames as required. The following diagrams illustrate the method:

L'exemplaire filmé fut reproduit grâce à la générosité de:

La bibliothèque des Archives publiques du Canada

Les images suivantes ont été reproduites avec le plus grand soin, compte tenu de la condition et de la netteté de l'exemplaire filmé, et en conformité avec les conditions du contrat de filmage.

Les exemplaires originaux dont la couverture en papier est imprimée sont filmés en commençant par le premier plat et en terminant soit par la dernière page qui comporte une empreinte d'impression ou d'illustration, soit par le second plat, selon le cas. Tous les autres exemplaires originaux sont filmés en commençant par la première page qui comporte une empreinte d'impression ou d'illustration et en terminant par la dernière page qui comporte une telle empreinte.

Un des symboles suivants apparaîtra sur la dernière image de chaque microfiche, selon le cas: le symbole → signifie "A SUIVRE", le symbole ▼ signifie "FIN".

Les cartes, planches, tableaux, etc., peuvent être filmés à des taux de réduction différents.
Lorsque le document est trop grand pour être reproduit en un seul cliché, il est filmé à partir de l'angle supérieur gauche, de gauche à droite, et de haut en bas, en prenant le nombre d'images nécessaire. Les diagrammes suivants illustrent la méthode.

1	2	3

1	
2	
3	

1	2	3
4	5	6

E

\_\_\_

# **NARRATIVE**

OF AN

## EXPEDITION TO THE SHORES

OF

## THE ARCTIC SEA

IN 1846 AND 1847.

BY JOHN RAE,

HUDSON BAY COMPANY'S SERVICE, COMMANDER OF THE EXPEDITION.

WITH MAPS.



LONDON:
T. & W. BOONE, 29, NEW BOND STREET.

1850.

G 657 1845 Ho

MARCHANT SINGER AND CO., PRINTERS, INGRAM-COURF, FENCHURCH-STRFET.

624/12

# SIR GEORGE SIMPSON,

Governor-in-Chief of Rupert's Lund,

THE ZEALOUS PROMOTER OF ARCTIC DISCOVERY,

### THIS VOLUME IS INSCRIBED

AS A TRIBUTE OF RESPECT AND REGARD

BY THE AUTHOR.

Obje in

green Crower Sin

Depa isla run In W Ke ler of by sec vice

Rece Cr of

## CONTENTS.

## CHAPTER I.

Object and plan of the Expedition—Equipment at York Factory—Boats
—Crews—Articles useful in an Arctic Voyage—Breaking up of the ice
in Hayes and Nelson Rivers—Departure from York Factory—Progress retarded by the ice—First night at sea—Reflections—Rupert's
Creek—Unbroken fields of ice—Broad River—Description of the
Coast—Double Cape Churchill—Open sea to the north and north
west—Arrive at Churchill—White whales—Mode of cutching them—
Sir George Simpson's instructions—Stock of provisions

#### CHAPTER II.

Depart from Churchill—A gale—Anchor in Knap's Bay—Land on an island—Esquimaux graves—Visited by Esquimaux—A large river running into Knap's Bay—Nevill's Bay—Corbet's Inlet—Rankin's Inlet—Cape Jalabert—Greenland whales seen—Chesterfield Inlet—Walruses—Cape Fullerton—Visited by an Esquimaux—Reefs—Cape Kendall seen—Ice packed against the shore—Take shelter in an excellent harbour—River traced—Seals—Gale—Jee driven off—Direction of the tides reversed—Whale Point—Many whales seen—Again stopped by the pack—Wager River estuary—Ice dritt—Eddy currents—No second opening into Wager River seen—Enter Repulse Bay—Interview with Esquimaux—No intelligence of Sir John Franklin......

#### CHAPTER III.

Receive a visit from a female party—Their persons and dress described—
Crossing the Isthmus—Drag one of the boats up a stream—Succession of rapids—North Pole Lake—Find a plant fit for fuel—Christie Lake—Flett Portage—Corrigal Lake—Fish—Deer-scaring stones—White

38

Set

Pre

L

wolf—Stony Portage—View of the sea—Exploring party sent in advance—Their report—Long Portage—Difficult tracking—Miles Lake
—Muddy Lake—Rich pasturage and great variety of flowers on its
banks—Marmot burrows—Salt Lake—Visit Esquimanx tents—Discouraging report of the state of the ice—Esquimanx chart—Reach the sea
—Ross inlet—Point Hargrave—Cape Lady Pelly—Stopped by the ice
—Put ashore—Find a sledge made of ship-timber—Thick fog—Wolves
—Walk along the shore—Remains of musk-cattle and rein-deer—
Naturo of the coast—Danger from the ice—Irregular rise of the tide—
Deer on the ice—Fruitless efforts to proceed northward—Cross over to
Melville Peninsula—Gale—Again stopped by the ice—Dangerous
position of the boat—Return to starting point—Meeting with our
Esquimaux friends at Salt Lake—Deer begun to migrate southward—
Walk across the isthmus to Repulse Bay

CHAPTER IV.

State of things at Repulse Bay-Determine to discontinue the survey till the spring-Reasons-Party sent to bring over the boat-Fix on a site for winter residence-Ptarmigan-Laughing geese-Eider and king ducks-Visits of natives too frequent-Return of the party sent for the boat-Report the bay more closely packed than before-Preparations for wintering-Fort Hope built-Proceed to North Pole and Christie Lakes to look out for fishing stations - Purchase dogs-Wariness of the deer-Flocks of geese pass southward-Blue-winged and snowgeese-Their habits-Snow-storm-Its effects-Return to Fort Hope - Daily routine-Signs of winter-Deer numerous-Quantity of game killed-Provision-store built of snow-Great fall of snow-Effects of the cold—Adventure with a deer—Visited by a party of natives—Their report of the ice westward of Melville Peninsula-An island said to be wooded-Produce of the chace in October-Temperature-Two observatories built of snow-Band of wolves-A party caught in a snowstorm-Esquimaux theory of the heavenly bodies-Temperature of 

#### CHAPTER V.

Winter arrangements completed—Learn to build snow-houses—Christmas-day—North-pole River frozen to the bottom—1st JanuaryAGE

38

e

g

e

19

e

)ť

e

e

οf

ir

96

r-

of

ut-

61

97

Cheerfulness of the men—Furious snow-storm—Observatories blown down—Boat buried under the snow—Ouligbuck caught in the storm—Dog attacked by a wolf—Party of natives take up their residence near Fort Hope—Esquimaux mentioned by Sir John Ross known to them—Boat dug out of the snow—A runaway wife—Deer begin to migrate northward—A wolf-chase—First deer of the season shot—Difficulty of deer-hunting in spring—Dimensions of an Esquimaux canoe—Serious accident to Ouligbuck—A conjuror—Prepurations for the journey northward—Temperature—Aurora Borealis.

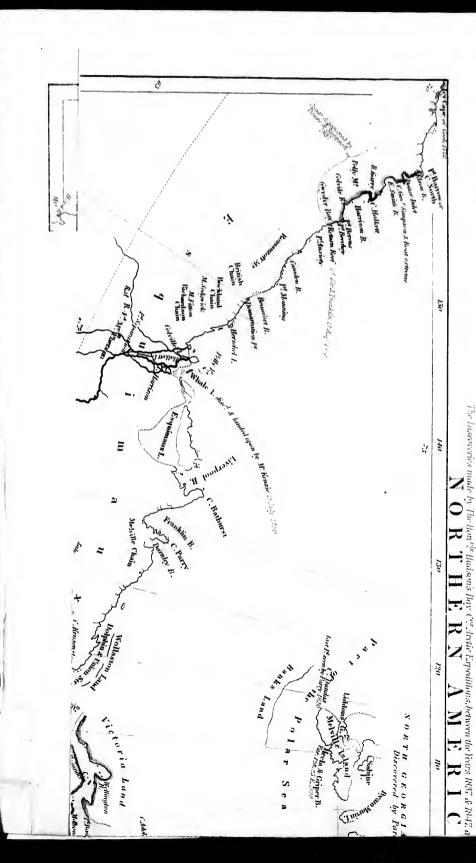
#### CHAPTER VI.

Set out for the north-Equipment of the party-Snow-blindness-Muskox-Mode of killing it-Reach the coast near Point Hargrave-Ice rough along shore-Pass Cape Lady Pelly-Unfavourable weather-Slow progress-Put on short allowance-River Ki-ting-nu-yak-Pemmican placed en cache-Cape Weynton-Colvile Bay-High hill-Dogs giving way - Work increased - Snow-house-building - Point Beaufort-Point Siveright-Keith Bay-Cape Barclay-Another cache -Leave the coast and proceed across the land-River A-ma-took-Dogs knocked up-Lake Ballenden-Harrison islands--Party left to procure provisions-Proceed with two of the men-Cape Berens-Relative effects of an eastern and western aspect-Halkett Inlet-Reach Lord Mayor's Bay-Take formal possession of the country-Commence our return to winter quarters-Friendly interview with the natives-Obtain supplies of provisions from them-View of Pelly Bay -Trace the shore to the eastward-Travel by night-Explore the coast of Simpson's Peninsula-Arrive at Fort Hope-Occurrences during the absence of the exploring party-Character of the Esquimaux Ivitchuk......

#### CHAPTER VII.

Preparations for exploring the coast of Melville Peninsula—Outfit—
Leave Fort Hope—Pass over numerous lakes—Guide at fault—Dease
Peninsula—Arrive at the sea—Fatigue party sent back to Fort Hope
—Barrier of ice—Lefroy Bay—Large island named after the Prince of
Wales—Detained by stormy weather—Short allowance—Cape Lady
Simpson—Selkirk Bay—Snow knee-deep—Capes Finlayson and Sib-

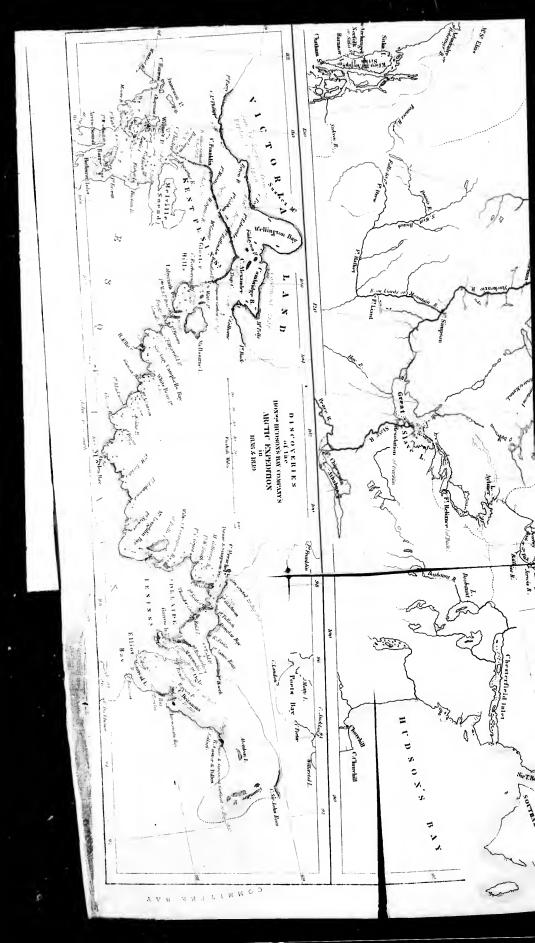
PAGE

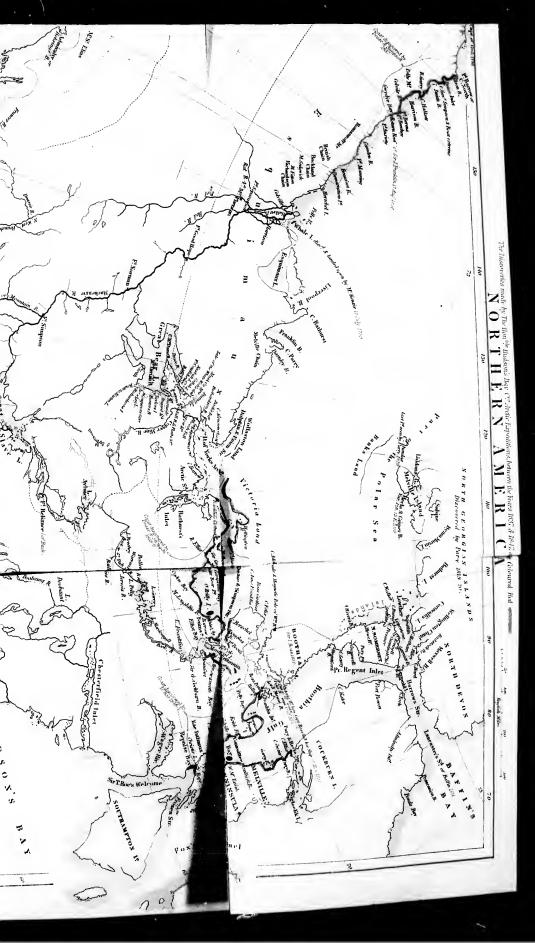



AGE

. 199 . 201 

y t, . 224









# NARRATIVE,

ETC. ETC.

### CHAPTER I.

Object and plan of the Expedition—Equipment at York Factory—Boats—Crews— Articles useful in an Arctic Voyage—Breaking up of the ice in Hayes and Nelson Rivers—Departure from York Factory—Progress retarded by the ice—First night at sea—Reflections—Rupert's Creek—Unbroken fields of ice—Broad River—Description of the coast—Double Cape Churchill—Open sea to the north and north west—Arrive at Churchill—White whales—Mode of catching them—Sir George Simpson's instructions—Stock of provisions.

It is already well known to those who take an interest in Arctic discovery, that the Hudson's Bay Company intended fitting out an expedition in 1840, which was to have proceeded to the northern shores of America by Back's Great Fish River, for the purpose of tracing the coast between the river Castor and Pollux of Dease and Simpson, and the Strait of the Fury and Hecla, as it was then very generally supposed that Boothia was an island.

The party was to have been commanded by that able and enterprising traveller, Mr. Thomas Simpson, whose indefatigable exertions, in conjunction with those of Mr. Dease, had during the three preceding years effected so much; but his untimely and melancholy fate prevented that intention from being carried into effect, and the survey of the Arctic coast was discontinued for a few years.

When it was determined that the survey should be resumed, Sir George Simpson, Governor-in-Chief of the Company's territories, informed me that a boat expedition to the Arctic Sea was again contemplated, at the same time doing me the honour of proposing that I should take command of it,—a charge which I most joyfully accepted.

The plan of the expedition was different from any that had hitherto been adopted, and was entirely of Sir George Simpson's forming. Its leading features were as follows:—A party of thirteen persons, including two Esquimaux interpreters, was to leave Churchill in two boats at the disruption of the ice, and coast along the western shore of Hudson's Bay to the northward as far as Repulse Bay; or, if thought necessary, to the Strait of the Fury and Hecla. From this latter point the shore of the Arctic Sea was to be traced to Dease and Simpson's farthest discoveries eastward; or, if Boothia Felix should be found to form part of the American continent, up to some place surveyed by Captain or Commander (now Sir John and Sir James C.) Ross.

hat

on, ith

ed-

ind

ing

ast

uld hief

t a

011-

r of

any

y of

ires

in-

eave

ice.

Bay

, if

and

the

on's

elix

con-

or

oss.

I started from the Sault de Ste. Marie in the latter part of July, 1845, in a canoe which I took on with me as far as Red River, where this frail vessel was changed for a boat, which is better adapted for traversing large sheets of water. We had rather a stormy passage to Norway House, at which place five men were engaged for the expedition; and having brought two with me from the southern department, I required only three more, who I knew could easily be procured at York Factory.

At first there was some difficulty in getting volunteers, as a report had got abroad (set on foot, I believe, by either M'Kay or Sinclair, guides and steersmen with the expeditions under Sir G. Back and Dease and Simpson), that the whole party, if not starved for want of food, would run the risk of being frozen to death for want of fuel.

After leaving Norway House our progress was slow, the water being very shallow, and our boat rather a heavy drag, for a single crew, over the portages. Two Indians who were engaged, the one to go as far as Oxford House, and the other all the way to York Factory, stipulated that they should do no work on Sunday; to which I readily agreed, thinking that they acted conscientiously; and this I really believe to have been the case with one; but I had some doubts about the sincerity of the other, when I learned that, before leaving us, he had stolen a shirt and blanket from one of the boat's crew.

We arrived at York Factory on the 8th October,

during a strong gale of north-east wind with heavy rain and sleet, which had thoroughly drenched us all; in addition to which the men were so bedaubed with mud whilst dragging the boats along shore, that scarcely a feature of their faces could be distinguished.

On landing I was most kindly welcomed by Chief-Factor Hargrave and the other gentlemen of the Factory.

There was little probability of our being able to get to Churchill by water this autumn, nevertheless the boats that had been built for the expedition were launched and put in order for sea. They were fine looking and strong clinker-built craft, 22 feet long by 7 feet 6 inches broad, each capable of carrying between fifty and sixty pieces of goods of 90 lbs. per piece. They were each rigged with two lug sails, to which a jib was afterwards added; under which, with a strong breeze of wind, they were found to work admirably. They were named the "North Pole" and the "Magnet."

We had a continuance of northerly winds until the ice began to form on the river, when it would have been highly imprudent to attempt going along the coast, and I did not wish to run the risk of having our boats stranded, which would have been a very likely occurrence had we put to sea. There was, therefore, nothing to be done but to haul our boats up again; nor did this cause me much disappointment, as I felt pretty certain that, in the

following spring, we could advance as fast to the northward as the season of the breaking up of the ice did; and this supposition I afterwards found to be correct.

My attention was now turned to the proper equipment of my party, in which I was most ably assisted by Chief-Factor Hargrave and my friend, Mr. W. Mactavish, who was in charge of York during the temporary absence of the former gentleman; so that, with keeping a meteorological journal—in which the temperature of the air, height of the barometer, force and direction of the winds, and state of the weather were registered eight times a day—and taking observations for latitude, longitude, variation of the compass, and dip of the needle, &c., I had occupation enough on my hands.

Among other articles which I thought might be useful, were a small sheet-iron stove for each boat, a set of sheet-iron lamps for burning oil after the Esquimaux fashion, some small kettles (commonly called conjurors) having a small basin and perforated tin stand for burning alcohol, a seine net, and four small windows, each of two double panes of glass. An oiled canvass canoe was made, and we also had one of Halkett's air boats, large enough to carry three persons. This last useful and light little vessel ought to form part of the equipment of every expedition.

On the 30th April, 1846, that harbinger of spring, the Canada goose, was seen; and so early as the 5th May the ice in Hayes' River commenced breaking up; but it was more than a month after this

hiefthe

ole to

eavv

d us

ubed

hore,

dis-

were fine long

s. per sails, hich, nd to

until vould along sk of been There

ıl our h dish the

date before the Nelson or North River opened. At length, on the 12th June, it was reported that a passage was practicable, and everything was got in readiness for making a start on the following day.

The crews of the boats were divided as follows:-

#### NORTH POLE.

John Rae.
John Corrigal, Orkneyman, Steersman.
Richard Turner, half-breed, Middleman.
Edward Hutchison, Orkneyman, ditto.
Hilard Mineau, Canadian, ditto.
Nibitabo, Cree Indian, ditto and hunter.

#### MAGNET.

George Flett, Orkneyman, Steersman.
John Folster, ditto, Middleman.
William Adamson, Zetlander, ditto.
Jacques St. Germain, Canadian, ditto.
Peter Matheson, Highlander, ditto.

All these men had the same wages, namely, £40 per annum, with the promise of a gratuity in the event of good conduct.

The lading of each of the boats, including the men's luggage, amounted to about seventy pieces; and with this cargo they were quite deep enough in the water and very much lumbered — so much so that, to allow room for pulling, a quantity of the cargo had to be displaced.

On the 13th June, after bidding farewell to our kind friends at York, and receiving a salute of seven guns and three hearty cheers, we set sail with a light air of fair wind. We had not proceeded more than a

At hat a s got owing

vs:---

£40 n the

g the eces; gh in ch so

f the

kind guns nt air nan a mile down the river, when the wind chopped round directly in our teeth, and blew a gale. As I could not think of turning back, we were speedily under close-reefed sails, turning to windward; the wind and tide were going in opposite directions, and there was an ugly cross sea running, which caused us to ship much water over both the lee and weather side. After a couple hours of this work we gained sufficient offing to clear the shallows, which lie for some miles out from the point of Marsh, (this being the name of the N.E. extremity of York Island), and stood across towards the north shore of the Nelson River. The men in the Magnet, having erroneously carried on too great a press of canvass, were left a mile or two astern. As we advanced the wind gradually abated, and we soon fell in with quantities of ice driving along with the current, through which we had much difficulty in finding a passage.

We made the land near Sam's Creek; and it being now calm, and flood tide strong against us, we cast anchor close to the shore between 9 and 10 o'clock. The night was beautiful, and, as all my men had gone to sleep, nothing interrupted the stillness around but the occasional blowing of a white whale, the rather musical note of the "caca wee" (long-tailed duck), or the harsh scream of the great northern diver. Yet I could not close my eyes. Nor was this wakefulness caused by the want of comfort in my bed, which I must own was none of the most inviting, as it consisted of a number of hard-packed bags of flour, over which a blanket was spread, so that I

had to accommodate myself in the best way I could to the inequalities of the surface. To a man who had slept soundly in all sorts of places—on the top of a round log, in the middle of a swamp, as well as on the wet shingle beach, such a bed was no hardship; but thoughts now pressed upon me which during the bustle and occupation of preparation had no time to intrude. I could not conceal from myself that many of my brother officers, men of great experience in the Indian country, were of opinion that we ran much risk of starving; little was known of the resources of that part of the country to which we were bound; and all agreed that there was little chance of procuring fuel, unless some oil could be obtained from the natives. Yet the novelty of our route, and of our intended mode of operations, had a strong charm for me, and gave me an excitement which I could not otherwise have felt.

14th.—As there were great quantities of ice along the shore to the northward of us, I let the boats take the ground, so that this morning they were high and dry on the mud, the water being a mile or two outside of us, and we as far from the high-water mark.

As the Goose Hunt House (a small hut where one of the Company's servants and some Indians go every spring and autumn to shoot and salt geese,) was at no great distance, I visited it, but found that the people had taken their departure for the Factory—a certain sign that the geese and ducks had gone farther north. Numbers of the Hudsonian godwit

(limosa Hudsonica) were flying about, apparently intending to breed in the neighbourhood.

The boats floated at a quarter after 10 A.M., and we got under weigh with a fine light breeze from The temperature of the air was 62° and the water 40°. There were many pieces of ice floating about, and a great quantity close-packed about half a mile outside. At mid-day we were in latitude 57° 25′ 93″ N. After running by Massey's patent log for 103 miles north, we were stopped by ice at a few minutes after 1 P.M., when we made fast to a large grounded mass, which protected us from the smaller floating pieces as long as the tide was ebbing; but as soon as the flood made, it required all our exertions to prevent the boats being damaged. We now found the great advantage of some sheet copper that had been nailed on their bows, as it completely protected them from being chafed. next forenoon, finding our situation rather dangerous, as soon as the tide flowed far enough, we pushed inshore, and beached the boats on a fine smooth surface of mud and gravel. With the exception of a heavy shower of rain at 6 A.M., the weather continued fine all day, but the sky was too cloudy to permit any observations to be made.

On the 16th we advanced only  $1\frac{1}{2}$  miles. The temperature of the air  $42^{\circ}$  and the water  $34^{\circ}$ . By an azimuth of the sun the variation of the compass,  $10^{\circ}$  54' east, was obtained.

As it was only at, or near, high-water that we

ho had
op of a
l as on
dship;
during
no time
If that
expeon that
own of
nich we
as little
ould be
of our
ns, had

could

of ice let the ag they being a om the

itement

ere one
ians go
geese,)
ind that
Factory
id gone
godwit

could make any progress, we crept along shore about four miles during the morning's tide, and in the evening we put into Rupert's Creek, which afforded us good shelter, and also fresh water, of which we were getting rather short. A fresh breeze from the east brought in much ice, which completely blockaded our harbour. The morning of the 18th was very fine, but the easterly wind still continued, and such was the effect produced by it that not a spot of open water was to be seen. The latitude 57° 32′ 18″ was observed, and an observation of the sun's azimuth yesterday gave the variation of the compass 9° 56′ E. Some partridges (tetrao saliceti), ducks, and a flat-billed phalarope (P. fulicarius) were shot.

19th.—The ice having become somewhat more open during the night, we left the creek at 4 A.M., and ran 32½ miles before a fine breeze of S.E. wind, through lanes of open water, as nearly as possible in a N.N.E. course. Large unbroken fields, on which numbers of seals were lying, now opposed our further progress. At high-water next morning, we set forward among ice so closely packed, that we were obliged to open a passage by pushing aside the smaller pieces; we thus gained between two and three miles and reached Broad River. We lay here during the remainder of the day, which was too cloudy for a meridian observation; but in the evening an amplitude of the sun gave variation 12° 19′ east. The dip of the needle was 84° 46′ 4″.

The morning's tide of the 21st advanced us nearly three miles. Our new position was found to be in latitude 58° 9′ 51″ N.; the latitude of Broad River must therefore be 58° 7′ N. A strong breeze of S.S.W. wind had driven out some of the ice, so that, with the aid of sails and poles, we gained 12 miles more northing in the evening.

From the 22nd to the 24th we continued to creep along-shore, but our progress was very slow, 19 miles being, at the highest estimate, as much as we gained. We were, however, killing ducks of various kinds, and collecting eggs enough to keep us in food. A deer was also shot by Nibitabo on the 22nd, and on the 24th I procured from a high mound of ice, where it was feeding, what appeared to be a Canada mithatch (sitta Canadensis). The skin was preserved, and is with other specimens in the Honourable Hudson's Bay Company's warehouse in London.

On the 25th we lay all day in a small creek, which afforded us a safe harbour.

The wind, which had yesterday blown a strong gale from the N.E., shifted round to W., which gave us some hopes of an opening to seaward. In the evening much ice drove out with the ebb. The latitude of our position by reduction to the meridian was 58° 31′ N.

26th.—This morning we were fortunate enough, after a great deal of trouble, to get the boats into comparatively open water, and as the wind was

pletely
le 18th
cinued,
t not a
atitude
of the
of the
cliceti),
carius)

shore

and in

which

ter, of

breeze

4 A.M.,
wind,
sible in
which
our fur-

t more

ng, we hat we g aside

wo and ny here ras too

e even-12º 19'

moderate from E.S.E. we threaded our way, through narrow channels and openings, until opposite Cape Churchill. At 3 P.M. we doubled the cape, and to our great joy found an open sea to the north and north west of it.

The whole of the coast between Nelson River and Cape Churchill is low and flat, with not a single rock in situ. There are, however, a number of boulder stones of granite, and debris of limestone, to be seen.

There are numerous lakelets near the shore, the banks of which form the favourite breeding places of the Canada goose, the mallard, pintail, teal, scaup, and long-tailed ducks, great northern diver,\* and the Arctic tern. The phalaropus hyperboreus is also very numerous—so much so that I could have shot twenty in half-an-hour. The female of this phalarope and of the P. fulicarius is considerably larger, and has much finer markings on its plumage, than the male, the colours being much brighter.

As we sailed along shore to the westward, the land gradually became more high and rocky, and there were many ridges of stones lying off several miles from the beach, among which we had some trouble in threading our way, the navigation being rendered still more difficult by a thick fog.

<sup>\*</sup> The male and female of the northern diver (colymbus glacialis) resemble one another so much that it is very difficult to distinguish the one from the other. The immature bird has often been described by ornithologists as the female.

We arrived at the mouth of Churchill River at 3 A.M. on the 27th, but as the tide was ebbing we could not stem the current, so that we did not reach the Company's Fort, situated on the west bank of the river and about five miles up, until half-past six, when I was most kindly welcomed by my friend Mr. Sinclair, chief trader, the gentleman in charge, who had not expected to see us so early.

My letter of instructions had not yet arrived, so that we took advantage of the delay thus occasioned to have the boats unloaded, some slight repairs effected, and the cargoes examined and dried. I determined on leaving here some tobacco, salt, and one or two other articles that were not absolutely essential, supplying their place with pemmican and flour. Some observations for the dip of the needle gave mean dip 84° 47′ 3″. The variation of the compass 12° 29′ east, and the latitude of the Establishment 58° 44′ 12″ were found, and the mean time of 70 vertical vibrations of the needle in the magnetic meridian was 148″.

The people of the fort were busy killing white whales, great numbers of which come up the river with the flood tide. The mode of taking them is very simple. A boat, having a harpooner both at bow and stern, sails out among the shoal, and being painted white, it does not alarm them; they approach quite close, and are thus easily struck. When harpooned they do not run any great dis-

through ite Cape e, and to orth and

iver and a single mber of mestone,

nore, the ag places al, scaup, ver,\* and us is also have shot ais phalaly larger, than the

ward, the ocky, and off several had some ion being

*lymbus gla-*y difficult to
rd has often

tance in one direction, but dart about much in the way that a trout does when hooked.

On the evening of the 4th July the anxiously expected instructions arrived from Red River, viâ York Factory. The following is a copy of them:—

### " Red River Settlement,

" SIR, " 15th June, 1846.

"You are aware that the grand object of the expedition which has been placed under your direction is to complete the geography of the northern shore of America, by surveying the only section of the same that has not yet been traced, namely, the deep bay, as it is supposed to be, stretching from the western extremity of the Straits of the Fury and Hecla to the eastern limit of the discoveries of Messrs. Dease and Simpson.

- "2. For this purpose you will proceed from Churchill with the two boats, and twelve men that have been selected for this arduous and important service, losing not a moment, at least on your outward voyage, in examining such part of the coast as has already been visited and explored. In a word, you will reach, with as little loss of time as possible, the interesting scene of your exclusive labours.
- "3. In prosecuting the survey in question, you will, as a matter of course, endeavour to ascertain as accurately as circumstances may permit, without occasioning any serious delay, the latitudes and longitudes of all the most remarkable points within

the range of your operations, and also the general bearing and extent of all the intermediate portions of coast, embodying the whole at the same time in the form of a chart, or rather of the draft of a chart, from day to day.

But in addition to this, your principal and essential task, you will devote as much of your attention as possible to various subordinate and incidental duties. You will do your utmost, consistently with the success of your main object, to attend to botany and geology; to zoology in all its departments; to the temperature both of the air and of the water; to the conditions of the atmosphere and the state of the ice; to winds and currents; to the soundings as well with respect to bottom as with respect to depth; to the magnetic dip and the variation of the compass; to the aurora borealis and the refraction of light. You will also, to the best of your opportunities, observe the ethnographical peculiarities of the Esquimaux of the country; and in the event of your wintering within the Arctic Circle, you will be careful to notice any characteristic features or influences of the long night of the high latitudes in question. These particulars, and such others as may suggest themselves to you on the spot, you will record fully and precisely in a journal, to be kept, as far as practicable, from day to day, collecting at the same time at j new, curious, or interesting specimens, in illustration of any of the foregoing heads.

inxiously River, viâ them:—

h in the

t, 1846. the expedirection

section of nely, the ning from

northern

the Fury

men that mportant your outcoast as a word, possible, urs.

urs.
tion, you
certain as
without
ides and
ts within

- "5. In order to provide against the probable necessity of requiring two seasons for your operations, you will take with you all the provisions that your boats can carry, with such shooting, hunting, and fishing tackle as may enable you to husband your supplies. I need hardly mention medicines and warm clothing among the necessaries of your voyage, for, in full reliance on your professional zeal and ability, I place the health of your people, under Providence, entirely in your hands.
- "6. In the event of wintering in the country, you will cultivate the most friendly relations with the natives, taking care, however, to guard against surprise. For this purpose you will repeatedly and constantly inculcate on your men, collectively and individually, the absolute necessity of mildness and firmness, of frankness and circumspection.
- "7. If, in the event of your being unable to accomplish the whole of your task in one season, you see ground for doubting whether the resources of the country are competent to maintain the whole of your people, you will in that case send back a part of them to Churchill with one of the boats. For the remaining part of your men you cannot fail to find subsistence, animated as you and they are by a determination to fulfil your mission at the cost of danger, fatigue, and privation. Wherever the natives can live, I can have no fears with respect to you, more particularly as you will have the advantage of the Esquimaux, not merely in your actual

ne probable
your operavisions that
g, hunting,
usband your
licines and
of your
ssional zeal

he country, ations with ard against eatedly and ctively and ildness and

ople, under

unable to one season, e resources the whole od back a the boats. In the the cost of the cost of the advantual our actual

supplies, but also in the means of recruiting and July 1816. renewing them.

- "8. During the winter you will pursue the various objects of the expedition by making excursons, with a due regard, of course, to safety, on the snow or on the ice; and at the close of your second season, after having accomplished the whole of your task, you will return according to your own discretion, either by your original course or by Back's Great Fish River, keeping constantly in view, till you reach Churchill or Great Slave Lake, the general spirit of these your instructions.
- "9. In conclusion, let me assure you that we look confidently to you for the solution of what may be deemed the final problem in the geography of the northern hemisphere. The eyes of all who take an interest in the subject are fixed on the Hudson's Bay Company; from us the world expects the final settlement of the question that has occupied the attention of our country for two hundred years; and your safe and triumphant return, which may God in His mercy grant, will, I trust, speedily compensate the Hudson's Bay Company for its repeated sacrifices and its protracted anxieties.

" I remain,

" Sir, &c.

(Signed)

" G. SIMPSON."

" John Rae, Esq.

" Churchill,

" Hudson's Bay."

The boats were loaded during the night, and at 6 A.M. were sent down to the old stone fort at the mouth of the river, where they were to wait for me a few hours. Besides an abundant supply of ammunition, guns, nets, twines, &c. for our own use, and various articles for presents and to barter with the Esquimaux, we had on board

20 bags pemmican, about 90 lbs. each,

2 ditto grease, ,, 90 lbs. ,,

25 ditto flour, each 1 cwt.

4 gallons of alcohol for fuel;

with a good stock of tea, sugar, and chocolate, but only four gallons of brandy and two gallons of port wine, as I was well aware of the bad effects of spirits in a cold climate. Considering that we were to be absent fifteen or perhaps twenty-seven months, our quantity of provisions (amounting in all to little more than four months' consumption at full allowance) was not very great.

ht, and at 6 at the mouth or me a few ammunition, and various the Esqui-

each,

.

ocolate, but ons of port ts of spirits were to be nonths, our little more allowance)

### CHAPTER II.

Depart from Churchill—A gale—Anchor in Knap's Bay—Land on an island—Esquimaux graves—Visited by Esquimaux—A large river running into Knap's Bay—Nevill's Bay—Corbet's Inlet—Rankin's Inlet—Cape Jalabert—Greenland whales seen—Chesterfield Inlet—Walruses—Cape Fullerton—Visited by an Esquimaux—Reefs—Cape Kendall seen—Ice packed against the shore—Take shelter in an excellent harbour—River traced—Seals—Gale—Ice driven off—Direction of the tides reversed—Whale Point—Many whales seen—Again stopped by the pack—Wager River estuar;—Ice drifts—Eddy currents—No second opening into Wager River seen—Enter Repulse Bay—Interview with Esquimaux—No intelligence of Sir John Franklin.

HAVING taken on board Ouligbuck and one of his sons as Esquimaux interpreters, and bid adieu to Mr. Sinclair, who, during our stay, had omitted nothing that could in any way tend to the comfort of the party, we set sail at 11 o'clock on the 5th July with a light air of N.N.E. wind, and stood to the westward across Button's Bay. The weather was fine, and to enliven the scene numbers of white whales were seen sporting about, and sometimes coming within a few yards of the boats. The men were all in excellent health and spirits, there not

July 1846. being a melancholy look nor a desponding word to be seen or heard among them.

> At 3.30 P.M. we passed Pauk-a-thau-kis-cow River, and the wind having freshened and shifted round to the S.E. we had run upwards of forty miles before The temperature of the air was 49°, 10 o'clock. and of the water 50°, thus showing that there was little or no ice in the neighbourhood.

> The night being fine we continued under sail, the crews being divided into two watches. The land had now become much lower than it was about Churchill, and the coast very flat; so that it was necessary to keep six or eight miles from the land when the tide was out; and even then, although the boats drew only two and a half feet water, there was little enough for them. The bottom was of mud, sand, or shingle, with every here and there a large boulder stone, some of them ten or twelve feet high.

> Early on the morning of the 6th three Esquimaux came off in their kayaks, and although we were going at the rate of four miles an hour they easily overtook us. As they were going towards Churchill, I sent a few lines to Mr. Sinclair by them.

> Our latitude at noon was 60° 17′ 59″ N. mometer in air 49°, in water 45°. The total distance run, measured by Massey's log, was ninety-five miles, which agreed very nearly with our latitude, the difference being easily accounted for by the circumstance that the ebb tide runs much stronger to the

northward than the flood does in an opposite July 1846. direction.

In the afternoon there was a strong breeze, which, although fair, was rather too much onshore and raised a heavy sea. At 5 P.M., having run twentyfive miles since noon, we got into shallow water, and although the heads of the boats were immediately turned to seaward, the ebb tide was too quick for us, and we got aground, being ten miles from the main Five miles N.W. of us there was a small but steep island, on the E. side of which there was still a deep snow drift. By a meridian altitude of the moon our latitude was 60° 47′ 24" N.

The following morning we floated at 2 A.M., and with a strong breeze from S.E. stood on our course. The weather looked threatening, and we had not been long out before the wind increased to a gale, and the sea rose in proportion. The boats fully realised the good opinion we had of them, but being so deeply laden the sea broke frequently over them, and kept us continually baling; at last the Magnet shipped a heavy sea, and the steersman, either from losing his presence of mind or from not knowing how to act, allowed the boat to broach to. Fortunately no other sea struck her whilst thus placed, else both she and the crew must inevitably have been lost. I here saw the benefit of the precaution I had taken to have some Orkneymen with me, for it was evident the others (although as good fellows as could possibly be wished) knew nothing about the management of a boat in such weather.

ig word to

cow River. d round to iles before was 49°. there was

er sail, the The land vas about at it was the land ough the ter, there n was of d there a velve feet

quimaux we were ey easily hurchill,

. Therdistance ve miles. the difcircumr to the

I was loath to lose so fine an opportunity of getting on, but it would have been recklessness to attempt proceeding. We accordingly ran in towards Knap's Bay, which was nearly abreast of us, and were soon anchored in a snug cove under the lee of the largest island in the bay. It was well that we put in here, for the wind in a short time increased to a perfect storm with heavy rain.

On a neighbouring island some miles to the south of us, many Esquimaux tents were seen, but we could not discover if they were inhabited.

Notwithstanding the rain I took my gun and made a tour of the island. It is about two miles long, a quarter of a mile broad, and not exceeding 100 feet in height, being covered with a scanty vegetation, and thickly strewn in many places with fragments of granite.

I met with a great many Esquimaux graves, the bodies being protected from wild animals by an arch of stone built over them. We found a number of spear-heads, knives, &c. placed in some of these heaps of stones; but the Esquimaux do not, I believe, destroy all the property of the deceased, as is common among most tribes of Indians.

Tracks were seen of a large white bear which had evidently been feasting on the eggs of various wild-fowl that breed here; among these I noticed the eider duck (fuligula mollissima), the long-tailed duck (fuligula glacialis), and the black guillimot (uria grylle).

In the evening, when the wind had somewhat

July 1847 .

moderated, we were visited by five Esquimaux from the tents before mentioned; they each received a piece of tobacco, of which they are remark bly font; and one of them promised to carry or forward to Churchill a letter which I addressed to Sir George Simpson. In a net that we had set, a salmon weighing 10 lbs. was caught. A large and deep river empties its waters into this bay; its course is about due east, and it abounds with salmon, seals, and white whales, being consequently a favourite resort of the natives. The rise of the tide was thirteen feet. When about to go to bed I found my blankets quite wet by the seas that washed over me in the morning; this, however, made them keep out the wind better, and did not certainly affect my rest.

The following day was more moderate, but it was 2 P.M. before we could venture out of our harbour. By observation the latitude 61° 9′ 42″ N., and the variation of the compass 7° 48′ east were obtained; the dip of the needle being 86° 18′ 3″ N.

At 4 A.M. on the 9th the wind went round so far to the east that we could not lie our course; it rained heavily, but the wind became more favourable, and we stood over towards the north shore of Nevill's Bay. The temperature of the water at mid-day 37°, air 44°; latitude by observation 61° 55′ 40″ N.

We passed among many small islands, the resort of great numbers of the birds already mentioned, which we used as food (although not very palatable) to save our penmican. I also noticed a few of

I that we increased the south

but we

tunity of

essness to

n towards

f us, and

he lee of

gun and
vo miles
ceeding
cscanty
ces with

ves, the s by an a num-some of o not, I ased, as

ich had is wildced the g-tailed

newhat

July 1846. the foolish guillimot (uria troile), the first we had At half-past five, it being calm, we met with.\* landed on a small island to get some water; we found a few Hutchins geese here, one of them having a brood of young with her. These appear to have taken the place of the Canada goose, as I have not seen any of the latter lately. At 8 o'clock, it still being calm, we pulled up towards the north point of Nevill's Bay, which bore east of us. No ice was to be seen, but there were numerous patches of snow on the main shore N.E. of us, distant 10 or 11 miles.

> I saw a young shore lark and a young snow bunting, both able to fly. There are quantities of red, grey, and blue granite in this island, variegated with quartz.

> The shores had now become steep and rugged the whole coast being lined with bare primitive rocks.

> \* These birds breed in great numbers among the rocks in Orkney, and are much attached to their young. By chasing the latter in a boat they become so fatigued as to be easily caught. When one of them is taken into the boat the parent bird approaches within a few feet, dives under and around the boat in all directions, and whenever it comes up to the surface utters a peculiarly melancholy note, at the same time turning its head in a listening attitude as if expecting to hear an answer from the prisoner. The anxiety of the mother has always the desired effect, and it is pleasing to observe the joy with which she swims away with her recovered young one, nestling it under her wing and never permitting it to stray a foot from her.

After breakfast next morning we pulled round the east end of some rocks near which we had lain at anchor during the flood tide, and kept on our course across Whale Cove. Some small pieces of ice were seen floating about; the thermometer in the shade 55°, water 36°. A fog, which had been thick all the morning, cleared up at half-past ten, and we saw some islands at no great distance right a-head, and a smoke a few miles inland on our beam, probably made by Esquimaux, but we could not see any tents. Our latitude by observation was 62° 11′ 23″ N. Temperature of air 55°, of water 37°.

The weather was very variable, with calms and light breezes alternately. At a little after 7 in the evening we were off the south point of Corbet's Inlet, It rained hard almost all night; we, however, continued our course, and at 7 A.M. got among a number of reefs and islands that lie near the south point of Rankin's Inlet. In attempting to pass between two of these our boat got aground, and as the tide was ebbing she could not be shoved affoat again; but, as the greater part of the cargo was carried on shore before the waterfell very far, no damage was done. An excellent observation of the sun gave latitude 62° 35′ 47" N., variation 6° 6′ W., Marble Island bearing east by compass. The black guillimot was in such numbers here that four or five were killed at one shot. Many eggs were collected, and one nest was found having two eider and three longtailed ducks' eggs in it. The eider had possession,

ater; we m having to have not a, it still the point of ice was tches of at 10 or

t we had

ealm, we

g snow itities of , varie-

rugged<sub>,</sub> rimitive

rocks in
masing the
y caught.
pproaches
lirections,
ly melanning attier. The
t is pleasher recopermitting

July 1846. but whether the birds had a mutual understanding, or whether the stronger had driven out the weaker possessor, it is difficult to say.

> At 4 P.M. we floated and ran across the inlet, the traverse being 15 miles. We landed at its north point, as the wind and tide were both against us. There were numerous signs that this place is often visited by the Esquimaux; the bones of various animals and the remains of some stone "caches" being every where visible. A little before midnight a deer was shot by Corrigal. During a walk I fell in with a large white owl (strix nyctra). As is usually the case it was very shy, and could not be approached within gun-shot.\*

The rise of the tide was 14 feet.

At half-past two A.M. on the 13th we landed at

<sup>\*</sup> An excellent plan of shooting these birds, and one that I have often successfully practised, is to roll up a bit of fur or cloth about the shape and size of a mouse, and drag it after you with a line twenty yards long. The owl will soon perceive the decoy, although half-a-mile distant; and after moving his head backwards and forwards as if to make sure of his object, he takes wing, and making a short sweep in the rear of his intended prey, pounces upon and seizes it in his claws, affording the sportsman a fine opportunity of knocking him down. I have sometimes missed my aim, leaving the owl to fly away with the false mouse (which the sudden jerk had torn from the line) in his claws. The Indians, taking advantage of this bird's propensity to alight on elevated spots, set up pieces of wood in the plains or marshes with a trap fastened to the top. In this way I have known as many as fifty killed in the early part of winter by one Indian. The owl is very

standing, e weaker

inlet, the ts north ainst us. is often various eaches" re midga walk a). As I not be

nded at

nat I have
oth about
ith a line
ecoy, alackwards
ving, and
pounces
n a fine
issed my
hich the
Indians,
elevated
h a trap

is very

Jalabert. The morning was delightful, being quite calm with a sharp frost. While we lay here waiting the change of the tide, Ouligbuck shot a fine large buck. Many seals were sporting about, and a shoal of salmon were seen swimming close to the beach. Having taken on board our venison, we pulled with the tide now in our favour. We saw upwards of a dozen Greenland whales, all apparently busy feeding, some of them very large. At noon we were in latitude 63° 6′ 14" N. The variation of the compass 8° 52' W. In the evening we passed Chesterfield Inlet. Great numbers of rocks lie out fully eight miles from the shore on its north side. The wind continued fair and moderate all night, and at 6 in the morning, when in the large bay S.W. of Cape Fullerton, a single Esquimaux visited us in his kayak. He had been at Churchill last year, but did not intend to go thither this season, although he had a number of wolf, fox, and parchment deer skins at his tent. A present of a knife and a piece of tobacco made him quite happy, and he left us shouting so loudly as to show that his lungs were in good order. The party to which he belongs consists of ten families, their hunting-grounds being situated on the borders of Chesterfield Inlet, where they spear a great number of deer whilst swimming across

daring when hungry. I remember seeing one of these powerful birds fix its claws in a lapdog when a few yards distant from the owner, and only let go his gripe after a gun was fired. The poor little dog died of its wounds in a few days.

in the autumn. At some distance inland, woods are found. A number of walruses were observed lying on a small ridge of rocks. They were grunting and bellowing—making a noise which I fancy would much resemble a concert of old boars and buffaloes. We did not disturb their music. Obtained a meridian observation of the sun, which gave latitude 64° 3′ 42″ N. As the refraction was great and the natural horizon used, this is probably erroneous; if it is not, Cape Fullerton is not properly laid down in the charts, being too far to the south. Temperature of the air 58°, water 41°.

When doubling Cape Fullerton, we were obliged, by the numerous granite reefs, to keep six or seven miles from the mainland. At 7 in the evening we landed to replenish our water casks, and had an unsuccessful chase after two deer. The horizon being clear, I saw Cape Kendall on Southampton Island, bearing S.E. by S. magnetic.

15th. We made but little progress last night, there being no wind. The weather was rather cold, the thermometer standing at 40°, and the water being only 4° above the freezing point indicated the proximity of ice. A short time afterwards a large pack was seen about five miles distant. On approaching nearer, we found that it extended along shore as far as the eye could see. At 2 p.m. we ran inshore, and took shelter under some grey-coloured granite rocks twenty feet high. Deer being noticed at no great distance, two or three

ing a doe. A very large whale was observed.

sportsmen went after them, and succeeded in shoot- July 1846.

Finding our present position far from being a safe one, at high water we pushed along shore among masses of ice during a thick fog, and entered an inlet which opportunely presented itself, and which proved to be an excellent harbour about 200 yards wide, from four to six fathoms deep, and nearly four miles long. The bottom being sand and mud would afford excellent anchorage for much larger craft than ours. As there were many seals swimming about, I was led to infer that salmon or trout were abundant; two nets were put down, but no fish were caught.

During a two days' detention here I traced, for eight miles, the course of a considerable river which empties its waters into the inlet. I found it to be a succession of rapids and deep pools, and running as nearly as possible in a S.S.E. course. mouth upwards of thirty seals were lying basking in the sun; a ball fired among them sent the whole party walloping into the water at a great rate, more frightened, however, than hurt. One of the men had accompanied me, and during our walk we met with a hen partridge (tetrao rupestris) and her brood. I have seen many birds attempt to defend their young, but never witnessed one so devotedly brave as this mother; she ran about us, over and between our feet, striking at our hands when we attempted to take hold of her young, so that she her-

woods
bserved
runting
y would
uffaloes.
a merilatitude
and the
cous; if
lown in
cerature

bliged, r seven ing we had an horizon ampton

night, or cold, or being ed the large on apalong m. we

Deer

three

July 1846. self was easily made prisoner. Although kept in the hand some time, when let loose again she continued her attacks with unabated courage and perseverance, and was soon left mistress of the field, with her family safe around her.

> We were fortunate in finding some willows fully an inch in diameter, which were far superior for fuel to the sea-weed and short heath we had been using for the last two days.

> Hutchins geese breed here in numbers, and as no Canada geese were seen, I presume that they do not usually come so far north along the coast. The shores have a very rugged appearance, there being numerous high ridges of primitive rocks running far out into the sea in an east and west direcrection, the line of stratification dipping to the south at an angle of 75° with the horizon. In many places these rocks were thickly studded with small garnets. The rise and fall of the tide was 13⅓ feet.

> During the whole of the 16th the weather was cloudy, and it rained heavily all night; but on the 17th the wind increased to a gale, the sky cleared up, and a satisfactory observation was obtained by the artificial horizon, which placed us in latitude 64° 6′ 45" N. As we were more than ten miles north of the situation where I had observed the latitude on the 14th, the difference between the latitude obtained then and that of our present situation shews the uncertainty of observations made

with the natural horizon when there is much refraction, or when there is ice in the neighbourhood. The variation of the compass was 20° 10′ W. The gale continued all day, and being from the westward much ice was driven off shore.

18th. Last night the wind moderated a little, but about 2 A.M. it blew more strongly than before. The forenoon was sufficiently fine to permit me to observe the dip of the needle 86° 36′ 5″ N.

In the afternoon, when collecting plants, I discovered some willows of a larger growth than those we had before found, and I carried a load of them to the boat. In the evening there was no ice to be seen either along shore or in the offing, but it still blew too hard for us to get under weigh. The temperature of the air to-day varied from 50° to 55°. Just as I had turned in for the night, it was reported that two white bears were close at hand. I immediately got up, and set off "sans culottes" to have a share of the anticipated sport, when I soon discovered that two harmless deer in their winter coats had been mistaken for bears. It was high water to-day at 11h. 40m. A.M., the rise being 15 feet. By this it will appear that 3 o'clock is the time of high water at full and change of the moon.

At 3 next morning, the wind having moderated, we started, and ran along shore at a fine rate for ten miles; but here the coast turning more to the westward we could not lie our course, and were compelled to put ashore until the flood tide made; for it

fully or fuel using

and as

ept in

e con-

perse-

, with

t they coast. there s rundirecto the l. In l with e was

er was
on the
eared
ed by
titude
miles

miles d the n the situa-made

was found that, contrary to what we had previously experienced, the current ran to the northward during the flow of the tide, and in an opposite direction during the ebb, this being probably caused by the strait north of Southampton Island being blocked up with ice. After an hour's stay we got under weigh again at a few minutes after seven, and turned to windward. Our latitude at noon was 64° 20′ 51" N. It now fell calm; but this had not continued more than half an hour before a light breeze sprung up from the east, and at 1 P.M. we passed Whale Point. A great many whales were seen to-day, and one of them was swimming amongst a large flock of king ducks, apparently amusing itself with the confusion that it caused when rising to breathe. Temperature of the air 50° - water 38°.

20th. It being calm for some time during the night, we came to anchor whilst the tide was against us; but at 6 A.M. we again continued our route. There was much ice lying along the shore of Southampton Island, its proximity being indicated by the temperature of the water (35°) this morning. Some more large whales were noticed. The ice was again too close packed to permit us to advance; we therefore landed, and the latitude 64° 56′ 33″ N., and the variation of the compass 36° 13′ W., were observed. The musquitoes were very numerous and troublesome, but, nevertheless, the sportsmen succeeded in shooting five deer.

On the 21st and 22d we had a continued struggle

ously

uring

ection

y the

ocked

under

and

was

d not

light

м. we

were

ongst

nusing

rising

er 38°.

ig the

gainst

route.

ore of

indi-

°) this

oticed.

mit us

ittude

mpass

s were

heless,

ruggle

amongst heavy and close-packed ice until we reached Wager River Estuary, where we were detained all day by the immense quantities driving in with the flood and out again with the ebb tide, which ran at the rate of 7 or 8 miles an hour, forcing up the floes into large mounds, and grinding them against the rocks, with a noise resembling thunder.

During the ebb tide the eddy currents once or twice brought in the ice with great force, which would have smashed our boats, as they lay in rather an exposed situation along the face of some steep rocks, had it not fortunately taken the ground before it reached us. During our stay, a meridian observation of the sun by artificial horizon gave latitude 65° 15′ 36″ N., variation 48° 13′ W.

23d. There was a thin coat of ice on the water this morning, the temperature of which at midnight was 2° below the freezing point, that of the air 36°. As our position was far from safe, we were kept on the alert all night, and got under weigh at halfpast three, for the purpose of finding some safer harbour. To get to a small bay a mile and a half to the west of us, we had more than once to pull for our lives, as the eddy currents already spoken of caused such sudden and uncertain movements among the ice that there was no telling on what side we were to expect it. With much difficulty we entered our harbour, and pulled half a mile up, so as to be safe from the ice, which we had reason to expect

July 1846, would come in with the flood. The latitude of our new anchorage was 65° 16′ 8" N. This is the most northerly point on the south side of Wager River, which appears to be not very correctly laid down in the charts. The channel is not more than four or five miles broad. In the evening, being wearied with delay, as soon as the flood tide slacked, we pushed out into the stream, and when in mid-channel had the advantage of a fine breeze, which enabled us to stem the current that still ran at the rate The boats had some narrow of five miles an hour. escapes, and the Magnet received a severe squeeze, but fortunately sustained no injury, and we were soon in safety on the north side of the channel.

> 24th. Having pulled along shore all night, we cast anchor at half-past five this morning to take breakfast and give rest to the men. Our course since crossing Wager River had been among a number of small rocky islands, between which we had some difficulty in threading our way, but we did not see any signs of a second opening into Wager Bay, although a sharp look-out was kept. A light air of fair wind springing up, we got under weigh at a few minutes before 8, and stood on to the northward, the ebb tide again running with us. At mid-day the temperature of the air was 45°, water 32°.

> In the afternoon the breeze increased, and at a quarter-past seven we rounded Cape Hope, and ran into Repulse Bay. By an amplitude of the sun whilst setting, the variation of the compass 62° 40'

W. was obtained. As soon as we passed the Cape a great change in the temperature of the air and water was observed, the former being 56°, and the latter 46°.

our our

most

River,

wn in

ur or

earied

d, we

chan-

ı ena-

e rate

arrow

ueeze,

e soon

re cast

break-

cross-

`small

ultyin

gns of

sharp

inging

fore 8,

again

ure of

d at a

nd ran

ie sun 32° 40′ 25th. We continued under sail all night, and at 6 in the morning were within seven miles of the head of the Bay, and cast anchor between a small island and the shore to get some fuel and cook breakfast: Our latitude was 66° 26′ 57″ N. Variation of compass 59° 10′ W.

In the afternoon, the wind being ahead, we plied to windward, and when entering Gibson's Cove, observed with much joy four Esquimaux on the I immediately landed near them, and taking Ouligbuck's son with me as interpreter, joined the party, and calling out Texma (peace), shook hands with them. They were at first in great fear, and appeared half inclined to run away, but on our kind intentions towards them being explained they became quite at ease, chatting and laughing as if we had been old acquaintances. They were good-looking, of low stature, and much more cleanly than those in Hudson's Straits. Their dresses were made of deer skin, of the form so often described, the coat having a long tail somewhat resembling that of an English dress coat. Their legs were encased in waterproof boots made of seal-skin, and they all wore mittens, which they seldom took off their hands. There were two of them middle-aged, Oo-too-

ou-ni-ak (who had a formidable beard and whiskers) and Kir-ik-too-oo; the other two were lads from eighteen to twenty years of age; and we were soon after joined by a fine young fellow with ruddy cheeks and sparkling black eyes, having an expression of exceeding good humour in his laughing countenance: Our new friend wore round his head a narrow leather band of deer-skin ornamented with foxes' teeth, and appeared to be somewhat of a dandy in his own estimation. None of the party had ever visited Churchill, and they had neither heard nor seen anything of Sir John Franklin. From a chart drawn by one of the party, I was led to infer that the sea (Akkoolee), to the west of Melville Peninsula, was not much more than forty miles distant in a N.N.W. direction, and that about thirtyfive miles of this distance was occupied by deep lakes; so that we would have only five miles of land to haul a boat over—a mode of proceeding which, even had the distance been much greater, I had intended adopting, in preference to going round by the Fury and Hecla Straits.

A small river empties its waters into the Bay within a hundred yards of the place where we landed: this stream, up which the boat was to be dragged, issues from one of the lakes through which we had to pass. Leaving all the men but one to unload the boats, I went some miles inland to trace our intended route. After walking about five miles along the

stream already mentioned (the current in which was July 1846. very strong), we arrived at the first lake, a long and narrow body of water, having steep and in some places rocky banks, which we traced for two miles, and returned late in the evening to our companions.

ning read nted of a arty ther klin. ed to

ers) rom

oon ddy

res-

niles irtydeep land hich, had ound

Mel-

withded: gged, e had d the nded g the

## CHAPTER III.

Receive a visit from a female party—Their persons and dress described-Crossing the Isthmus-Drag one of the boats up a stream-Succession of rapids - North Pole Lake-Find a plant fit for fuel-Christie Lake-Flett Portage-Corrigal Lake-Fish-Deer-scaring stones-White wolf-Stony Portage-View of the sea-Exploring parties sent in advance-Their report-Long Portage—Difficult tracking—Miles Lake—Muddy Lake— Rich pasturage and great variety of flowers on its banks—Marmot burrows-Salt Lake-Visit Esquimaux tents-Discouraging report of the state of the ice-Esquimaux chart-Reach the sea—Ross inlet - Point Hargrave - Cape Lady Pelly-Stopped by the ice-Put ashore-Find a sledge made of ship-timber-Thick fog-Wolves-Walk along the shore-Remains of muskcattle and reindeer-Nature of the coast-Danger from the ice -Irregular rise of the tide-Deer on the ice-Fruitless efforts to proceed northward—Cross over to Melville Peninsula—Gale -Again stopped by the ice-Dangerous position of the boat-Return to starting point-Meeting with our Esquimaux friends at Salt Lake—Deer begun to migrate southward—Walk across the isthmus to Repulse Bay.

THE morning of the 26th was fine, with a fresh breeze from W.N.W. A visit which I had intended paying to the ladies was anticipated by their coming over to our side of the river, bag and baggage.

They were accompanied by a very old man named Shad-kow-doo-yak, who was extremely infirm, being obliged to move about in an almost horizontal posture, supported by a stick. There were six women, (three old, the other three young,) the whole of them married. One of the latter appeared quite like a girl of ten years, and was rather good-looking, having more regular features, and being cleaner and more neat in her dress than the others. They were all tatooed on the face, the form on each being nearly the same, viz. a number of curved lines drawn from between the eyebrows up over the forehead, two lines across the cheek from near the nose towards the ear, and a number of diverging curved lines from the lower lip towards the chin and lower jaw. Their hands and arms were much tatooed from the tip of the finger to the shoulder. Their hair was collected in two large bunches, one on each side of the head; and a piece of stick about ten inches long and half-an-inch thick being placed among it, a strip of different coloured deer-skin is wound round it in a spiral form, producing far from an unpleasing effect. They all had ivory combs of their own manufacture, and deer-skin clothes with the hair inwards; the only difference between their dresses and those of the men being that the coats of the former had much larger hoods, (which are used for carrying children,) in having a flap before as well as behind, and also in the greater capacity of their boots, which come

lress ip a olant

ke— View rt ke—

rmot ging the oped er—

uske ice forts Gale

ends eross

esh led

ge.

high above the knee, and are kept up by being fastened to the girdle. Some needles, beads, and other trifles were given them, at which they manifested their joy with loud shouts and yells, differing from the men in this respect, who received what was given them in silence, although they were evidently much pleased.

tŀ

a

t

a

1

tl

W

h

p

h

n

h

c

S

In the forenoon we were joined by two fine-looking young fellows who had just returned from hunting deer, in which they had been successful, having driven a large buck off one of the islands into the water and speared it there.

One of the women had been on board the Fury and Hecla, both at Igloolik and Winter Island, and still wore round her wrist some beads which she had obtained from these vessels. This party consisted of twenty-six individuals, there being four families.

All the cargo being placed in security and the Magnet well moored in our little land-locked harbour, the party, assisted by four Esquimaux, commenced dragging the North Pole up the stream.

The latitude of our landing place was found to be 66° 32′ 1″ N., being about seven miles further south than it has been laid down on the charts. The variation of the compass by an azimuth was 58° 37′ 30″ W. This I afterwards found to be erroneous, probably arising from local attraction. The rate of the chronometer had become so irre-

gular that it could not be depended upon for finding the longitude, and during the winter it stopped altogether.

asier

 $\operatorname{ed}$ 

 $_{
m lm}$ 

as

lly

k-

bm

ul,

ds

ıry

nd he

n-

ur

he

ar-

m-

to

er

ts.

as

be

n.

e-

When about to put on a pair of Esquimaux boots. one of our female visitors, noticing that the leather of the foot was rather hard, took them out of my hands and began chewing them with her strong teeth. This is the mode in which they prepare and soften the seal skin for their boots, and they are seldom without a piece of leather to gnaw when the have no better occupation for their teeth. At halfpast nine P.M. the men returned from the boat, having been absent since half-past seven in the morning. They had with much labour dragged her three miles through a succession of rapids, the channel being so obstructed with large boulder stones and rocks, that the most of the party were obliged to be almost continually up to the waist in ice-cold water. The boat had received some severe blows and rubs, but no material damage. worst part of the river had been passed, and it was only a mile and a-half farther to the lake (named by the Esquimaux Chi-gi-uwik) from which it takes its rise. The Esquimaux who had assisted us were paid with a large knife each.

Two nets that had been set produced four salmon, but the best season for catching these fish was over, as they had now returned to deep water. The evening was cloudy with a strong and chilly breeze from N.N.W. Temperature of the air at 10 P.M. 35°.

27th. As soon as the men had finished breakfast they carried each a load over the rocks to where the boat lay.

tl

f

I this morning tried some of our male friends with a little tea and biscuit, which they did not relish nearly so well as the ladies had done the previous evening. Indeed, one of the latter, whom I have already mentioned, knew what biscuit was the moment she saw it, and said she had eaten some when on board Captain Parry's ships. I remained at our landing-place until the afternoon to obtain some observations. That for latitude gave a result different only 4" from that of yesterday. Having engaged three Esquimaux to carry up some things that were still to be taken, at one o'clock I followed my men and came up with them some distance up the lake. As we could not prevail on any of sign Esquimaux to accompany us as guides, they lef us here, and I sent back John Folster and Ouligbuck to take care of the property left behind.

Our course was nearly N.N.W., but a gale of head wind impeded our progress greatly. The temperature of the air was 52°; water of lake 40°. A few hours' poling, pulling, and tracking brought us to the end of the lake, which is about six miles long, from two hundred yards to half a mile broad, and in some places thirty fathoms deep. The lake, as well as the stream up which we had come, was named after our boat. We now turned to the westward and entered a narrow passage one-and-a-half

miles long, which connects the lake we had passed through with the next one; the current was strong, but between poling and tracking we soon got into still water. Our course now turned again to the N.N.W., and after proceeding a mile in this direction, we put on shore for the night in a small bay, where we found a good supply of a plant (andromeda tetragona), which answers very well for fuel.

28th. We did not get under weigh this morning until 6 A.M. as the men had a hard day's work yesterday, and did not get to rest until a late hour. The lake continues to trend in the same direction as before, but the banks are neither so high nor so rocky, being covered with short grass in many places instead of moss. The wind still kept ahead, so that it was past ten in the morning before we arrived at a portage, and while two of the men were preparing breakfast, the others were employed carrying over some of the baggage. This portage, which I named after Flett, one of the steersmen, was half a mile long; and being in some places soft and in others stony, it was half-past four before we were afloat in the lake on the other side of it. It being calm, great numbers of fish were seen in this small body of water, which was narrow and only two-and-a-half miles long, with a deep bay on each side, which gave it the form of a T. It received the name of Corrigal, after one of my men. We lost our way here for a short time, having entered a wrong arm of

ast ere

nds not oren I the

me l at me lifing

ngs ved up

1.5

of The

ght iles ad, ke, vas

alf

n

 $\mathbf{a}$ 

si

aı

fa

tl

tl

W

tl

n

tı

0

la

C

b

tl

e

July 1846. the lake. At 8 P.M. we arrived at another portage, which being a short one was soon got over. We pulled in a N.W. direction across this lake for about three miles to a shallow streamlet that flows from it: here we were to make our third and I hoped our last portage. We left this for our next morning's work, as it was now half-past 10 P.M. There was a great number of stones set up here for the purpose of frightening the deer into the water. A large white wolf was seen.

> The morning of the 29th was raw and cold, with a gale of wind from N.W. by N. We got over the portage (which, although short, was covered with rough granite stones that stuck to our boat's ironshod keel like glue) at 20 minutes after 6, and embarked on what I then supposed was another lake, but which afterwards turned out to be a portion of the second lake we had entered, and the largest body of fresh water we had yet seen. I named it after my much-respected and kind friend, Alexander Christie, Esq., Governor of Red River Colony, whose name has been so often favourably mentioned by Arctic travellers.

> After pulling W.N.W. for eight miles, we were again in doubt about the route, and whilst on my way to some high ground in order to ascertain it, I shot a fine buck with an inch and a half of fat on his haunches.

> We advanced two miles to the head of a small inlet, whence I set out with one of the men to a

t-

er.

or

٧S

I

хt

м.

re

he

th

he

th

n-

 $^{\mathrm{1d}}$ 

er

r-

he Ι

d,

er

ly

re

ıy

n

ıll

a

neighbouring rising ground to endeavour to obtain July 1846. a view of our future route, and, if possible, to get a sight of the sea. After a fatiguing walk over hill and dale, our eyes were gladdened with a sight of what we so anxiously looked for, but the view was far from flattering to our hopes. The sea, or rather the ice on its surface, was seen apparently not more than twelve miles distant, bearing north; but there was not a pool of open water visible. It was evident that our detention in the lakes had as yet lost us Returning at 8 P.M., I sent four men in two parties to endeavour to discover the best route, one party being ordered to trace a considerable lake in a N.N.W. direction, and, if possible, discover its outlet.

30th. - The men sent off last night returned between 1 and 2 this morning: those who went to the N.W. reported that there was a small stream flowing towards the Arctic Sea from the farthest extremity of the lake they had traced.

As this account agreed with what we had heard from the Esquimaux, there was no doubt that we were now in the right track. We had to cross two portages, each a quarter of a mile, and traverse a lakelet one mile in extent, before we reached the body of water which the men had traced to its outlet. It was half-past 2 before we accomplished this work, there being many obstructions in the form of large granite stones, among and over which we had to drag the boat.

ex

w

no

la

ne

it

w

ez

n

w

a

it

it

a

W

h

h

July 1846.

The lake in which we now found ourselves is upwards of 27 fathoms deep, about  $6\frac{1}{2}$  miles long, and not more than half a mile broad; it lies nearly N. by W., and is bounded by banks much more steep and rugged than any we had yet passed, being in some places two or three hundred feet high. It is situated in latitude  $66^{\circ}$  55' N., and longitude  $87^{\circ}$  35' W. We found that the longest and most difficult portage was now before us. By the time we had the baggage carried half way over it was getting late, and we did not take dinner until 9 P.M.

The following morning was cloudy, with a cold north breeze, which was not at all unfavourable for the work we had to do. We went to work at an early hour, but our advance was very slow, as the portage fully realised the bad opinion that we had formed of it. Hitherto, by laying the anchor out some distance ahead, and having a block attached to the bow of the boat by a strop, or what sailors call a swifter, passing round her, we could form a purchase sufficiently strong to move her with facility, but here our utmost exertions were required, and the tracking line was frequently broken. of iron an eighth of an inch thick, which lined the keel from stem to stern, was actually drawn out and doubled up, so that it was necessary to remove the whole. At half-past 10, when half-way across, we breakfasted, after which we met with a bank of snow, over which we went at a great rate. The

is

g, ·ly

re

d,

et  $\mathbf{nd}$ 

est Вy

er til

 $\operatorname{ld}$ 

or

an

he

ad

ut

ed

ľS

 $\mathbf{a}$ 

y,

ıd

ce

ıe

d

ıe

<sub>'</sub>e

эf

latitude, 66° 59′ 37″ N., was observed. Near the Aug. 1846. extremity of the portage there were some ponds of water deep enough to float the boat, that helped us not a little. The descent of a steep bank fully a hundred feet high brought us into another fine lake eight miles long and one mile broad, lying nearly north and south, with steep rocky shores on its west side: the place where we came upon its waters was about three miles from its southern extremity. This lake was named "Miles," after a friend. As it was quite calm, we pulled up due north and entered a narrow inlet, out of which there was no passage. We had passed at a mile and a half from this a stream flowing from the lake, but it looked so insignificant that I could not suppose it to be the same that the Esquimaux had reported as having sufficient water for floating the boat. was now too late, however, to look for any other exit, and we all betook ourselves to rest after a hearty supper, for which the fatigues of the day gave us an excellent appetite. Some of the men had large pieces of the skin stripped from their backs whilst lifting the boat over the various obstructions on the portage.

1st August.—Finding that there was no likelihood of there being any other outlet to the lake than the one we had seen, we took out the cargo, and hauling our boat over a shallow part, we reloaded and soon entered a narrow lake, the waters of which were very muddy. At half an hour before

q

w

w sl

· le

se al

CI.

ef

pr

fri

ice

ag

wa

an

we

the

co

go

 $\operatorname{Fr}$ 

(at

int

no

the In

fri

mi

Aug. 1846.

noon we landed to have breakfast, and the latitude 67° 4′ 22″ N., variation of the compass 66° 38′ W., were observed. The shores of this lake, being covered with a rich pasturage and a great variety of flowers, afforded a pleasing contrast to the country we had hitherto travelled through. There were great numbers of marmots here, with a well-beaten path leading from one burrow to another. After dragging the boat over many shallows, we arrived a little after 5 p.m. at high-water mark, in latitude 67° 13′ N., longitude 87° 30′ W. The tide being out, and there not being sufficient water to float the boat, I decided on remaining here until the flood made.

The recent foot-tracks of two Esquimaux were seen on the sand.

A short distance below where we stopped, the stream we had descended empties its waters into a small river which flows from the westward.

2nd. — As the tide did not rise so high by two feet during the night as it had done the previous day, the boat did not float; we were, consequently, obliged to carry our baggage a mile further down the stream, and afterwards, with much trouble, haul our boat over numerous shoals. We were now afloat in a salt-water lake, and on passing a small point two Esquimaux tents came in view. Not having got breakfast, I landed with the interpreter, and, whilst the men were cooking, went to ascertain if there were any inhabitants. All was

de

V.,

ng

a-

he

re

11-

er.

we

in

de

to

he

ere

he

 $\mathbf{a}$ 

by

·e-

n-

ile

ch Ve

ng

w.

r-

to

as

Aug. 1846.

quiet inside, but after calling once or twice outside the door of one of the tents, an old woman made her appearance, apparently just out of bed, as she was very coolly drawing on her capacious boots, whilst she surveyed her visitors without showing the slightest symptoms of alarm, although I afterwards · learned that I was the first European she had ever An old man soon after popped out his head alongside that of his better half, who appeared to be endowed with a flow of language which set all his efforts to say anything at defiance. A few trifling presents put us all, in a few minutes, on a most friendly footing. Their report of the state of the ice in the large bay before us was far from encouraging; they said that there was seldom sufficient water for the passage of one of their small canoes, and present appearances led me to suppose that they were correct. The name of the man was I-il-lak, of the woman Rei-lu-ak. The remainder of the party, consisting of their two sons and their wives, had gone a day's journey inland to hunt the musk-ox. From a chart drawn by the woman, who, as is usual, (at least among the Esquimaux) was much the more intelligent of the two, I was led to infer that there was no opening leading into the large bay but through the Strait of the Fury and Hecla, and Prince Regent's Inlet.

As soon as breakfast was over, in which our new friends joined us, we crossed the lake, which is 6 miles long by  $1\frac{1}{2}$  broad, and put on shore three of the

men (W. Adamson, H. Mineau, and Nibitabo) who had assisted us across, and were now to walk back to Repulse Bay, a distance of forty-three miles. By them I sent orders to John Folster (the man left in charge) to make every possible preparation for wintering, and to keep up a friendly intercourse with the natives. My crew now consisted of George Flett, John Corrigal, Richard Turner, Edward Hutchison, Peter Mathieson, Jacques St. Germain, and William Ouligbuck. We now passed for two miles through a narrow channel—not more than 40 yards wide—among pieces of ice which were carried along with great rapidity by the ebb tide that had just commenced; this led us into the deep inlet which we had seen on the 29th ult. This inlet I named after Donald Ross, Esq., Chief-Factor. We found but little open water; by keeping near the rocks, however, we made some progress northward by using our ice-poles, and after advancing a mile or two I went upon a piece of ice and obtained the latitude 67° 15' N. by a meridian observation of the sun in quicksilver. About eight miles to the north of this we passed a rocky point, which was named after Chief-Factor Hargrave, the gentleman in charge of York Factory when the expedition was fitted out, and who afforded every possible assistance towards its proper equipment. This point is formed of granite and gneiss, and has a very rugged appearance, there being neither moss nor grass on the rocks to soften their asperities.

0

k

in

n-

th

ge

 $^{\rm rd}$ 

n,

VΟ

40

 $\operatorname{ed}$ 

at

let

let

or.

ar

th-

ŗ a

 $\mathbf{ed}$ 

on

he

as

an

vas

st-

is

ed

on

Aug. 1846.

At 7 A.M. on the 3rd, when a few miles past Point Hargrave, being completely stopped by ice, we put ashore and found a large wooden sledge, which we cut up for fuel. The wood was evidently the planks of some vessel (probably of the Fury or Sir John Ross's steamer the Victory) as there were holes in it bored with an auger. After working our way a mile or two further, we arrived at a high rocky cape having three elevations upon it lying east and west from each other. This headland, which was honoured with the name of the lady of Sir John H. Pelly, Bart., Governor of the Hudson's Bay Company, is situated in latitude 67° 28′ N.; longitude by account 87° 40′ W.; variation of the compass 82° 36′ W.

It was low water to-day at 11 A.M., the fall of the tide being  $8\frac{1}{2}$  feet, and the depth of water within a hundred yards of the beach from 3 to 5 fathoms, on a bottom of mud or sand.

Shortly after noon a fog came on so thick that we could only see a few yards round us; we, however, pushed our way for  $2\frac{1}{2}$  miles beyond Cape Lady Pelly, along a flat coast lined with mud banks from eight to ten feet high, frozen solid within a foot of the surface. At 4 p.m. the ice was too closely packed to allow us to proceed; we therefore turned towards the shore, and after some trouble effected a landing. The fog still continued so thick, that, after wandering about for a few miles, I had much difficulty in finding the boat again, hid

as it was by the surrounding masses of ice. We were much at a loss for drinkable water, there not being a drop in the neighbourhood but what resembled chocolate in appearance.

a

n

h

ľ

b

ti

u

In the forenoon some wolves, part of a band that had serenaded us last night with their dismal howlings, were seen prowling about; and a white-winged silvery gull (*L. leucopterus*), a diminutive sandpiper (tringa minuta), and a marmot were shot.

4th.—There was a drizzling rain with thick fog all night, but not a breath of wind. the tide flowed the ice moved slowly and silently round us, so that in the morning we had not more than a yard or two of open water near us, being blocked in on all sides by pieces from 15 to 20 feet thick. The rise of the tide was not less than nine In the forenoon I walked upwards of five miles along the shore to the north-westward, passing a few low sandy points about a mile and a half from each other, which formed a succession of small bays, into each of which a ravine with high and steep mud banks opened, down which a streamlet of pea-soup-coloured water flowed. We fell in with the heads and horns of several musk cattle and reindeer, and saw recent footmarks of some of the latter. but they had probably been driven some distance away by the wolves we saw yesterday. Marmots were numerous in every direction, chattering to each other, and rising on their hind legs to obtain a better view of the strangers. Many golden plovers

and different kinds of sandpipers were flying about, and a jager (*L. parasiticus*) was shot: some plants were also collected. The travelling along this coast was extremely fatiguing, being very often nearly knee-deep in a very adhesive mud.

bt

nt

7-

er

k

y

re

g

et

ıe

re

s-

lf

.11

d

of

h

1-

r,

e

ts

a

The thermometer rose as high as 70° in the forenoon; in the afternoon it fell to 48°; and in the evening the weather was cold and unpleasant, with heavy rain.

5th.—During the greater part of last night the rain continued, but it was perfectly calm, although by the lead of the clouds we were in hopes of a breeze of wind off shore. Our boat being in danger of injury from some heavy masses of ice that were turning over near us, we moved a dozen yards nearer Our new situation, however, was little better than the one we had left, for as soon as the tide began to ebb large pieces of our "enemy" broke away and fell with a loud crash close alongside of It was high-water this morning at 3 o'clock, the rise of the tide being 11 feet 6 inches, whilst that of yesterday evening was only 5½ feet, an irregularity resembling that which was observed by Captain Sir J. Ross on the shores of Boothia. The temperature of the air in the morning was 46°, but rose to 65° during the day, which was very hazy, with occasional showers and a fresh breeze off shore; but this had not the slightest effect upon the ice, and led me to believe that the Esquimaux report as to the navigation being always obstructed here is correct.

Seeing that there was no probability of our getting

along shore towards Dease and Simpson's farthest,
I determined to retrace our route, and if possible
cross over to Melville Peninsula for the purpose
of surveying its western shore, towards the Strait
of the Fury and Hecla.

In the evening, when the tide, which on the present occasion rose only  $4\frac{1}{2}$  feet, was in, we endeavoured to extricate ourselves; and after some hours of hard labour in chopping off some points of ice, and pushing aside such pieces as were not aground, we got a few hundred yards from the beach, and into water a little more open.

About half-past ten a young buck was observed on a piece of ice half-a-mile to seaward, having been forced to take the water to avoid some wolves, one or two of which were seen skulking along shore watching for the return of the animal. The state of our larder did not permit us to be merciful, so the poor deer had little chance of escape from his biped and quadruped enemies when acting in concert. After a long chase he was shot whilst swimming from one Having pulled and poled along floe to another. shore all night, we landed for breakfast at 8 h. 30 m. A.M., on the 6th, about three miles to the south of Point Hargrave. The continued rain and fog had so completely saturated everything with damp that we had not a dry stitch of clothes to put on, and our bedding and fuel were in the same state; fortunately the weather was mild, so that we did not feel much inconvenience from this.

Finding that the ice was clearing away a little-

the effect of a south-east wind,—we directed our course towards the nearest point of Melville Peninsula, which bore east (true) of us, distant ten miles, and after threading our way among much heavy and close-packed floes, which obliged us to make frequent and long detours, after five hours' hard work we reached the land during a thunder-storm accompanied by torrents of rain.

Our landing place was a long rocky point having a deep ice-filled inlet on its south side. To this point I gave the name of Cape Thomas Simpson, after the late enterprising traveller of that name.

l,

d

d

 $\mathbf{n}$ 

r

r

l-

 $\mathbf{a}$ 

e

n.

οť

 $\mathbf{d}$ 

at

 $\mathbf{d}$ 

1-

el

As we could not proceed on account of the thick fog and the state of the ice, we secured the boat to the rocks, and the men although drenched to the skin went immediately to sleep, eighteen hours of hard work at the oars and ice-poles having thoroughly tired them all.

During the night of the 6th the weather was thick with occasional rain, but about 6 in the morning of the 7th a fresh breeze from the south-east dispersed the fog. As soon as it was cleared up we renewed our voyage, but our progress was very slow, having our old opponent to contend with; in four hours we gained as many miles and were again stopped. Seeing some deer near the beach, we landed, and whilst two of us had a fruitless chase after them the remainder of the party were busy cooking and drying our clothes, blankets, &c. The temperature of the air was 52°, that of the water 35°.

in

ha

0

w

w

W

u

sa

01

fre

pl

g

m

of

p

of

p

p

in

Ca

W

L

e

p

a

f

u

b

Aug. 1846.

The breeze gradually increased as the day advanced, and went round to the east, which drove the ice a short distance from the shore. We embarked again between 9 and 10 A.M., and ran to the eastward for a league or more, when the breeze having changed into a heavy gale, our boat ran great risk of being injured by the ice, of which we found it impossible to keep altogether clear. We therefore pulled up to a number of grounded pieces (a line of which completely barred us from the shore), and made fast to the largest of them. this far we were in much danger from the falling, or breaking off, of overlanging masses (some of them 20 feet in height), which were crashing all around us, and under which we had frequently to pass. At 5 A.M. our floe got affoat, and began driving to leeward at a great rate. We just got the boat clear in time to prevent its being crushed against a berg that still remained fast. Some of the smaller pieces lying between us and the land having now floated, we managed to clear a passage for ourselves; yet although we had only a quarter of a mile to go, so strong was the gale that it required the utmost exertions of six men at the oars to reach the shore, when, having secured the boat and raised an oilcloth to keep off the rain, which had again commenced, we had our supper of pemmican and water, and retired to bed for the night.

8th.—On getting up this morning I found that it had become quite calm, and that the ice was com-

re

h-

o

te at

e-

a

þr

m d

lt to

ır

l,

et

0

1,

0

d

ιt

Aug. 1846.

ing in so thick and fast with the flood tide, that we had to move from our position as fast as possible. On pushing out to sea it soon became apparent that we could not proceed on our course, and that there was but little open water in the direction from whence we had come, and even that was fast filling up. As we could neither advance nor remain in safety where we were, there was only one course open to us, and that was to return towards the place from which we had started.

It was now evident that this large bay was completely full of ice; for had this not been the case, the gale of yesterday must have cleared the coast for many miles. It was with a sad heart that I turned the head of our boat towards our starting point, where I purposed to await some favourable change in the state of the ice, and at the same time learn how the people left at Repulse Bay were getting on with preparations for wintering, which now appeared inevitable. The weather continued so much overcast that no observations could be obtained. afternoon a light breeze sprang up from W.N.W., which enabled us to reach in a short time Ross Inlet, where we had some trouble in finding the entrance of the river on account of the altered appearance of the rocks, it being now nearly low water and the shore clear of ice, compared with what it formerly was. We had much difficulty in towing up to the Salt Lake before mentioned, as the narrow but deep channel which led to it was, at this state of

Aug. 1846. the tide, one continued rapid, and so strong was the force of the stream that our tracking line broke. We were soon snug in the Salt Lake, but had not been more than half an hour under shelter before almost every spot of open water outside was filled with ice, so rapidly had it followed in our wake:

Tl

Re

th

be

of

of

pa

cr

wa

di

av

fa

SV

 $\mathbf{cl}$ 

ro

tra

fii

m

pq

he

pa

n

b

aı

When we arrived opposite the tents of our Esquimaux friends, they came running down to the beach led on by the old lady whose fluency of speech I have already remarked, and who appeared determined to sustain her character on this occasion by making more noise than all the others put together, and expressing her joy at our return by loud shouts. The old people had during our absence been joined by the musk-ox hunters, two fine young active-looking fellows (named Ark-shuk and I-vit-chuck) and their These women were the cleanest and bestlooking I had yet seen. They were tatooed much in the same way as those at Repulse Bay. hunters said they had been unsuccessful, but as each of the women had the tail, or a portion of the shaggy hair of the neck, of a musk-ox in her hand as a musquito flapper, their veracity was rather doubted. There was only one child with them, a sickly-looking boy of six or seven years, stepson to a man named Shi-shak, who arrived about an hour after us in his kayak from an unprofitable walrus hunt.

I learnt from our Esquimaux acquaintances that the deer had commenced migrating southward. the ke.

not

ore

led

ui-

 $\operatorname{ch}$ 

h I

er-

by

er,

ıts.

hed

ing

eir

st-

ıch

'he

 $\mathbf{as}$ 

the

nd

ıer

a

to

ur

us

ıat

rd.

This being the case, I prepared to walk across to Aug. 1846. Repulse Bay to see what progress the party left there had made in their work. The weather had been so cloudy for the last week that no observations of any value could be obtained.

Leaving three men and Ouligbuck's son in charge of the boat, I started at 6.30 A.M. on the 9th, in company with Corrigal, N. Germain, and Matheson, to cross the isthmus, taking a S.S.E. direction; but it was impossible to keep this course for any great distance, as we were forced to make long circuits to avoid precipices and arms of lakes. After a most fatiguing day's march over hill and dale, through swamp and stream, we halted at half-past 6 P.M. close to the second portage crossed on our outward route. To gain a distance of twenty miles we had travelled not less than thirty. Our supper was soon finished, as it was neither luxurious nor required much cooking, consisting of our staple commodities pemmican "cold with water."

10th.—The morning was raw and cold with some hoar frost, and there not being a blanket among the party and only two coats, our sleep was neither long, sound, nor refreshing. In fact I had carried no coat with me except a thin Macintosh, which, being damp from the rain of yesterday, had become an excellent conductor of caloric, and added to the chilly feeling instead of keeping it off.

There is one advantage in an uncomfortable bed; it induces early rising, and it proved so in the pre-

Aug. 3846. sent instance, for we had finished breakfast and resumed our journey by half-past 2 A.M. The travelling was as difficult as that of yesterday, but we had the advantage of a cool morning and got on more easily. At 7 o'clock we arrived at the narrows which separate Christie and North Pole Lakes, where we found the greater number of the Esquimaux we had seen, encamped, waiting for deer Some of them immediately got into crossing over. their kayaks and paddled across to our side of the lake, but with so much caution that it was evident we had not yet wholly gained their confidence.

> At 2 P.M. we arrived at Repulse Bay with most enviable appetites, but rather foot-sore, our shoes and socks having been entirely worn through long before we reached our destination.

 $\mathbf{O}$ 

all wa

tal di

## CHAPTER IV.

and
The
but
on
ows

luileer

nto

the

ent

ost

oes

ng

State of things at Repulse Bay-Determine to discontinue the survey till the spring-Reasons-Party sent to bring over the boat-Fix on a site for winter residence-Ptarmigan-Laughing geese-Eider and king ducks-Visits of natives too frequent -Return of the party sent for the boat-Report the bay more closely packed than before- Preparations for wintering-Fort Hope built—Proceed to North Pole and Christie Lakes to look out for fishing stations—Purchase dogs—Wariness of the deer -Flocks of geese pass southward-Blue-winged and snowgeese-Their habits-Snow-storm-Its effects - Return to Fort Hope—Daily routine—Signs of winter—Deer numerous— Quantity of game killed-Provision-store built of snow-Great fall of snow-Effects of the cold-Adventure with a deer-Visited by a party of natives—Their report of the ice westward of Melville Peninsula—An island said to be wooded—Produce of the chace in October — Temperature — Two observatories built of snow-Band of wolves-A party caught in a snowstorm—Esquimaux theory of the heavenly bodies—Temperature of November - Diminished supply of provisions.

On our arrival at Repulse Bay we found the men all well, but getting no more fish and venison than was barely sufficient to support them. Having taken but a scanty breakfast, I fully enjoyed my dinner here, but I reversed the usual order of Aug. 1846.

eating the same, taking my venison steak first (it being soonest cooked), and salmon as second course.

to

ex

to

fei

go

so

w

ha

fre

sa

ar

th

Se

of

in

"

ri

Se

m

P

Se

tl

tl

c

a

This was to me the most anxious period during the expedition; nor will this appear strange when I mention that it was necessary to decide, and that promptly, on one of two modes of proceeding, namely, whether to leave the whole survey to be completed during the following spring and summer, or to endeavour to follow it up this autumn. After mature consideration I determined on adopting the first of these measures, and giving up all hopes of prosecuting the survey at present.

My reasons for arriving at this conclusion I shall briefly mention, as such a step may appear rather premature. I saw from the state of the ice and the prevalence of northerly winds that there was no probability of completing the whole of the proposed survey this season; and although part of the coast, either towards the Strait of Fury and Hecla, or towards Dease and Simpson's farthest, might be traced, yet to accomplish even this might detain us so long that there would be no time to make the necessary preparations for wintering, and we should thus be under the necessity of returning to Churchill without accomplishing the object of the expedition, or, if we remained at Repulse Bay, run the risk of starving, for I could obtain no promise of supplies from the natives, and all the provisions we had carried with us would not go far to support the party throughout the winter. We should thus have (it

se. ing

ien ind

ed-

ey

ınd

his

ied

ng

ıall

her

the

no

sed

ast,

or

be

ain

the

uld hill

ion,

c of

lies

had

the

ave

Aug. 1846.

to depend almost, if not altogether, upon our own exertions for the means of existence both in regard to food and fuel.

It ought to be borne in mind that we were differently situated from any party that had hitherto gone to these cold and barren regions. The resources of the country were quite unknown to us; it was not likely that the deer would remain near at hand all winter, as we were at too great a distance from the woods; and it was very evident, for the same reason, that we should not be able to procure any sort of fuel after the first fall of snow, which there was little doubt would occur some time in September.

Before reaching the Arctic Sea to the west of Melville Peninsula, I was for various reasons inclined to agree with the opinion of Sir John Ross, "that Boothia was part of the continent of America." This opinion was strengthened when I observed the great rise and fall of the tide, which must have affected the tides at the Castor and Pollux River, had there been a strait of any width separating Boothia from the mainland, unless indeed the assumption of Captain Sir J. Ross, that "the sea to the west of Boothia stands at a higher level than that on the east side," be correct. In that case there would be a continual easterly current, which could scarcely fail to have been noticed by so acute an observer as Simpson.

Retaining one man with myself to guard our

a

p

S

a

d

iı

fi

q

a

3

V

n

b

W

pi

af

bo

ki

tu

ha

te

n

by

uı

of

ev

m

Aug. 1846.

stores and attend the nets, on the 11th I sent over the remaining six to assist in bringing over the boat. Ouligbuck had now been about two days looking for deer, and I began to feel anxious about him, when he made his appearance between 9 and 10 A.M. with the venison of a young deer on his back.

As soon as my companion had returned from the nets, out of which he got no fish, I took a walk for the purpose of looking out for fishing stations and a site for our winter house. For the latter I could find no better place than a narrow but not deep valley within a few hundred yards of our landing-place, and about a hundred and fifty from North Pole River on its east side. There appeared to be various small bays along shore to the eastward which were likely to produce fish. A flock of laughing geese (anser albifrons) flew past quite close to me; but having only my rifle, I could but send a ball after them and missed as was to be expected.

In a small pond an eider-duck was observed with her young brood apparently not more than twelve days old. The male eider and king ducks had already left this quarter, having migrated to the southward.

12th.—A cloudy day with a strong breeze from N.N.W. Two salmon and a trout were got from the nets, but Ouligbuck killed no deer. In the evening, when on my way to set a net in a lake

er

he

ys

ut

9

on

he

or

 $^{\mathrm{ad}}$ 

ld

ep

g-

tlı

be

 $^{\mathrm{rd}}$ 

of

te

ut

be

th

ve

 $\mathbf{d}$ 

10

m

m

ie

e

Aug. 1846.

at no great distance, I fell in with a covey of ptarmigan, (T. rupestris,) most of the young being strong on the wing, and bagged eighteen brace in an hour or two. Knocking down those birds on this day made me half funcy myself among the grouse in my own barren native hills.

On the 13th the weather was raw and cold with frequent showers, and a gale of wind from the same quarter as the day before. Four salmon were caught, and a deer was shot. The thermometer varied from 36° to 38°. Four Esquimaux men and two women visited us to-day.

The 14th was much like the 13th, but there was As the visits of the natives had now become rather frequent, and as they brought nothing with them, but appeared to expect both food and presents, I bade Ouligbuck say that we could not afford to feed them any longer, and that they had better return to their huts, where I knew they were killing deer enough to support themselves. On returning from my daily walk, I found that our friends had taken leave rather hurriedly, having been detected appropriating some salt fish, which they could For this they were sharply reprimanded by the interpreter, and one of the ladies was most ungallantly accused by her husband of being the offender. Corrigal and I hauled the seine in the evening and caught thirty-three salmon; fourteen more were got out of the nets.

15th.—This was a beautiful day throughout. In

Aug. 1846.

the evening, the sky being clear and cloudless, some stars were visible, and a few streaks of orange-coloured aurora showed themselves to the southward. The seine was again hauled, and thirty-two salmon (some of them very small) caught, whilst the nets produced eleven more. Just as we were landing our fish, the men who had been taking over the boat made their appearance, being a day earlier than I expected. By keeping the proper route three of the portages were avoided, and they had the advantage of a fine fair breeze all through the lakes. The large bay (Akkoolee) was reported as being more closely packed with ice than before. This was nothing but what I should have expected after the late north-westerly winds.

a

tl

ir

d

in

ef

it

br

ba

oa

th

fix

th

ra

st

fu

W

рa

F

tu

oll

The two Esquimaux, Arkshuk and Ivitchuck, ("Anglice" Aurora and Walrus,) who had been engaged to aid in dragging the boat over the portages, had wrought well, and readily accommodated themselves to the habits of the men. They were well recompensed; and Ivitchuk (a merry little fellow) was engaged to accompany me on my intended spring journeys.

The boat was for the present left at North Pole Lake, as it might still be required there.

The 16th was a day of rest, and the 17th was so stormy and wet that little work could be done.

All hands were now busily employed making preparations for a long and dreary winter; for this purpose four men were set to work to collect stones

Sept. 1846.

for building a house, whilst the others were occupied in setting nets, hunting deer, and gathering fuel. Our work was much impeded by rainy weather, particularly the house building, as the clay or mud was washed away as soon as applied.

We found that our nets were so much cut up by a small marine insect from a half to three-quarters of an inch long, resembling a shrimp in miniature the favourite food of the salmon-that it was quite impossible to keep them in repair. I thought to destroy their taste for hemp by steeping the nets in a strong decoction of tobacco, but it had no

effect.

e

st

e

y

er

y

rh

d

e.

 $\mathbf{d}$ 

k,

en

٠t-

 $^{\mathrm{ed}}$ 

re

tle

ny

ole

SO

ng

iis

es

On the 2nd September our house was finished; its internal dimensions were 20 feet long by 14 feet broad, height in front  $7\frac{1}{2}$  feet, sloping to  $5\frac{1}{2}$  at the We formed a very good roof by using the oars and masts of our boats as rafters, and covering them with oilcloth and moose skin, the latter being fixed to the lower or inside of the rafters, whilst the former was placed on the outside to run off the The door was made of parchment deer-skins stretched over a frame of wood. The walls were fully two feet thick, with three small openings, in which a like number of windows, each having two panes of glass, were placed.

Our establishment was dignified with the name of Fort Hope, and was situated in 66° 32′ 16" N.; longitude (by a number of sets of lunar distances with objects on both sides of the moon) 86° 55′ 51″ W.

Sept. 1846. The variation of the compass on 30th August was 62° 50′ 30" W.; mean dip of the needle, and the mean twice of a hundred vertical vibrations in the lide of declination 226".

tl

tl

h

S b.

tl

m

fc

OI

ŧι tl

S

n

si

ra fo

th

th

 $\mathbf{c}$ 

ne

h

A sort of room was formed at one end by putting up a partition of oilcloth. In this, besides its serving as my quarters, all our pemmican and some of the other stores were stowed away.

From the 5th to the 13th I was up at North Pole and Christie Lakes in the boat with three men, our object being to look out for fishing stations, and also to purchase dogs from the Esquimaux. The wind being from the north, we did not reach the Esquimaux encampment till the 10th. They had shifted their tents from the narrows to a small point about eight miles up Christie Lake, where the deer were more numerous, among which they seemed to have made great havoc, to judge by the abundance of skins and venison lying in all directions. Our friends were delighted to see us, and had improved much in appearance, the only poor animals about them being their dogs, which appeared to get no more to eat than was barely sufficient to keep them in life. I looked out four of the best, being all I wanted at present, for which I promised a dagger each, intending to take them with us on our During our stay here a band of deer came to the edge of the lake, and after feeding a short time took the water. Three of the natives slipped noiselessly into their kayaks, and lay waiting, until

S

e

e

ıe

le

ır

 $\mathbf{d}$ 

ıe

ıe

 $^{id}$ 

nt

er

ed

n-

S.

 $^{\mathrm{id}}$ 

.ls

et

ep.

ıg

 $\mathbf{a}$ 

ur

1e

rt

ьe

til

Sept. 1846.

the deer were far enough out in the water, to intercept them, but just as they were on the eve of starting the wind changed a little, and the deer smelling their enemy wheeled about, and were soon in safety on the beach from which they had started.

Many large flocks of Hutchins and snow geese had been seen for the last few days passing to the southward. The blue-winged goose of Edwards is by some ornithologists considered as the young of the last named bird in one of its stages towards maturity, but this opinion I believe to be erroneous, for the following reasons.

During a ten years' residence at Moose Factory, on the shores of Hudson's Bay, I had many opportunities, every spring and autumn, of observing both the snow and the blue-winged goose in their passage to and from their breeding places, the marshes near Moose being favourite feeding ground.

In spring both species are very nearly alike in size, the blue-winged goose, although shorter, being rather the heavier bird. In the autumn there are four distinct varieties, two of which exactly resemble in size and plumage those seen in the spring, whilst the others are much smaller, and differ much from these and from each other in their markings; the young of the snow goose being of a light grey colour, darkest on the head and upper part of the neck; whilst the young of the blue-winged goose is of a dark slate colour, approaching to black on the head and neck. Neither do the young separate

ta

SI

n I

sı li

W

W

tl

0

a

tl

y fo

u

a

a

Sept. 1846.

from the old, as has been asserted; for families may be seen feeding by themselves all over the marshes, the old bird keeping a sharp look-out, and giving timely warning to her brood of any approaching danger. In fact the Indian, who has thoroughly studied the habits of the bird, takes advantage of her affection for her young, and of their attachment to their parent, to make both his prey. Well knowing that the young are easily decoyed by imitating their call and by mock geese set up in the marsh, and that the old bird, although more shy, will follow them, he waits patiently until she comes within range; if he shoots her he is pretty sure to kill the greater part of the others, as they continue to fly over and around the place for some time after.

During the night of the 10th, when near the north end of the lake, we experienced one of the severest snow storms I ever witnessed. As we were sleeping on shore we never thought of putting up any sort of shelter; the consequence was that in the morning we were covered with snow to the depth of a foot. Our boat, which had been hauled up on the beach, was blown away from her fastenings, and carried several hundred yards into the lake among some stones. Being the only one of the party provided on the spot with Macintosh boots, it fell to my lot to wade out to the boat, throw overboard the ballast, lift her bows over the stones, and take a line to the shore; which, from having miscalculated the depth of the water, I found a more disagreeable

Sept. 1846.

task than I had expected. Fortunately the boat sustained no injury. It was now about 6 o'clock in the morning of the 11th, and as the storm continued unabated we made a sort of tent of our sails. In doing this the men got so wet and cold, from the snow thawing on them, that they could not even light their pipes.

s,

g y

er

to

g

ir

at

e

e

rt

d

h

st

rt

t.

ı,

d

 $^{\mathrm{d}}$ 

t

e

e

e

In the afternoon the weather improved, and we were able to scrape a little fuel together, with which we cooked some salmon and boiled a kettle of tea, which made us feel quite comfortable again. We thus combined breakfast, dinner, and supper in one meal.

The hares had already acquired their winter coat, and the golden plovers and sandpipers had all disappeared, but some Lapland and snow-buntings and the shore-lark were still to be seen.

A little after noon on the 13th the wind shifted to the S.W., and we got under weigh to return home. A couple of hours brought us to the Esquimaux, where we stopped to take on board our dogs. A young lad also came with us to carry some medicine for the patriarch of the tribe, who was labouring under various complaints peculiar to old age. We arrived at North Pole River at 6 P.M., having had a beautiful run all the way.

As we were not likely to require the boat on the lakes again this season, she was hauled up and placed in security for the winter. While at the lake we had not been able to procure much more food than was

Sept. 1846.

necessary for our own use, but this may in part have been attributable to the bad weather.

w

m

tiı

Sι

w

th

la

de

W

m

se

a

aı

ev

in

cl

V

b

cl

y

h

O

1

b

O

The storm of the 10th had been much felt at our house, and so great was its force that the boat left there was lifted a few yards by it, but received no injury. Much heavy ice was driven into the bay and lay heaped up all along the shore.

Our house was still far from comfortable, the clay being quite wet and producing a most unpleasant feeling of dampness,—far more disagreeable than a much lower temperature with dry weather.

Our time was now continually occupied in collecting fuel, (portions of which, as soon as it became dry, were built up into small heaps on the rocks near the house,) in fishing, and in shooting deer and partridges.

The routine of our day's work was as follows: in the morning we were up before day-light; the men got their orders for the several duties they had to perform, which were principally carried on out of doors, and at which they set to work immediately after rolling up their bedding and taking breakfast. This meal usually consisted of boiled venison, the water with which it was cooked being converted into a very excellent soup by the addition of some deer's blood, and a handful or two of flour.

Our dinner, or rather supper, consisted of the same materials as our breakfast, and was taken about 4 or 5 o'clock; after that, my time was employed in writing my journal or making calculations; whilst the men

ve

ur ft

10

ıy

ıy

nt

a

1-

e-

ıe

g

n

n

O

ρf

y

t.

e

e

e

Oct. 1846.

were busy improving themselves in reading, arithmetic, &c., in which I assisted them as much as my time would permit. Divine service was read every Sunday when practicable.

On the 20th the pools of water were covered with ice sufficiently strong to be walked upon, and on the 28th some hooks were set under the ice on the lakes for trout. During the latter part of the month deer were very numerous. As many as seventeen were shot on the 28th, and on the following day ten more were got, seven of which were killed by myself within a few miles of the house. On the 29th a considerable portion of the bay was frozen over, and the seals were seen popping up their heads every now and then through the ice to keep breathing places open.

The weather during this month having been very changeable and stormy, and unfavourable for observations of all kinds, the sextant had frequently been exchanged for the rifle—a not unwelcome exchange to one addicted to field-sports "from his youth upwards."

Our sporting book for the month showed that we had been doing something towards laying in a stock of provisions for winter; 63 deer, 5 hares, one seal, 172 partridges, and 116 salmon and trout, had been brought in.

October.—During the first part of this month some of the men were employed in building a store of snow for our provisions, and covering it with two Oct. 1846.

of the sails. On the 12th and three following days there was one continued storm which drifted the snow all round the house as high as the roof, and on the night of the 15th would have choked all our dogs that were chained outside, had not Adamson and another got up and cut their fastenings. On the 16th, when it cleared up, the thermometer first fell to zero.

The cold had now penetrated in-doors and frozen the clay on the walls, which made us much more comfortable. On attempting to open some books that had been lying on a shelf, I was surprised to find that the leaves were all frozen together; when I mention this, and also that our powder horns and every other article that was bound with brass or silver burst their fastenings, some idea may be formed of the dampness of our house whilst the clay on the walls was wet.

On the 19th, when out shooting, having killed one deer, I went in pursuit of another (a large buck) that had been wounded, and put four balls through him. Thinking that the last ball had settled the business, (for he had fallen,) I went carclessly up to him without re-loading my rifle, and when within a few yards I believe I apostrophized the animal much in the following strain—"Ah! poor fellow, you are done for at last!" when the deer, as if he had understood what I said, and thought I was adding insult to injury, sprung to his legs in a moment, and at a couple of bounds

lays the

and

our son

On

first

zen

omthat

find

n I

rns rass

be.

clay

lled

rge

alls

had

rent

ifle,

tro-

11t!"

aid,

ing

nds

his horns were within a foot of me. Circumstanced Oct. 1846. as I was, I thought with Falstaff "that discretion was the better part of valour," and beat a hasty retreat, laughing heartily all the time at the strange figure we must have made. Taking the deer by the horns could have been of no use, and might have cost me some troublesome bruises and scratches.

Twelve Esquimaux and a boy visited us on the 23rd; among whom was the man (named Shi-ma-kuk) to whom the sledge belonged, part of which we had used for fuel when near Cape Lady Pelly with the He was now rewarded, and apparently so much to his satisfaction that he would have had no objections to have another sledge burnt on the same They reported that the bay, to the west of Melville Peninsula, had been packed full of ice ever since we were over there, until a few days before they came away, when there was some open water to be seen. Besides purchasing five dozen rein-deer tongues, a seal-skin full of oil, and some other articles, we added two good dogs to our team.

Among other information they told me that there was an island in Akkoolee (the large bay west of Melville Peninsula,) named Sha-took, (which means low or flat,) on which large trees grew; but they acknowledged that none of them had ever been on the island, although they had been near enough to see the trees distinctly. In this I believe their imaginations had deceived them, aided perhaps in some degree by a peculiar state of the atmosphere,

d€

br

w

pı

a

a

q١

p

рı

cc

yŧ

w

Ι

a

n

01

h

re

ti

tr

m

a

la

V

tl

n

S

Oct. 1846.

during which the appearance of the land has been so distorted that it has been mistaken for woods. Some round sticks, probably spars belonging to one of the two vessels left in Prince Regent's Inlet, having been picked up along the west shore of Melville Peninsula, had no doubt strengthened the opinion they had formed. Two of their party whom we had never seen, were drowned in Miles Lake by falling through the ice; the one in chasing a deer, and the other, it is supposed, in attempting to save his companion.

Our visitors left us on the 25th, promising to return soon with some deer-skin dresses. During the whole of the month we were occupied much the same way as in the previous one. Deer were numerous during the first part of it, but scarce latterly; sixty-nine were shot, but the produce of our nets had fallen very low, eighteen salmon and four trout being all we caught. The highest temperature of the month was 38°, whilst the lowest was 15°. Although there was a great deal of very stormy weather, there were some clear calm nights, of which I took advantage to obtain lunar distances.

Two observatories had been built of snow, with a pillar of ice in each (at the suggestion of Captain Lefroy, R. A.), the one for the dip circle, the other for an horizontally suspended needle to try the effects of the aurora upon it.

So much snow had fallen that it lay four feet

een

ds.

one

let,

of

the

om

by

er,

ave

to ing

ıch

ere

rce of

ind pe-

vas

ery

ıts,

lis-

ı a

iin ier

:he

eet

Nov. 1846.

deep on the roof of our meat store, and was near breaking the masts which supported it; so that we were obliged to raise its walls about a fathom to prevent such an occurrence in future.

On the 4th November, when out looking for deer a little before day-light in the morning, I observed a band of animals coming over a rising ground at a quick pace directly towards me. I at first supposed them to be deer, but on a nearer approach they proved to be wolves, seventeen in number. continued to advance at full speed until within forty yards, when they formed a sort of half circle to leeward. Hoping to send a ball through one of them, I knelt down and took what I thought a sure aim at a large fellow that was nearest; unfortunately it was not yet broad day-light, and the rascals all kept end on to me, so that the ball merely cut off a line of hair and a piece of skin from his side. They apparently did not expect to meet with such a reception, for after looking at me a second or two they trotted off, no doubt as much disappointed at not making a breakfast of me as I was at missing my Had they come to close quarters (which they sometimes do when pressed hard for food) I had a large and strong knife which would have proved a very efficient weapon. On my way home I shot three hares.

On the 5th two partridges were shot which very much resembled the tetrao saliceti, but which I suppose to be the T. mutus. The parasitæ found on

Nov. 1846.

them differed from those usually found on the willow grouse.

ar

T

fo

in

in

fa

VE

fe

su

m

c

ra

h

h

tl

g

a

la

p

h

h

n

b

n

We began during this month to find that we could not afford fuel to dry our clothes; I therefore adopted the plan that a celebrated miser took to warm his food, by taking them under the blankets with me at night, and drying them by the heat of the body. This, it may be supposed, was not very agreeable, particularly when the weather became colder, for the moisture froze during the day on the blankets, which sparkled with hoar frost when I went to bed.

In the afternoon of the 9th we had one of the most severe snow storms that had yet been experienced, and I was much alarmed at the non-arrival of four men who had gone in the morning to examine some nets and set others in North Pole Lake eight miles from the house. Guns were fired to attract the attention of the party, who made their appearance at half-past 8 P.M., when we had given up all hopes of seeing them until the following day. They had been upwards of eight hours in coming as many miles, and were like walking pillars of snow when they came in. The four dogs they had with them were still missing, having run off with the sled as soon as they smelt the house. On the following day they were found entangled with one another, and the sled stuck fast against some rocks. One or two of the dogs were completely covered up with snow, but all safe.

ow

we

bre

to

ets

of

ery

me

he

I

he

e-

/al

to

ole

 $\mathbf{ed}$ 

eir

en

ıy.

as

W

th

he

ol-

ne


S.

эd

Nov. 1846.

About 2 P.M. on the 25th, two Esquimaux men and a boy, named Arkshuk (Aurora Borealis), Took-oo-lak (the falling stick), and Che-mik-tee (snuff), came to see us with deer-skin clothes, &c. for barter.

I had a good deal of conversation through the interpreters with Arkshuk, whom I found rather intelligent and communicative. It appears that the favourite food of these Esquimaux is musk-ox flesh; venison ranks next, and bear and walrus are preferred to seal and fish. Their theory regarding the sun and moon is rather peculiar. It is said that many years on, not long after the creation of the world, there was a mighty conjuror (Esquimaux of course), who gained so much power that at last he raised himself up into the heavens, taking with him his sister (a beautiful girl) and a fire. To the latter he added great quantities of fuel, which thus formed the sun. For some time he and his sister lived in great harmony, but at last they disagreed, and he, in addition to maltreating the lady in many ways, at last scorched one side of her face. She had suffered patiently all sorts of indignities, but the spoiling of her beauty was not to be borne; she therefore ran away from him and formed the moon, and continues so until this day. Her brother is still in chase of her, but although he sometimes gets near, he will never overtake her. When it is new moon, the burnt side of the face is towards us; when full moon, the reverse is the case.



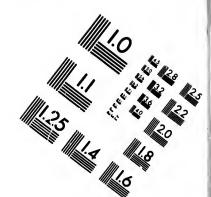
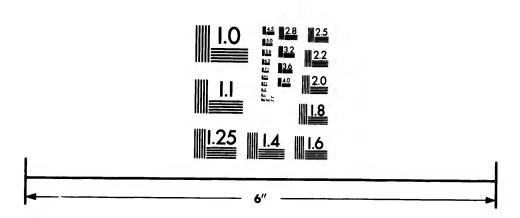



IMAGE EVALUATION TEST TARGET (MT-3)



Photographic Sciences Corporation

23 WEST MAIN STREET WEBSTER, N.Y. 14580 (716) 872-4503

STATE OF THE STATE



Nov. 1846.

The stars are supposed to be the spirits of the dead Esquimaux that have fixed themselves in the heavens, and falling stars, or meteors, and the aurora borealis, are those spirits moving from one place to another whilst visiting their friends.

The highest, lowest, and mean temperature of November were respectively + 28°, -25°, and + 0.68. Only twelve deer, nine hares, and a few partridges had been shot, whilst our nets produced about sixty fish, the greater part of which were small.

Dec. 1846.

## CHAPTER V.

he he ra to

of nd

ew ed all.

Winter arrangements completed—Learn to build snow houses—Christmas-day—North-pole River frozen to the bottom—1st January—Cheerfulness of the men—Furious snow-storm—Observatories blown down—Boat buried under the snow—Ouligbuck caught in the storm—Dog attacked by a wolf—Party of natives take up their residence near Fort Hope—Esquimaux mentioned by Sir John Ross known to them—Boat dug out of the snow—A runaway wife—Deer begin to migrate northward—A wolf-chase—First deer of the season shot—Difficulty of deer-hunting in spring—Dimensions of an Esquimaux canoe—Serious accident to Ouligbuck—A conjuror—Preparations for the journey northward—Temperature—Aurora Borealis.

During December we completed our various buildings, and formed passages under the snow, so that we could without exposure go to any of them. There were four houses, viz.: one for provisions, another for fuel, a third for oil, dog's meat, &c., and a fourth for the men's spare luggage, for which there was no room in the dwelling-house, and which had been stowed in the tents until it was found necessary to take them down.

Dec. 1847.

Being desirous of requiring as little assistance from the Esquimaux as possible, I attempted to build a snow house after the native fashion, and succeeded tolerably well; finding that the process was not so difficult as I anticipated, after a few trials one or two of the men became very good masons. We had now no encouragement to move much about, as there was no game to be seen, and the weather was very unsettled, and consequently no more exercise was taken than was necessary to keep us in good health. In stormy weather, not being able to get out of doors, the men wrestled or played some game which called the muscles into action, and thus kept up the animal heat.

On the 21st, the sun's lower limb rose about double his diameter above a rising ground to the southward, on a level with Fort Hope. On the 23rd and 24th, whilst looking out some good venison for our Christmas dinner, we examined our stock of such provisions, and found that we had not enough to last us until the return of the deer in spring; fortunately we had still a good supply of permican left.

Christmas-day was passed very agreeably, but the weather was so stormy and cold that only a very short game at foot-ball could be played. Short as it was, however, it was sufficiently amusing, for our faces were every moment getting frost-bitten either in one place or another, so as to require the continual application of the hand; and the rubbing, running

Jan. 1847.

about, and kicking the ball all at the same time, produced a very ludicrous effect.

ce

to

id

ss w

ьd

ve

 $^{\mathrm{1}}$ 

:l**y** 

to

ot

or

ıto

out

he

 $\mathbf{rd}$ 

for

of

gh

g; an

but

ery

s it

bur

ner

ual

ng

Our dinner was composed of excellent venison and a plum-pudding, with a moderate allowance of brandy punch to drink a health to absent friends.

For some time past, washing the face had been rather an unpleasant operation, as any water that got among the hair froze upon it immediately. This is mentioned by Sir George Back as having occurred once to him at Fort Reliance, in 1833. On the 28th, North Pole River got frozen to the bottom, so that we were forced to go to a lake to the S.W. of Beacon Hill, about half a mile distant, for water.

The 1st of January was as beautiful a day as we could have wished to begin the new year with. There was a light air of wind, and the temperature varied from — 23° to — 26°. After a most excellent breakfast of fat venison steaks, all the party were occupied for some hours with a spirited game at foot-ball, at which there was much fun, the snow being so hard and slippery that several pairs of heels might be seen in the air at the same time.

My dinner consisted of part of a hare and rein-deer tongue, with a currant pudding as second course. The men's mess was much like my own, except that they had venison instead of hare. A small supply of brandy was served out, and on the whole I do not believe that a more happy company could have been found in America, large as it is. Tis true that

Jan. 1847.

an agreeable companion to join me in a glass of punch, to drink a health to absent friends, to speak of by-gone times and speculate on the future, might have made the evening pass more pleasantly, yet I was far from unhappy. To hear the merry joke, the hearty laugh, and lively song among my men, was of itself a source of much pleasure.

On the 7th the tracks of a few deer were unexpectedly seen within a few miles of the house; and on the following day the thermometer showed a temperature of — 47°, the lowest we experienced during the winter.

The 9th was a more disagreeable day than any we had yet had. A storm from the north with thick snow-drift, and a temperature of 72° below the freezing point, made it feel bitterly cold. Fortunately we had some days before made a house for our dogs, else they must have inevitably been frozen to death. Such was the force of the gale for two days that both observatories were completely demolished, and wherever the snow banks projected in the slightest degree above the surrounding level, they were worn away by the friction of the snow-drift as if cut with a knife.

The thermometer indoors varied from 29° to 40° below the freezing point; which would not have been unpleasant where there was a fire to warm the hands and feet, or even room to move about; but where there was neither the one nor the other, some few degrees more heat would have been preferable.

of ık

ht

I

ıe as

n-

е;

a

 $_{\mathrm{ed}}$ 

ny

ck

he

ly

ŗs, th.

at

ed,

he

ey

as

100

en ids

ere ew

As we could not go for water we were forced to Jan. 1847. thaw snow, and take only one meal each day. waistcoat after a week's wearing became so stiff from the condensation and freezing of my breath upon it, that I had much trouble to get it buttoned.

The gale did not subside until the 15th, when we were busily employed repairing the damages done by the wind and drift. As a great weight of snow had lodged upon our boat, we were afraid she might be injured by the pressure, and some of the men were employed to search for her, but there was some difference of opinion about her exact situation, and it was two days before she was found, after digging to the depth of eight feet.

A stick was set up at one end of the boat that there might be no difficulty in finding the place again.

One cause of discomfort to me was the great quantity of tobacco smoke in our low and confined house, it being sometimes so thick that no object could be seen at a couple of yards' distance. whole party, with the exception of myself, were most inveterate smokers; indeed it was impossible to be awake for ten minutes during the night without hearing the sound of the flint and steel striking a light. Of course I might to a great extent have put a stop to this, but the poor fellows appeared to receive so much comfort from the use of the pipe, that it would have been cruelty to do so for the sake of saving myself a trifling inconvenience.

This month was so stormy that the most of our

Jan. 1847.

time when we could get out of doors was passed in clearing away the snow that drifted about our doors and over the house, and in rebuilding and repairing. The boat, and also the stick that had been set up as a mark, were completely covered over. On the 18th Ouligbuck had gone out to hunt, and did not return till the 25th, after I had given up all hopes of ever seeing him again in life. It appeared that he had visited the Esquimaux at Christie Lake for the purpose of speaking to them about not having kept their promise regarding some oil that they said they would bring to us, and which they had omitted to He had been caught by the storm of the 18th before he reached his friends, and was obliged to build a snow hut, in which he passed the night comfortably enough. On the following morning, when it cleared up a little, he found that he was not more than two hundred yards from his destination, which the thickness of the weather on the previous day had prevented him from seeing.

One of the dogs we had lent this party to aid in drawing some provisions to the coast had a narrow escape from a wolf. Having broken loose she set out on her return home, when she was attacked by the wolf, and treated much in the same way that Tam O'Shanter's mare was by Cutty Sark, for

"The wolf had caught her by the rump, And left poor Surie scarce a stump."

On the last day of January some Esquimaux, who

'n

rs

g.

ìS h

'n

er.  $\mathbf{d}$ 

ıe

pt

y

to th

to

ht

g,

ot

n,

ıs

in

w

et

y

at

10

were to take up their quarters near us, arrived with Feb. 1847. part of their luggage and provisions, and built their snow house near the south side of Beacon Hill. This would have been the best situation for our establishment, as it was completely sheltered from the northerly gales, but we were too late in making the discovery.

I visited the Esquimaux on the 1st February, and found the old man, named Shishak, and his wife in their comfortable house, which was so warm that my waistcoat, which had been frozen quite stiff for some time past, actually thawed. It was not easy to learn any of the peculiarities of these people. as Ouligbuck was rather shy about describing their Ouligbuck's son informed me that even in winter they strip off all their clothes before going to bed.

When taking a walk on the 3rd I passed near the Esquimaux, and found one of them repairing the runners of his sledge. The substance used was a mixture of moss chopped up fine, and snow soaked in water, lumps of which are firmly pressed on the sledge with the bare hand, and smoothed over so as to have an even surface. The process occupied the man nearly an hour, during the whole of which time he did not put his hands in his mitts, nor did he appear to feel the cold much, although the temperature was 30° below zero.

On the 4th Ouligbuck set his gun for a wolf that had been prowling about for the last few days. The Feb. 1847.

usual mode is to fix the gun to two sticks with its muzzle pointed to a bait placed at the distance of fifteen or twenty yards, with a line attached to it, the other end of which is fastened to the trigger; but Ouligbuck's plan was quite different from this. He enclosed the gun in a small snow house, in such a manner that there was nothing visible but the bait, which was not more than a foot from the muzzle, so that the shot could scarcely miss the head of the animal. When Ouligbuck went to his gun next morning, he saw the track of the wolf, and followed it to the dog-kennel, in which he had comfortably taken up his quarters; he immediately took the brute by the tail and dragged him outside much against his will, when he was soon dispatched with an ice-chisel. This animal was very large, but in the last stage of starvation, with a severe arrow or gun-shot wound in one thigh. He measured 5 feet 9 inches from the nose to the tip of the tail, (length of tail 1 foot 7 inches,) and his height at the shoulder was 2 feet 8 inches.

On the 7th a man named Ak-kee-ou-lik, who had promised us four seal-skins of oil, arrived and said that he could only let us have one, because the bears had broken into his "cache" and devoured nearly all its contents. This story I did not believe at the time, and I afterwards found out that it was false. I felt a good deal annoyed at the man's not keeping his promise, because we had depended much upon this supply for fuel and light.

Feb. 1847.

To save the former, we had during part of last month taken only one meal a-day, and discontinued the comfort of a cup of tea with our evening repast. Of oil, our stock was so small, that we had been forced to keep early and late hours, namely, lying occasionally fourteen hours in bed, as we found that to sit up in a house in which the temperature was some degrees below zero, without either light or fire, was not very pleasant. Fortunately we all enjoyed excellent health, and our few discomforts, instead of causing discontent, furnished us with subjects of merriment. For instance, Hutchison about this time had his knee frozen in bed, and I believe the poor fellow (who by-the-bye was the softest of the party) was afterwards very sorry for letting it be known, as he got so heartily laughed at for his effeminacy.

e

e

e

d

is il

١,

d

d

e

 $\mathbf{d}$ 

t.

On the 9th, one of the Esquimaux women (wife of Keiktoo-oo) that came to see us, had a brass wheel 1½ or 2 inches in diameter fastened on her dress as an ornament. It was evidently part of some instrument, probably of some of those left by Sir John Ross at Victoria Harbour. I wished to purchase it, but she would not part with it.

15th.—Akkeeoulik brought over a large and heavy hoop of iron, which had been at one time round the rudder head, bowsprit end, or mast head of a vessel, as he said it had been taken off a large stick. I did not buy it from him, as he was in disgrace for having disappointed me

Feb. 1847.

about the oil. About 1 P.M. on the same day a number of the natives paid us a visit, among whom were Ec-vu-chi, I-vit-chuk, and Ou-too-ouniak, three of the most decent and best behaved of the party. They brought us a quantity of venison, of which they had still a large stock, and some of which they were now willing to dispose of, as they found that they had more than was requisite for their own consumption.

They had frequently seen Ooblooria, Ikmallik, and some of the other Esquimaux mentioned by Sir John Ross, and I also further learnt that the man with the wooden leg, named Tulluahiu, was dead, but how long since I could not discover.

The greater part of the men had been employed for the last fourteen days digging away the snow from the boat to relieve her from the pressure, as she was covered up to the depth of more than twelve feet. This was no easy task; however, we managed it in the following manner. Having cut a narrow opening through the snow down to the boat, we erected a tackle over it and hoisted up the loose snow, as it was removed with spades and axes. After excavating a space the full length of the boat, and clearing the snow out of it, the bow and stern were alternately raised, and the blocks of snow which were chopped from the top pushed underneath to prevent its sinking down again. In this way the men could work without exposure, and when the weather was stormy the hole was covered with a sail, so that the snow-drift could not interfere with our

Feb. 1847.

labours. We had yesterday got her close to the top of the snow roof, and to-day the weather being fine she was hauled out and found to be uninjured, except a small split in one of her thwarts caused by the great weight. She was now placed in a situation where there was no danger of her being again drifted over.

ŀ

£

The Esquimaux left us on the 17th, having behaved themselves in the most exemplary manner. One of Akkeeoulik's wives (quite a young dame with a most interesting squint) took this opportunity of leaving her husband and putting herself under the care of her father Outoo-ouniak, the alleged cause of her dissatisfaction being that she did not get enough to eat. The disconsolate man followed the party for some distance in hopes of persuading the runaway to return, but without success.

Our fuel getting rather scarce, some of the men were sent to dig among the snow for moss and heather, and they usually got as much in a day as would cook one meal, but as the spring advanced, and the snow began to disappear, two men could procure as much as we required. When the men were taking a walk after divine service on the 21st, they saw the traces of five deer going northward.

On the 22nd Turner commenced making two sledges for our spring journeys. They were to be from 6 to 7 feet long, 17 inches broad, and 7 inches high. The only wood we had for this purpose was the battens with which the inside of our

Feb. 1847. boats was lined, it being necessary to nail three of them together to form runners of the required height. A wolf was shot by Ouligbuck during the night within 10 yards of the door of the house, and six or eight more were seen at no great distance off in the morning.

> When taking my usual exercise, I came upon a white owl feasting on a hare which it had killed after a severe struggle, to judge by the marks on the snow. Half of it was already eaten. Another wolf was shot on the 25th at a set gun, but there was nothing of him to be found in the morning except a little hair and blood, all the rest having been eaten or carried off by his companions. Some more deer tracks were seen going northward. On the 26th the height of Beacon Hill was found to be 238 feet above the level of the sea at half-flood.

> Next day Nibitabo saw thirty deer and ten partridges, but only shot two of the latter. The former were in the middle of a large plain, and took good care to keep out of gun-shot, much to the annoyance of our deer-hunter, who is one of the keenest sportsmen I have ever met with.

> There were two wolves wounded by Ouligbuck's gun last night, one of which he caught before breakfast. I went with him after the other in the forenoon, and got sight of him about three miles from the house. Although his shoulder was fractured, he gave us a long race before we ran him down, but at last we saw that he had begun to eat snow, a

Mar. 1847. sure sign that he was getting fagged. When I came up with him, so tired was he that I was obliged to drive him on with the butt of my gun in order to get him nearer home before knocking him on the head. At last we were unable to make him move on by any means we could employ. Ferocity and cowardice, often if not always, go together. How different was the behaviour of this savage brute from that of the usually timid deer under similar circumstances. The wolf crouched down and would not even look at us, pull him about and use him as we might; whereas I never saw a deer that did not attempt to defend itself when brought to bay, however severely wounded it might be.

e

e

e

a

a,

On the 1st March one of our sledges that had been finished was tried, and found to answer well.

The deer were now steadily migrating northward, some being seen every day, but there were none killed until the 11th, when one was shot by Nibitabo; it proved to be a doe with young, the fœtus being about the size of a rabbit. The sun had so much power that my blankets by being exposed to the air got completely dried, being the first time that they had been free from ice for three months.

Shortly after divine service on the 14th, Ak-keeoulik, who had gone some days before to his father-in-law's to endeavour to reclaim his better half, returned with his lost treasure, one of the most lazy and dirty of the whole party, and a most arrant thief to boot. Two deer were shot on the

Mar. 1847.

15th, and two more on the 18th. Deer-hunting had become very different from what it was in the autumn.

The greater part of the hollows which favoured our approach in the latter scason were now filled up with snow, which, from wasting away underneath, made so much noise under foot that in calm weather it was almost impossible to get within shot. The deer were besides continually moving about in the most zig-zag directions, and were so much startled at the report of a gun that it was evident they had been a good deal hunted during the winter.

On the 20th Nibitabo was affected with inflammation of the eyes, which was relieved by dropping laudanum into them. On the 26th we made a new water hole on the lake, when the ice was found to be 6 feet 10 inches thick. I measured the dimensions of an Esquimaux canoe, and found them as follows:-length 21 feet, breadth amidships 19 inches, and depth where the person sits 9½ inches. The timbers are one-half or fiveeighths of an inch square, and placed three inches apart near the centre of the canoe, but gradually increased to five inches at each end. The cross-bars are three-quarters of an inch thick and a foot from each other; these were morticed into gunwales 21 inches broad by half-an-inch thick, the whole being covered with seal skin in the usual manner. gether it was much more neatly finished and lighter

than any I had seen in Hudson's Straits; but the Mar. 1847. natives here have not attained the same dexterity in managing them, as they cannot turn their canoes without assistance after being capsized.

On the 31st Ouligbuck, who had been absent all night, came home at 1 P.M. very faint from the effects of a severe wound he had received on the arm by falling on a large dagger which he usually carried. On cutting off his clothes I found that the dagger had passed completely through the right arm a couple of inches above the elbow joint.

In the evening Shimakuk, who is a conjuror, came in, and as Ouligbuck wished to try the effect of his charms on the injured part, I of course had The whole process consisted in no objections. putting some questions (the purport of which I could not learn) to the patient in a very loud voice, then muttering something in a very low tone, and stopping occasionally to give two or three puffs of the breath on the wounded arm. During these proceedings the men could with difficulty keep their gravity; nor could I blame them, for the scene was irresistibly ludicrous.

I observed that one of the conjuror's dogs was lame, or rather very weak in the legs, and on asking him the cause, he said that it arose from having eaten trout livers when young.

The latter part of the month of March was spent, by the majority of the party, in making preparations for our journey, over the ice and snow, to the north-

ward, it having been my intention to set out on the 1st April; but the accident to Ouligbuck prevented this, as I did not wish to leave him until I saw that his wound was in a fair way of healing. Ivitchuk, our intended companion, had not yet made his appearance.

On the 3rd April the thermometer rose above zero, for the first time since the 12th December.

As the aurora was seldom noticed after this date, I may here make a few remarks on this subject. It was often visible during the winter, and usually made its appearance first to the southward in the form of a faint yellow or straw-coloured arch, which gradually rose up towards the zenith. During our stay at Fort Hope I never witnessed a finer display of this strange phenomenon than I had done at York Factory, nor did it on any occasion affect the horizontal needle as I had seen it do during the previous winter there.

The Esquimaux, like the Indians, assert that the aurora produces a distinctly audible sound, and the generality of Orkneymen and Zetlanders maintain the same opinion, although for my own part I cannot say that I ever heard any sound from it. A fine display, particularly if the movements are rapid, is very often succeeded by stormy or snowy weather, but I have never been able to trace any coincidence between the direction of its motions, and that of the wind.

## CHAPTER VI.

d

t

h

r

ιt

t

e

е

n

Set out for the north-Equipment of the party-Snow-blindness -Musk-ox-Mode of killing it-Reach the coast near Point Hargrave-Ice rough along shore-Pass Cape Lady Pelly-Unfavourable weather—Slow progress—Put on short allowance -River Ki-ting-nu-yak-Pemmican placed en cache-Cape Weynton-Colvile Bay-High hill-Dogs giving way-Work increased - Snow-house-building - Point Beaufort - Point Siveright-Keith Bay-Cape Barclay-Another cache-Leave the coast and proceed across the land-River A-ma-took-Dogs knocked up-Lake Ballenden-Harrison islands-Party left to procure provisions-Proceed with two of the men-Cape Berens -Relative effects of an eastern and western aspect-Halkett Inlet-Reach Lord Mayor's Bay-Take formal possession of the country-Commence our return to winter quarters-Friendly interview with the natives-Obtain supplies of provisions from them-View of Pelly Bay-Trace the shore to the eastward-Travel by night-Explore the coast of Simpson's Peninsula-Arrive at Fort Hope-Occurrences during the absence of the exploring party-Character of the Esquimaux Ivitchuk.

EVERYTHING having been for some days in readiness for our contemplated journey, I only awaited the arrival of our Esquimaux ally Ivitchuk. He made his appearance on the 4th April in company

with his wife, his father and brother, and their wives. I could have well dispensed with the presence of the party, excepting the man who was to go with us, as there were many things to be attended to. It is strange that throughout the winter, with one or two exceptions, the visits of these people have happened on Sundays. Our intended travelling companion having received a coat from one, inexpressibles from another, leggings from a third, &c., was soon completely dressed "à la voyageur," not certainly to the improvement of the outer man, but much to his own satisfaction. Ouligbuck's arm being now in a fair way of recovery, there was no cause of detention.

The party, consisting, besides myself, of George Flett, John Corrigal, William Adamson, Ouligbuck's son, and Ivitchuk, started early on the morning of the 5th. We were accompanied by two sledges, each drawn by four dogs, on which our luggage and provisions were stowed. Our stores consisted of three bags of pemmican, seventy reindeer tongues, one half-hundred weight of flour, some tea, chocolate, and sugar, and a little alcohol and oil for fuel. At first the weather was far from favourable for travelling, as there was a gale of wind with snow, but about 8 A.M. the sky cleared up, and the day became as fine as could have been wished. sun shone forth with great brightness, surrounded by a halo of the most brilliant colours, with four parhelia that rivalled the sun himself. Our route

1

t

οt

ıt

m

10

ŗе

's of

s,

ge

 $\mathbf{of}$ 

s,

0-

el.

or

v,

ıy

ne ed

ur

te

Арт. 1847.

was the same as that followed in the boat last autumn; but although the snow was hard-packed and not rough, our sledges were too heavy to allow us to travel quickly. Numerous bands of deer crossed our path, and enlivened the scene at the same time that they kept up the spirit of our dogs. Our latitude at noon, by an observation of the sun, was 66° 42′ N., variation of the compass 64° W. Between 7 and 8 P.M., both dogs and men being somewhat fatigued with their day's work, we stopped on the east side of Christie Lake to build our snow hut, which our Esquimaux friend was so long in completing on account of the bad state of the snow for building, that it was 11 o'clock before we got into our blankets. The situation of our encampment was in latitude 66° 49′ 30" N., longitude 87° 20′ W.

6th. — We passed a comfortable night, and it was 6 o'clock in the morning before we were again on the march; three hours more brought us to the northern extremity of the lake, where we had left a bag of flour "en cache" the previous autumn. Two men who had accompanied us, for the purpose of taking the flour back to our winter quarters, returned from this place.

A little before noon we arrived at the snow hut of the two Esquimaux, Shimakuk and Kei-ik-too-oo, who, with their families, had been staying some time here angling trout. I had agreed with those people that they should build a large snow house

for our accommodation, having expected to reach them at the end of our first day's journey. In this we were disappointed; but, as the contracting party had prepared a fine roomy dwelling for us, they received the stipulated price—a clasp knife. At noon, when still on the lake, the latitude 66° 58′ 16″ N. was observed.

Kei-ik-too-oo having come with us for a short distance, I proposed that he should get his sledge and dogs and accompany us for two days; this, for a dagger as a consideration, he gladly agreed to do, and immediately went off at a great rate to bring up his team. Being quite light he soon overtook us, and was not long in getting a heavy load on. I soon saw the advantage of his iced runners over the iron ones, and determined to have ours done in the same way on the first opportunity; on this account we stopped sooner than we would otherwise have done, having travelled sixteen geographical miles. We found a number of old Esquimaux houses, one of which we prepared for our use by clearing out the snow that had drifted into it. Whilst the two Esquimaux were icing the sledges, the remainder of the men were cooking and preparing our bed; the latter being a very simple process, merely requiring the snow to be well smoothed, and one or two hairy deer-skins laid over it to prevent the heat of the body from thawing the snow. The weather was fair all day, and except in the morning when the thermometer was - 16°, it was rather warm for

walking. After we got into our lodgings a strong breeze sprung up with thick drift. Some of the party were slightly affected with snow-blindness.

ch

is

g

s,

è.

le

S-

ıd

a

ο,

ıp

ıd

nc

on

ne

ve

ie, Ve

of

ut

VO

of

he

ng

ry

he

as

he

for

7th. — The weather was gloomy and dark this morning, with the thermometer at + 5° when we started at half-past 3. Our sledges ran much easier since they had received a coating of ice on their runners, although they were not yet equal to Kei-iktoo-oo's. We followed the same route as that taken by the boat last autumn until 9 o'clock, when being two miles from the sea we struck across land towards Point Hargrave; at noon we were in latitude 67° 16′ 51″ N., variation of the compass 74° 30′ W. We found the snow much softer than it was on the lakes and river, and our progress was consequently much slower than in the first part of the day.

At 2 P.M. we arrived at a small lake, about four miles from Point Hargrave. As this was the only freshwater lake we were likely to meet with for some time, I determined to stop for the purpose of renewing the icing on the sledges, which had been a good deal broken by the irregularities of the road. Notwithstanding that we had gone only eighteen miles our dogs were very tired, and I began to fear that they would not hold out so well as was expected. Our Esquimaux friend was to leave us the next day, and as his sledge was light he expected to reach his house the same day. This is a favourite resort of the musk-ox as soon as the snow disappears. The mode of killing these animals is the same as that

described by Sir J. C. Ross as practised in Boothia Felix by the Esquimaux: being brought to bay with dogs, they are either shot with arrows or speared.

When we resumed our journey at 5 o'clock next morning, there was a strong breeze right ahead with thick drift, the temperature being + 6°. A walk of three miles brought us to the coast about a mile from Point Hargrave. There was a great deal of rough ice along the shore, which gave both men and dogs much hard work to drag the sledges over. It had now begun to snow, and the drift was so thick that we could not follow the smoothest route; we consequently advanced but slowly, taking four hours to gain five and a half miles, which brought us to Cape Lady Pelly.

Since leaving Fort Hope, I had measured every foot of the ground we had passed over with a line, but now the increased difficulty of the route made it requisite that all hands should be employed in dragging the sledges. One of our best dogs became quite useless, and although unharnessed would not walk, so that rather than lose the poor animal, we dragged him on the snow several miles before reaching our intended encampment.

After passing Cape Lady Pelly the coast turns rather more to the westward. The weather continued very unfavourable all day, there being much snow-drift; we however advanced seven miles farther, and at 4 P.M. built our night's lodgings on the ice, a few hundred yards from the shore. In an

ia

h

ĸŧ

h

k le

ρf

d

lt

k

re

'y

e,

it

n

ıe

οt

<sub>'</sub>e

าร

ı,

h

r-

n

ın

hour and a half we were comfortably housed. Find- Apr. 1847. ing that our day's journeys were much shorter than I had anticipated, our allowance of food for supper was somewhat reduced. The thermometer in the evening stood at + 11°. Our snow hut was situated in latitude 67° 35' N., longitude 87° 51' W. both by account.

After a sound night's rest we resumed our journey at 5 in the morning of the 9th. There was some snow falling, but the wind had decreased, and the temperature of the air was + 2°. Our course was N.W. by W. for three miles, when we came to a low point formed of shingle and mud, with some rocky rising grounds a few miles inland. point received the name of Swanston, after a friend. A short time before noon the sky cleared, and very satisfactory observations for latitude and variation of the compass were obtained, the former being 67° 40′ 53" N., the latter 71° 30′ W. The dog that had been unharnessed the day before had become still weaker, and as I did not wish to leave him to the mercy of the wolves, he was shot. We offered some of his flesh to the other dogs, but there was only one of them that would eat it.

Having walked fourteen miles, we arrived at a small river 70 yards wide, and, although it was only half-past three, we commenced building our snow house. We here found a number of stones which allowed us to place "en cache" half a bag of pemmican, some flour, shoes, &c., for our homeward journey.

The river, which is called Ki-ting-nu-yak, was frozen to the bottom, but in summer it is a favourable fishing station, both salmon and a small species of the white fish being found. I did not see any of the latter, but from the description given by the Esquimaux I have no doubt that they frequent this part of the coast.

The evening was beautifully clear, and the thermometer fell to — 16°.

10th.—There was a thick haze this morning with light variable airs of wind; temperature 6° below zero. By striking straight out from land for a mile or two, we got upon somewhat smoother ice, and consequently made more progress. We passed a number of hills, not of any great elevation however, and at noon we were opposite one named Wiachat, fully 500 feet high, and some miles from the coast. Here the latitude 67° 53' 24" was observed, and the coast turned off to the westward, forming a point which was named Cape Weynton. We now commenced crossing a bay 5 or 6 miles deep, and apparently 12 wide, which received the name of Colvile, in honour of the Deputy Governor of the Hudson's Bay Company. A mouse or lemming crossed our path, and the dogs, although they appeared to be scarcely able to put one foot before another, set off at full speed in chase, and before any one could interfere to save it, the poor little animal was quivering in the jaws of the foremost.

Being unable to reach the north side of Colvile

Bay, at 4 P.M. we took up our quarters on the ice in Apr. 1847. our usual snug lodgings, in latitude 68° 2' N., longitude 88° 21' W. A high hill bearing west of us, and distant eight miles, called Oo-me-we-yak by the natives, was named after the late John George M'Tavish, Esq., Chief Factor. Several of our dogs had become very weak-so much so that during the latter part of the day's journey they did little or nothing, thus giving us all much additional work. They also required much more food to keep them in good condition, than the dogs generally used in the fur countries. We only walked sixteen miles this day; and I may here remark that all the distances mentioned in this journal are given in geographical miles.

ŀt

h

w

le

d

a

r,

t,

t.

e

ıt

ρf

e

e'

e

e

Our usual mode of preparing lodgings for the night was as follows:—As soon as we had selected a spot for our snow house, our Esquimaux, assisted by one or more of the men, commenced cutting out When a sufficient number of blocks of snow. these had been raised, the builder commenced his work, his assistants supplying him with the material. A good roomy dwelling was thus raised in an hour, if the snow was in a good state for building. Whilst our principal mason was thus occupied, another of the party was busy erecting a kitchen, which, although our cooking was none of the most delicate or extensive, was still a necessary addition to our establishment, had it been only to thaw snow. As soon as the snow hut was

Apr. 1847. completed, our sledges were unloaded, and every thing eatable (including parchment skin and moose skin shoes, which had now become favourite articles with the dogs) taken inside. Our bed was next made, and by the time the snow was thawed or the water boiled, as the case might be, we were all ready for supper. When we used alcohol for fuel (as we usually did in stormy weather) no kitchen was required.

> On the following morning we started about the usual hour, and directing our course nearly north, a walk of five miles brought us to the opposite side of Colvile Bay, which terminated in a long point covered with boulders of granite and debris of limestone, and having a number of stone marks set up on it. To this point the name of Beaufort was given, in honour of the gallant officer who, with so much advantage to his country and to nautical science, presides over the hydrographical department of the Admiralty.

> Five miles farther we reached another low point called by the Esquimaux E-to-uke, but renamed by me Point Siveright. The coast, now turning slightly to the westward of north, continued in nearly a straight line during the rest of this day's march.

> We were now tracing the shores of a considerable bay, as the land after taking a sudden bend to the eastward followed a south-east direction as far as At 4 P.M. we stopped and built our snow visible.

hut; the day had been fine throughout, and the temperature in the evening was 16° below zero. The shores of the bay are very low, with the exception of a high bluff point bearing S.E. by E. 6½ miles (by trigonometrical measurement). The point was named Cape Barclay, in honour of the Secretary of the Hudson's Bay Company, and the bay was called after my much respected friend, George Keith, Esq., Chief-Factor.

Since passing Colvile Bay the coast had become much lower and more level, giving every indication of a lime-stone country. Being anxious to save our fuel as much as possible, we filled two small kettles and a bladder with snow and took them to bed with us, for the purpose of procuring water to drinka plan which was frequently adopted afterwards. Our dogs had now become most ravenous; although they received what was considered a fair allowance of provisions, everything that came in their way, such as shoes, leather mitts, and even a worsted belt, was eaten, much to the annoyance of the owners and to the merriment of the rest of the party. We enjoyed a cold supper of pemmican and water; -as we could afford a hot meal only once a day, we preferred taking it in the morning.

12th.—Being informed by our Esquimaux companion that, by crossing over land in a north-west direction to a large bay which he had formerly visited, we should shorten our distance considerably,

was ight we in

the

very

ose

arti-

was

rth,
ide
int
neup
vas

ith cal irt-

int
ed
ng
in
y's

ole he as

Apr. 1847. I determined on adopting the plan proposed. Our kettles of snow were found rather cool companions, but there was a little water formed. The bladder having been either leaky, or not properly tied, gave me and my next neighbour a partial cold bath. The morning was delightful, being clear and calm, with a temperature of -22°. We started at halfpast 5, and after having walked a short distance came to some loose pieces of granite and limestone, which afforded an opportunity, not to be lost, for making a deposit of provisions for our return journev.

After tracing the shores of the bay for three miles and a half further north to latitude 68° 18' N., longitude by account 88° 26' W., we left the coast and proceeded over land in a north-north-west di-Walking became more difficult, and the snow was too soft to support the sledges, the ice on the runners of which was now entirely worn off. A mile's walk brought us to a small river with high mud banks, and frozen to the bottom: it is named A-ma-took by the natives, and takes its rise from a lake of the same name about a day's journey west of us. We next passed between two elevations covered with limestone. I ascended that on the right-hand or to the east of us, it being the highest and having two columns of limestone, the one fourteen, the other nine feet high, at its western extremity. There were many places here denuded of snow, showing that the sun had already acDur

ns,

der

ave

ath.

lm,

alf-

nce

ne,

for

ur-

ree

N.,

ast

di-

the

on

off.

igh

ied

n a

est

ons

the

.est

ur-

ex-

led

ac-

quired great power. At noon we were in latitude Apr. 1847. 68° 22′ 19" N., variation of the compass 79° 35′ W. An hour after, we reached a small lake, where we halted on account of our dogs being quite knocked up, although we had only advanced twelve miles; I therefore ordered a hut to be built that we might afford the dogs time to recruit, and also have the sledge-runners put in order. We found the ice on the lake 4 feet 8 inches thick, but we were disappointed to find that there were no fish to be caught. We here enjoyed water ad libitum, a luxury that had been rather sparingly dealt out for the last few Ivitchuk drank as much as would have satisfied an ox. The thermometer in the evening was 9° below zero. A few tracks of foxes were here seen, but no signs of deer or musk-oxen. This part of the country appeared miserably barren in every respect.

On the morning of the 13th we commenced our march at 2.30 A.M.; the weather was fine with light airs from the north-west: thermometer -15°. At 5 o'clock we passed a small lake about a mile and a half long, and an hour afterwards reached another of considerable size. Tung-a-lik, as the lake is called by the Esquimaux, is 7 miles long due north and south, and varying in breadth from a mile to a mile and a half. Near its centre was a curious-looking island, about 7 feet high and 200 y ds in extent, covered with granite boulders and limestone. Its form is as nearly as possible that of a semicircle,

Apr. 1847. the concavity being towards the south. To this lake I gave the name of Ballenden, after a much valued friend. When near the north end of Ballenden Lake (over which we had travelled rapidly, the snow being both hard and smooth), we turned more to the west. At noon we arrived at a lake which was to be our resting place for the night, as, although small, it was said to contain both trout and salmon; but, after cutting through five feet of ice, we did not succeed in catching any, although we tempted them with a bait from a buffalo hide. In the afternoon the weather became very gloomy; a strong breeze sprang up accompanied by a thick haze, and the thermometer rose to — 11°. By meridian observation our latitude was 68° 36′ 58" N., variation of the compass 78° W., longitude by account 88° 49" W.

> 14th.—This morning was so stormy, with thick drift and snow, that we could not start so early as usual; it however became more moderate at 5 o'clock, and we were able to continue our route, although the guide seemed much puzzled to keep in the proper direction, there being nothing to serve as marks in this wilderness of snow.

> In the afternoon the weather again became worse, and the temperature fell to - 12°, which with a strong head wind made it sufficiently cold. I felt it probably more than the others, as I had to stop often to take bearings, and in consequence was once or twice nearly losing the party altogether. We trudged on manfully until 5 PM., when it cleared

Apr. 1847

up for two or three minutes, and we obtained a distant glimpse of some high islands in the bay for which we were bound, called Ak-koo-lee-gu-wiak by the natives. At half-past 5 we commenced building our snow house. This was far from pleasant work, as the wind was piercingly cold, and the fine particles of snow drift penetrated our clothes everywhere; we, however, enjoyed ourselves the more when we got under shelter and took our supper of the staple commodities, pemmican and water. Latitude 68° 51′ N., longitude 89° 16′ W.

15th.—It blew a complete storm all night, but we were as snug and comfortable, in our snow hive, as if we had been lodged in the best house in England. At 5.30 the wind moderated to a gale, but the drift was still so thick that it was impossible to see any distance before us, particularly when looking to windward, and that unfortunately was the direction in which we had to go. temperature was 21° below zero,—a temperature which, as all Arctic travellers know, feels much colder, when there is a breeze of wind, than one of -60° or -70° when the weather is calm. But there was the prospect of both food and fuel before us, for seals were said to abound in the bay and heather on the islands of Akkooleeguwiak. Such temptations were not to be resisted; so we muffled ourselves well up and set out. It was one of the worst days I had ever travelled in, and I could

this uch enthe

ore vas igh on;

not em oon eze

the
ion
the
'.
ick

as ck, he er in

se,
ng
oen
or

ed

not take the bearings of our route more than once or twice.

To make matters worse, one of our dogs, a fine lively little creature, that was a great favourite with us all, became unable to walk unharnessed, and the men having enough to do with the sledges, I dragged, carried, and coaxed it on for a few miles; but finding that some parts of my face were freezing, and that my companions were so far ahead as to be out of sight, I was reluctantly compelled to leave the poor animal to its fate.

After a most devious course of nearly twelve miles, we came to the shores of the bay. The banks were of mud and shingle, about sixty or seventy feet high, and so steep that it was some time before we could find a place by which to get down to the ice. directed our steps among much rough ice towards the highest of the group of islands named Coga-urga-wiak, apparently six miles distant, and encamped near its western end in a little well-sheltered bay. All the party, even the Esquimaux, had got severely frost-bitten in the face, but as it was not much more than skin deep, this gave us little concern. our house was nearly built, a search was commenced among the snow for heather, and we were so fortunate as to procure enough in an hour and a-half to cook us some pemmican and flour, in the form of a kind of soup or pottage.

We were all very glad to get into our blankets as

once

fine

ırite

sed, ges,

few

vere

far

om-

iles,

vere igh,

ould

We

ards

-ur-

ped bay.

rely

iore hen

iced

rtu-

f to

of a

s as

Apr. 1847.

soon as possible. The weather became somewhat finer in the evening, but it drifted as much as ever. The thermometer was —16°. Our latitude was 68° 53′ 44″ N., longitude 89° 55′ 30″ west. Notwithstanding that I carried my watch next my skin the cold stopped it, and I could not tell exactly the time of our arrival at the island, but I believed it was near 2 P.M.

On the 16th, a gale of wind from N.W. with thick drift, and the thermometer at -20°, would have prevented our travelling had I intended it; but as I purposed leaving some of the men and all the dogs here to recruit, I wished to find out the Esquimaux (who we knew were in the neighbourhood, as the recent foot tracks of two had been seen on the shore the day before), and obtain from them some seals' flesh and blubber for our use. Flett, Ivitchuk, and the interpreter were sent on this mission, but they returned in the evening unsuccessful. The drift was so thick in the bay that they could not see to any distance. In the meantime Corrigal and Adamson had been collecting fuel, and I being under the lee of the island obtained observations for latitude and variation of the compass, the former being 68° 53' 44" north as above, the latter 87° 40' west.

I prepared for an early start the next morning in company with Flett and Corrigal, for the purpose, if possible, of reaching Sir John Ross's most southerly discoveries, which could not now be distant more than two days' journey.

Арг. 1847.

The party that were to be left behind had orders to kill seals, (for which purpose Ivitchuk was furnished with a spear,) to trade provisions from the Esquimaux if they saw any, and, above all, to use as little of our present stock as possible. All that we could afford to take with us was four days' scanty allowance. I had for the last week carried my instruments, books, &c., in all about thirty-five pounds weight; and I now intended to do the same.

The morning of the 17th was stormy and cold (-22°), and we did not start until near 6 o'clock; when we had got well clear of the S.W. end of the island, we found the ice smooth, and the snow on it hard-packed. As the men had but a light load we travelled fast, our course being nearly N.W. towards the farthest visible land in that direction. walk of seventeen miles brought us, an hour before noon, to the shore near a high point formed of dark gray granite, which I named Cape Berens, after one of the Directors of the Company. situated in latitude 69° 4′ 12" N. by observation, and longitude 90° 35′ 48" W. by account. shore, which was steep and rocky, ran nearly in a straight line, and in the same direction that we had been already travelling. At 3 P.M. we came to two narrow points in a small bay, between which we built our snow-house. To these points I gave the name of "the Twins." Their latitude is 69° 13' 14" N., longitude 90° 55′ 30" W.

There being one or two hills at a short distance

from us, I ascended one of them to look for fuel, and to gain a view of our future route. I obtained neither of these objects, but fell in with some lead ore, specimens of which were brought away.

ers

ur-

the

ıse

nat

ys'

ied

ive

ne.

old

ck;

the

a it

we

rds

isk

our

ned

ens,

t is

on,

 $\Gamma$ he

n a

had

two

we

the

'N.,

nce

On arriving at the snow-hut I found it nearly completed, but so small that there was little prospect of a comfortable night's rest. Having but a very small quantity of alcohol for fuel, our supper was a cold one. Thermometer in the evening 19° below zero. Flett (one of Dease and Simpson's best men) showed symptoms of fatigue, at which I was much surprised, as, from what I had heard of him, I fancied he would have tired out any of the party.

18th.—My anticipations of passing an uncomfortable night were fully realized. It might be thought that, as our whole bedding consisted of one blanket, and a hairy deer-skin to put between us and the snow, there was reason enough for my not sleeping soundly; but this was not the case, as I often passed nights both before and after this with as little covering, but never found myself cold. We started at 3 A.M. The morning was fine but hazy, with a light air of wind from N.W. Thermometer -3°. The walking was still fair; and I may here remark, that wherever the land had an eastern exposure the ice was smooth, there being little or none of the former year forced up along the shore; whenever the coast was exposed to the west, the contrary was the case.

Our course was nearly that of the previous day,

Арг. 1847.

but a little more to the westward. After walking twelve miles we came to what proved to be the head of a deep inlet, the western shore of which we had been tracing, and which I named after John Halkett, Esq., one of the Directors of the Hudson's Bay Company, whose son (Lieut. P. A. Halkett, R.N.,) is the ingenious inventor of the portable air-boat, which ought to be the travelling companion of every explorer. Two reindeer were seen here.

As there could be no doubt that, if my longitude was correct, I must now be near the Lord Mayor's Bay of Sir John Ross, I decided on striking across land, as nearly north as possible, instead of following the coast. The men having had a short time to rest, we commenced a tiresome march over land, the snow being in some places both deep and soft. We crossed three small lakes, and at noon, when near the middle of another about four miles long, an excellent meridian observation of the sun gave latitude 69° 26′ 1″ N. When we had walked three miles more we came to another small lake; and here, as there was yet no appearance of the sea, I ordered my men to prepare our lodgings, whilst I went on alone to endeavour to discover the coast.

A walk of twenty minutes brought me to an inlet not more than a quarter of a mile wide. This I traced to the westward for upwards of a league, when my course was again obstructed by lund. There were some high rocks near at hand which I ascended, and from the summit I thought I could

distinguish rough ice in the desired direction. With Apr. 1847. renewed hopes I slid down a declivity, plunging among snow, scrambling over rocks, and through rough ice until I gained more level ground. It en directed my steps to some rising ground which I found to be close to the seashore. From the spot on which I now stood, as far as the eye could reach to the north-westward, lay a large extent of icecovered sea, studded with innumerable islands. Lord Mayor's Bay was before me, and the islands were those named by Sir John Ross the Sons of the Clergy of the Church of Scotland.

The isthmus which connects the land to the north with the continent is only one mile broad, and even in this short space there are three small ponds. From the great number of stone marks set up (the only ones that I saw on this part of the coast), I am led to infer that this is a deer-pass in the autumn, and consequently a favourite resort of the natives. Its latitude is 69° 31' N., longitude by account 91° 29′ 30" W. This latter differs only a mile or two from that of the same place as laid down by Sir James C. Ross, with whose name I distinguished the isthmus, calling the land to the northward Sir John Ross's Peninsula. After going down to the ice in Hardy Bay, and offering with a humble and grateful heart thanks to Him who had thus brought our journey so far to a successful termination, I began to retrace my steps towards my companions.

ead nad ett, Bay

ng

) is ich ex-

ude or's ross ow-

est, wor We

ıear exude

iles , as ered

t on

nlet is I

gue, ınd. ch I

ould

At a late hour I reached our snow hut, an excellent roomy one, in which we could lie in any position; no trifling comfort after a walk of more than forty miles over a rough road.

It was 7 o'clock the following morning before we The weather was pleasant, and the therstarted. mometer 12° below zero. Having taken possession of our discoveries with the usual formalities, we traced the inlet eastward, the shores of which were steep and rugged, in some places precipitous. When we had walked four miles the land on our left turned up to the northward, leaving an opening in that direction more than two miles wide, bounded on the south-east by one or more islands. This inlet I named after that celebrated navigator and discoverer Sir John Franklin, whose protracted absence in the Arctic Sea is at present exciting so much interest and anxiety throughout England. The most distant visible point was called Cape Thomas after a relative. The land on our right still trended to the east for two miles, and then turned to the south. After walking seven miles in this last direction, and passing two small bays and as many points, we stopped for the night. Here we were fairly puzzled about the proper route, there being so many inlets and small bays that it was impossible to tell which was the one we ought to follow. The day had become very warm, the thermometer rising as high as + 26° in the sun, and as we were now travelling south, we found the reflection from the snow much

more painful to the eyes than when proceeding north. The latitude of our snow house was 69° 22′ N., longitude 91° 3′ W., both by account. The thermometer—19° in the evening; cold water and pemmican for supper, and kettles of snow for bedfellows.

el-

si-

an

we

er-

on

we

ere

en

eft

in

ed

let

0-

ice

ch

ost

ter

to

th.

nd

we

ed

ets

 $^{\mathrm{ch}}$ 

e-

gh

ng

ch

The morning of the 20th was cold, but calm; thermometer —24°. We commenced our day's march at 2 h. 30 m. A.M., and in twenty minutes arrived at the head of the inlet where I hoped to find a passage. Seeing that it would be madness to trace all the indentations of this most irregular coast, (for had a couple of days' stormy weather ensued we should all have run the risk of starving,) I struck over land towards our snow hut of the 17th.

This was the most fatiguing and at the same time the most ludicrous march we had experienced. As our route lay across several ranges of hills, we had no sooner climbed up one side than we had to slide down the To descend was not always an easy matter, as there were often large stones in the way, past which we required to steer with great care, or if a collision was unavoidable, to manage so as not to Corrigal appeared to be an old injure ourselves. hand at this sort of work, and I had had some practice, but poor Flett, who had begun to suffer much from inflammation of the eyes, got many queer falls, and was once or twice placed in such situations with his head down hill, his heels up, and the strap of his bundle round his neck, that it would have been impossible for him to get up by his own unaided exertions.

After crossing a number of small lakes, we arrived at the steep shores of Halkett Inlet about 11 o'clock, having been eight hours in walking as many miles. We crossed the inlet, and as it had now begun to blow a fresh breeze we stopped at a small bay, well sheltered, to take some rest, and obtain a meridian observation of the sun. The latitude was 69° 16′ 44″ N., variation of the compass 76° 45′ W. We were so fortunate as to find here some heather by scraping away the snow, and we enjoyed the luxury of a cup of chocolate, which refreshed us very much.

We now resumed our march, and the walking being good and the day fine we made rapid progress, although somewhat detained by the lameness and blindness of Flett, who stumbled at every inequality of the ground, and received some severe falls. After advancing two miles we came opposite to a clear opening to the north-eastward, in which nothing but rough ice could be seen. This was evidently the termination of the continent in this direction. 4 P.M. we arrived at our snow hut in the small bay between the Twins. It was not my intention to remain here all night, but the lameness of our companion prevented us from continuing our journey. Whilst I went to search for fuel, Corrigal enlarged our snow house. I found a little fuel, with which we contrived to thaw as much snow as gave each of us nearly half-a-pint of water. remainder of our provisions, amounting to a few ounces of pemmican each, was fairly divided, and

having eaten part of this we betook ourselves to Apr. 1847 rest.

21st.—Having passed a far from pleasant night, and used the last of our alcohol to procure some water as a diluent for our not very pientiful breakfast, we started at a little before 2 A.M. There was a strong breeze from N.W. with thick drift occasionally, and a temperature of —20°, but the wind being on our backs it was rather an advantage than otherwise. We directed our course straight for the island on which we had left the rest of the party, and which could be seen at intervals when the snow drift cleared away.

Flett being still very lame, I desired Corrigal to remain in company with him, whilst I went on alone to order some provisions to be prepared by the time they came to the snow house. The ice being smooth, and the snow on its surface hard, I made rapid progress until within about five miles of our temporary home. Here I observed some strange looking figures on the ice, which the thickness of the weather prevented me from seeing distinctly. On a nearer approach I found that what had puzzled me was a number of Esquimaux spears, lances, &c. stuck on a heap of snow; and immediately afterwards four Esquimaux came from behind a mound of ice, holding up their hands to show that they were unarmed. The natives of this part of the coast bear a very bad character, and are much feared by their countrymen of Repulse Bay. I therefore was not quite sure what sort of reception I

red ck, es. to

ell pb-14″

ere apof h.

ing alind ity

lls.
a ing the At

all on of

our orel,

as he ew

 $\operatorname{nd}$ 

Apr. 1847. might meet with, as my men were not in sight and I was quite unarmed. But to anticipate evil is often the most likely way to cause it, so I went directly up, and saluted them with their usual term for peace (teyma), shaking hands with all after the fashion of our own country. They all shouted out Manig Tomig, which are the words mentioned by Sir John Ross as the form of salutation employed by the natives of Boothia Felix. A very animated conversation soon ensued, in which I bore but a very small share; but as I appeared to be a good listener, and put in a negative or affirmative every now and then when there appeared to be a necessity for saying something, we got on very well together.

> We were soon joined by an old woman who took upon herself the office of mistress of the ceremonies, and commenced with great volubility to give me the names of the men, which were as follows:—A-li-nea-yuk, Kag-vik, Tag-na-koo and Nu-li-a-yuk; the first being old, the second middle aged, and the two last young men of about twenty-five. They were all married, and were much more forward in their manners and dirty in their persons and dress, than our friends of Repulse Bay. They were very anxious for me to enter their huts, but this I thought it prudent to decline, and after much persuasion and promises of knives, needles, beads, &c. I prevailed on them to follow me to our snow house.

> A little more than an hour brought me to our encampment, where I found Adamson quite well but

all alone, Ivitchuk and the boy being out looking for seals. They had not met with any Esquimaux, and no animals of any kind had been killed, Ivitchuk standing so much in awe of his countrymen that he was afraid to stay out seal-hunting during the night, which is the only time that these animals are to be caught at that season of the year. I found that much more of our stock of provisions had been used than there was any occasion for—in fact, the appearance of the men shewed that they had been on full allowance.

About an hour after my arrival, Corrigal and Flett made their appearance, accompanied by the four Esquimaux that I had seen and a boy. A few trifling presents were made them, and they promised to return on the following day with oil, blubber, &c. to barter with us. It blew a gale all the evening, with the thermometer 21° below zero.

The morning of the 22d was fine with a temperature of -20°, but during the day it blew hard with drift. Our party kept in bed rather longer than usual, and we were visited by the Esquimaux before we had got up. They brought a quantity of seal's flesh, blood, and blubber, which I was about to purchase from them when the thermometer was reported as missing. I immediately shut the box containing the valuables, and intimated that they should receive nothing unless the thermometer was given up. After about ten minutes' delay one of the women brought in the lost article, saying, that the dogs had pulled

and ften ctly ace iion

ohn the onery

ner, and say-

ook ies, the ne-the two

vere heir han ous t it

and led

enbut

Apr. 1847. it down and carried it off, — a very probable story certainly; but having obtained what I wanted I cared little who might be the thief.

> A brisk traffic was soon commenced for oil, seals, blubber, flesh and blood, for which knives, files, beads, needles, &c. were given. We also obtained half a dozen dried salmon and a small piece of dried musk-ox flesh, both very old and mouldy. These Esquimaux were found to be much more difficult to deal with than our friends of Repulse Bay, being very forward and much addicted to stealing. They had undoubtedly had communication with the natives of Boothia Felix, as there were many of their weapons, and parts of their sledges formed of oak. I also observed some small pieces of mahogany among them. One of the strangers proved to be an uncle of Ivitchuk.

> It continued to blow hard in the evening with a temperature of -15°. Preparations were made for examining the shores of the bay in which, by Esquimaux report, we now were.

> This was another stormy and cold day 23d. until the afternoon, when it became fair. We were again visited by our neighbours, who brought us a further and very acceptable supply of seals' flesh and blood, and also two fine dogs to complete our teams, one or two of those we had being still very weak.

> When about to make a tour round the bay, I learnt from one of the natives that a complete view of its shores could be obtained from the sum-

Apr. 1847.

mit of the island on which we were. I found also that a chart which he made of the bay agreed very closely with one drawn by the natives of Repulse Bay, who had visited the place. The evening being beautifully clear, I took with me the Esquimaux, one of the men, and the interpreter to the highest point of the island, from which I obtained a distinct view of the whole bay, except a small portion immediately under the sun. The shores were high and regular in their outline, and being, in most places, to a certain extent denuded of snow, they were much more clearly seen than could have been expected. The bay appeared to extend 16 or 18 miles slightly to the east of south, and was about 11 miles wide near its head. Its surface was studded with a number of dark-coloured rocky islands. The highest of these was the one on which we were staying, and was found by measurement to be 730 feet above the level of the sea. It was called Helen Island, whilst the group to which it belonged was named after Benjamin Harrison, Esq. one of the Directors of the Hudson's Bay Company. The Esquimaux pointed out the direction in which two rivers near the head of the bay lay. These rivers, of which I took the bearings by compass, were said to be of no great size, and frozen to the bottom in winter. The bay was honoured with the name of Sir John H. Pelly, Bart., Governor of the Company.

The morning of the 24th was as beautiful as could be desired, with the thermometer at -15°. There

story ed I

eals, files, ined e of uldy.

d to nmuthere

their small the

ith a e for squi-

day
were
us a
and
ams,

ak. bay, olete umApr. 1847.

was a gentle air from the east, and the horizon being very clear, I again obtained a fine view of the bay.

Having abundance of blubber for dogs' meat and fuel, and as much seals' flesh and blood for ourselves as at half allowance would serve us for six or seven days, I determined to trace the shores of the land across which we had travelled on our outward journey.

For this purpose, both men and dogs being now much recruited, we started at 8 h. 30 m. A.M. and took a N. E. by E. course towards the eastern shore of the bay, which, having a western exposure, was much encumbered with rough ice. We had some trouble in getting over this, but found it more smooth along the shore, which trended due north. Finding that our sledges were too heavily laden, we left on the ice a quantity of our oil and blubber. Here we made a mistake in retaining the fresh fat of the seal, instead of that which had become somewhat rancid, as we found that, although the dogs ate the latter with avidity, they would scarcely taste the former. This Ivitchuk well knew, but he was too stupid to tell me of it at the time. One of our dogs that had done his work well since leaving Repulse Bay, had become so weak that he could scarcely walk. We endeavoured to coax him on, but unsuccessfully; it was therefore thought advisable to leave him where we had lightened our load, as he would have provisions for at least a fortnight, if not assisted by other animals, and before that time he would very likely be found by

Арг. 1847.

the Esquimaux. A meridian observation gave latitude 68° 56′ 46″ N., variation 78° 56′ W.

eing

oay.

and

es as lays,

cross

now

and hore

was

some

nore

orth.

, we ber.

h fat

me-

s ate

taste

was our

ving

ould

on,

ad-

our

st a

and d by As the sun had acquired too much power for travelling comfortably during the day-time, I stopped early so as to be able to continue our journey about midnight. Our snow hut was built near a small creek, in latitude 68° 58′ N., longitude 89° 42′ W. The coast had become low and flat, with a few fragments of lime-stone and granite boulders showing themselves occasionally above the snow. The thermometer exposed to the sun's rays rose to + 37°. A little snow fell in the evening.

On the morning of the 25th there was some more snow with a temperature of — 7°. We did not commence our march until some hours later than I had expected. The direction of the land continued nearly north for eight miles; it then turned off to the north-east, and continued so until we stopped at noon, in latitude by observation 69° 14′ 37″ N. longitude by account 89° 18′ 18″ W. The tracks of a large Polar bear and of some lemmings were noticed this day.

26th.—The morning was dark and cloudy when we started at 20 minutes after one. When just about to set out, we were joined by the poor dog we had left behind. He had grown into much better condition, although he was still unable to haul. I may here add that he afterwards quite recovered, and was the only one of our stock that I took to England with me.

Apr. 1847.

Our course for seven miles was east, and then turned off S. E. by S. forming a cape, which was named Chapman, after one of the Directors of the Hudson's Bay Company.

We continued walking on, in nearly a straight line, for 11 miles, when our dogs became tired, and we encamped an hour before noon, in latitude by observation 69° 5′ 35″ N., variation 81° 50′ W., longitude by account 88° 43′ W. At 11 P.M. we recommenced our march, the weather being beautiful, and the temperature —8°.

27th.—The coast trended in exactly the same direction as that we had passed during the latter part of the preceding day's journey; the walking was in general good, and our dogs were every day recovering their strength. A single rock grouse (tetrao rupestris) was seen, but so shy that we could not get a shot at it. Many traces of foxes, and the recent foot-marks of a large white bear, were also seen. We kept a sharp out-look for the latter, with the hopes of getting a few steaks out of him, but he did not show himself. There was a high wall of broken ice all along the shore here, which may be readily accounted for by the direction of the coast, which, by contracting the bay, is exposed to the pressure of the ice coming from the northward. Fortunate it was for us that we had got some oil and seals' blubber, for there was not a bit of anything in the shape of fuel to be seen along this barren shore. The weather having become too warm, about 11

A.M., we stopped in latitude, by observation, 68° 51' April 1847. N., longitude by account 88° 6' W.

then

was

the

ight

and e by

W.,

. we

eau-

e di-

part is in

ver-

trao

not

the

also

with it he

ll of

y be

oast, the

ard.

and

g in

ore.

t 11

The morning of the 28th was particularly fine, with a temperature of 15° below zero. For eight miles our course was the same as that of the day before, but the land now turned gradually to the southward, and finally to about a south-by-west direction. At noon the sun had become so warm, that we were compelled to encamp for the day. At three miles from where we had stopped, we passed a small bay, about 1½ mile wide, the only indentation of the coast we had seen since leaving Pelly Bay. Our latitude by meridian observation was 68° 32′ 40″ N., variation of the compass 70° 55′ W., and our longitude by account 88° 2′ W.

29th.—We resumed our march at a little after 11 p.m. on the 28th. The weather was calm, but cloudy, with the temperature — 3°. The line of coast now ran nearly south, and after a walk of five miles we came to a narrow point, extending two miles to the eastward. We then crossed a bay about  $1\frac{1}{2}$  mile wide, and arrived at another point of nearly the same dimensions, both formed of mud and shingle. These I named respectively after James and Robert Clouston, two intimate friends.

Four miles further brought us opposite to a small low island, half a mile from the shore, and at a short distance beyond this we came to a small bay upwards of a mile wide. A little before noon we stopped to build our snow hut. The day was now

April 1847.

warm, the thermometer having risen as high as  $+55^{\circ}$  in the sun, and  $+18^{\circ}$  in the shade. One of our best dogs got lamed by putting his foot into a crack in the ice. We saw the smoke of open water at no great distance, and heard the ice making a loud noise as it was driven along with the tide. There were numerous traces of foxes, and the tracks of a band of deer, with a wolverine in pursuit, were noticed. The latitude of our position was  $68^{\circ}$  15' N., variation  $75^{\circ}$  52' W., and longitude by account  $88^{\circ}$  5' 36'' W.

30th.—We started at half-past nine the previous night, with clear weather and a fresh breeze from west, which, with a temperature of — 8°, made our already frost-bitten faces smart severely. After a few miles' walk, we rounded a low spit of land, which had been hid from our view by the rough ice on our outward journey, and which I now named Point Anderson. Between this point and Cape Barclay, of which we now got sight, there is a narrow bay running up to the northward two or three miles.

We had a great quantity of rough ice to scramble over, which, however fatiguing, afforded some amusement, as the ridiculous positions in which we were sometimes placed gave abundant food for mirth to those who were disposed to look at every thing in the most favourable light.

About midnight the weather became very stormy, so much so indeed that we had great difficulty in

as

e of to a

ater

ıg a tide.

acks

vere

15'

bunt

ious

from

our

er a

and,

ı ice

med Cape

is a

o or

nble

ome

hich

for

very

rmy, y in April 1847.

keeping the proper course, which was now to the north west, for the purpose of picking up the pemmican, &c. which we had deposited on the shore of Keith Bay on the 12th. On reaching the west side of the bay at 3 A.M. I found that we were not more than a hundred yards from where our "cache" was placed, which we found quite safe. Ivitchuk and the boy having lagged behind, we removed a quantity of snow, and took possession of our old snow hut to wait for them. After staying for an hour we resumed our journey, thinking that our companions might have taken a shorter route across the bay; and this we found to be the case. It had been cold and stormy during the greater part of the night; but at 8 h. 30 m. A.M., when we encamped opposite Cape Beaufort, the weather had become beautiful.

The whole of the coast which we had traced during the last seven days, as far as Cape Barclay, was low and flat, with neither rock nor hill to interrupt the sameness of the landscape. It was named Simpson's Peninsula after Sir George Simpson, the able and enterprising Governor of the Hudson's Bay Company's territories, who projected and planned the expedition, and to whose zeal in the cause of discovery Arctic travellers have been so often and so much indebted.

During the remainder of our journey homewards, having followed as nearly as possible our outward route, we met with little of any interest. We reached

our encampment of the 9th of April on the 1st of May, and found our "cache" of provisions quite We had now an abundant stock of food, nor safe. were we sorry to exchange the seals' flesh and blood, on which we had been subsisting for eight days past, for permican and flour. It is true that during that time we had supped on a few dried salmon, which were so old and mouldy that the water in which they were boiled became quite green. Such, however, is the advantage of hard work and short commons, that we enjoyed that change of food as much as if it had been one of the greatest deli-Both the salmon, and the water in which they were cooked, were used to the last morsel and drop, although I firmly believe that a moderately well fed dog would not have tasted either.

132

We now saw numerous tracks of rein-deer, all proceeding in a N.E. direction towards Melville Peninsula. Early on the morning of the 3rd of May we arrived at the small lake near Point Hargrave, on which we had encamped on the 7th of April; much of the snow had disappeared from the ground in the neighbourhood, and the marmots had already cleared out the entrances to their burrows, and recommenced their life of activity for the summer season. Not an hour now passed without our seeing deer; but they were extremely shy, and the only benefit we received from them was the life and spirit their presence infused into our dogs.

The night of the 4th was very unpleasant, there

being much snow and drift, which prevented us from seeing the ridges of snow which occurred frequently on our path, and which being very hard and slippery, caused us many falls. At half-past 1 on the morning of the 5th we reached some old Esquimaux dwellings on the border of Christie Lake, about fifteen miles from Fort Hope, in one of which we took up our temporary abode. At 2 P.M. on the same day we were again on the march, and arrived at our home at 8 h. 30 m. P.M. all well, but so black and scarred on the face from the combined effects of oil, smoke, and frost bites, that our friends would not believe but that some serious accident from the explosion of gunpowder had happened to us. Thus successfully terminated a journey little short of 600 English miles, the longest, I believe, ever made on foot along the Arctic coast.

During our absence every thing had gone on prosperously at winter quarters. The people had been all in good health, and the wound in Ouligbuck's arm had healed up, but the limb had not yet acquired much strength. When I set out on the 5th of April there was but a very small quantity of venison in store, so that I was afraid that Folster (the man left in charge) would be forced to use pemmican, which substantial article I wished to save as much as possible for future contingencies. Fortunately the Esquimaux brought a little venison to barter, which, with an occasional deer killed by

of ite ior od, iys

ng
on,
in
ch,
ort

eliich ind ely

all
ille
Iay
ive,
ril;
and

ady and mer seethe

ere

the hunters, kept the party in food; although the store at one time was so empty, that they were compelled to have a dinner of tongues, which (except in case of necessity) were to be kept for journeys. As the weather in the latter part of April became stormy, and the deer numerous, the hunters were more successful, and there was no further scarcity. Ouligbuck had, notwithstanding the wound in his arm, killed four deer, and sixteen more had been shot by Nibitabo and some others of the party; so that the meat store was well stocked when I arrived: and well that it was so, for we were as ravenous as wolves, and I believe ate more than would have been good for us had our food been anything but venison, which is so digestible that a person may eat almost any quantity without feeling any bad effects from it.

May commenced with a beautiful day, the thermometer being above zero, and continuing so throughout. This was the only day for many months past that the negative scale of the thermometer had not been registered. On the 3rd snowbirds were seen, and marmots had some time before emerged from their winter quarters.

The Esquimaux, with the exception of one or two families, had built their snow huts within a quarter of a mile of our house, where they had been living for more than a week. They had almost all behaved well, and were commended accordingly. They had not yet commenced seal hunting, but the

ere

ept

ys.

me

ere

ity.

his

een

so ed ;

as ave

but

nay oad

er-

SO

ths

ıad

ere ged

or 18

en

all ly.

but

May 1847.

were to do so as soon as the seals came up on the ice; in the meantime they were catching deer in snow traps made by digging holes in the snow, and covering them with thin slabs of the same material. Wolves are often taken in a similar manner; but for them the hole requires to be not less than eight or nine feet deep, and after it is covered with a thin plate of hard snow (on the centre of which a bait is laid), a wall is built round it, over which it is necessary for the wolf to leap, before he can reach the bait. He does so, and falls to the bottom of the pit, which is too narrow to give him room to make a spring to the top.

I may now say a few words about our travelling companion Ivitchuk, who had behaved well throughout the journey. We found him always willing and obedient, and generally lively and cheerful except when very tired, which was frequently the case, as he had not been accustomed to travel so many days consecutively. He accommodated himself easily to our manners and customs in every respect, living as we did, though he would swallow a piece of seal's blubber now and then as a delicacy. What surprised me most was, that he was by no means a very great eater, being often satisfied with as little as any of the party. Tea and chocolate were favorite beverages with him, and he had learned to smoke his pipe as regularly as if he had been accustomed to it all his life. He picked up a few words of English, which he made use of whenever he thought

they were applicable, and was very anxious to be taught to read and write. As he, like the rest of the party, was much thinner than when he commenced the journey, he had made up his mind to do nothing during the remainder of the spring but eat, drink, and sleep, a determination to which I believe he most strictly adhered. It was with no small pride that he received a gun and some ammunition, as a reward for his services; and a few presents to his wife, one of the best looking of the fair sex of Repulse Bay, made the pair quite happy, although it was said that the lady had not behaved very well to her liege lord during his absence, having taken unto herself another husband named Ou-plik; but probably the good man knew nothing, or cared little, about it.

Part of the men were now every day occupied in scraping among the snow for moss and heather, of which a sufficient quantity was procured to keep the kettle boiling.

On Sunday the 9th divine service was read, and thanks offered to the Almighty for having guided us in safety threugh the late journey. Many Esquimaux were present, who conducted themselves with propriety.

## CHAPTER VII.

Preparations for exploring the coast of Melville Peninsula—Outfit -Leave Fort Hope-Pass over numerous lakes -Guide at fault -Dease Peninsula-Arrive at the sea-Fatigue party sent back to Fort Hope—Barrier of ice—Lefroy Bay—Large island named after the Prince of Wales-Detained by stormy weather-Short allowance-Cape Lady Simpson-Selkirk Bay-Snow kneedeep-Capes Finlayson and Sibbald-Deer shot-A cooking seene - Favourite native relish - Again stopped by stormy weather - Cape M'Loughlin - Two men left to hunt and fish - Cape Richardson-Chain of islands-Garry Bay-Prince Albert range of hills - Cape Arrowsmith - Coast much indented-Baker Bay-Provisions fail-Proceed with one man-Cape Crozier—Parry Bay—Cape Ellice, the farthest point seen—Take possession-Commence our return-No provisions procured by the men left behind—Short commons—Flock of cranes—Snowblindness - Arrive at Repulse Bay.

On the 12th of May preparations were commenced for a journey along the west side of Melville Peninsula. In expectation of falling in with much rough ice, I determined on taking dogs only for the first three days of the journey. The party was to consist of Corrigal (our snow-house builder), Folster, Ma-

to be st of com-

d to but be-

mall tion, ts to

ex of ough well

aken but ared

d in r, of keep

and ided qui-

theson, and Mineau, with Ouligbuck as deer-hunter and interpreter. A fatigue party of two men, and an Esquimaux with a sledge and good team of dogs, were to accompany us for three days, which I supposed would be the time required to reach the coast.

Our provisions for the journey were two bags of permican, each 90 lbs., 70 reindeer tongues weighing nearly 30 lbs., 36 lbs. flour, and a little tea, chocolate, and sugar. We took also a gallon and a half of alcohol and a small quantity of oil.

Leaving George Flett in charge at Fort Hope, we started at 10 p.m. on the 13th of May, and directed our course towards a chain of lakes in nearly a due north direction. Although the snow was soft, and we had some rather steep rising grounds to pass over, we made good progress, and after crossing six small lakes we came to some high table-land, on which the snow was very deep, and in which the sledge sank very much. A walk of four miles brought us to another lake of considerable size. A little after 6 A.M. on the 14th, we found some snow huts that had been inhabited during part of the winter by the Esquimaux Ecouchi, and soon had one of them cleared out for the accommodation of the party.

Although we had not travelled much more than twenty miles, Ouligbuck was so fatigued that I determined to send him back with those who were to return to Repulse Bay. We saw no game and only very few tracks of deer. The weather was so cloudy

that no meridian observation of the sun could be obtained. Our latitude was 66° 52′ N., and longitude 86° 46′ W., both by account.

We resumed our march at 9 P.M. on the 14th, the night being calm, with a little snow falling. A brisk walk of two miles to the N.W. brought us to the end of the lake, when we followed the bed of a small stream to the northward for five miles. Two narrow lakes were next traversed, when our guide, who appeared to know little about the proper route, led us to the N.W.; and after crossing five lakelets, and as many short portages, at half-past 6 A.M. we came to a body of water about the size of that near which we had encamped the day before. Here we stopped for the day. The ice on this lake was six feet thick, and gave the men much trouble to cut through it. There was very little fuel to be found; we were therefore obliged to burn part of the small quantity of oil we had taken with us. By a meridian observation our latitude was 67° 5′ 3" N., variation of the compass 53° 30' W., and longitude by account 87° 8′ 54" W. The west side of the creek, and also of the lakes which we passed over this day, was steep and rocky, although not high; the east sides were more sloping.

It was near 10 o'clock at night when we commenced our journey. After an hour's walk we came to the north end of the lake, but our young Esquimaux never having been here before (which was rather surprising, as his usual winter home was not

inter and logs,

supoast. gs of eightea,

and

, we cted due and

pass six on the

A now the had

than
dee to
only

more than ten miles distant), was quite at a loss what direction to take. It would have been quite easy for me to have made a straight course by compass, but by doing so we were very likely to get among ground so uneven, as to be impassable to the dogs and sledge. We now turned to the east of north, and after crossing a number of small lakes, arrived at the sea (which here formed a deep inlet) at a few minutes before midnight. Proceeding down the inlet, which for a couple of leagues was not more than half a mile wide, with steep rocky shores (in some places precipitous), we came to rough ice, and found that there were apparently two openings leading to the northward. I chose the one to the left, but we had not gone more than a mile-and-ahalf, when we found that we were in an arm of the inlet, and that the land to the north of us, which I had supposed to be an island, was joined to the mainland by an isthmus not more than 50 yards wide. This peninsula I named after P. W. Dease, Esq., the able leader, in conjunction with T. Simpson, of the expeditions which explored so large a portion of the Arctic shores in 1837, 1838, and 1839.

Retracing our steps, we now followed the opening to the right, in which there were great quantities of rough ice, over which we advanced but slowly. The inlet (to which I had given the name of Cameron, after a friend), soon became broader and the ice less rough. At 7 A.M. on the 16th we arrived at the Cape, which last autumn had been

what

easy

pass,

mong

dogs

iorth.

rived

at a

down

s not

hores h ice,

nings

o the

nd-a-

of the

vhich

o the

yards

ease, Simp-

a por-

839.

open-

quanl but

ne of r and

h we

been

May 1847.

named after the late Thomas Simpson, whose agreeable duty it would have been, had he survived, to accomplish the survey which I was now endeavouring to bring to a successful termination. The shores here were very barren, there being little or no vegetation to be seen, except small patches in the crevices of the rocks. In a small lake near our encampment, from which we obtained water, the ice was found to be five feet thick. A sufficient quantity of fuel was gathered to boil our kettle, and we hares were shot by Corrigal. We here made a "cache" of some penmican, flour, &c. for our return journey. Our snow hut was built on the south side of the cape, under shelter of rocks, near which there were two small islands.

The sledge was to be sent back to Repulse Bay from this place, and with it Ouligbuck, who from his inability to walk would have been an incumbrance to us. The weather was so cloudy that no observation could be obtained. Our latitude by account was 67° 22′ (which I afterwards found by observation to be nearly three miles too far north), longitude 87° 3′ W. The whole of these three days' journeys had been measured with a well stretched line, but this we could not expect to carry on further, as each person would have enough to do with his load.

Bidding adieu to our companions who were to return to Fort Hope, we commenced our journey at half-past 8 P.M., each of my men being laden

with about 70 lbs., whilst I carried my instruments, books, and some other articles, weighing altogether 40 lbs. This was but a light burden for me, but as I had to examine different objects on the route, and also to lead the way, I found it quite enough.

As soon as we had fairly rounded Cape T. Simpson, the coast turned to the eastward, and became indented with narrow but deep inlets, all of which were packed full of rough ice. Walking became At one moment we sank nearly most difficult. waist-deep in snow, at another we were up to our knees in salt water, and then again on a piece of ice so slippery that, with our wet and frozen shoes, it was impossible to keep from falling. Sometimes we had to crawl out of a hole on all fours like some strangelooking quadrupeds; at other times falling backwards we were so hampered by the weight of our loads, that it was impossible to rise without throwing them off, or being assisted by one of our companions. We therefore found it better to follow the shores of the inlets than to cross them, although by doing so we had double the distance to go over. Numerous traces of hares were seen, but we could not afford to lose time in following them.

After passing four inlets having some small islands lying outside of them, we came to a rocky point rather higher than any we had yet met with on this side of the bay. The coast to the eastward of Point Cowie (so named after an old friend) became more level, and instead of granite, was covered with

mud, shingle, and fragments of limestone. At half-past 3 A.M., all of us being sufficiently tired with our night's work, we built our snow hut and a small kitchen for cooking. This was our usual practice when we had found, or were likely to find, fuel. In the present instance, we had the good fortune to collect enough to boil a kettle of chocolate, and we consequently enjoyed an excellent supper, if I may so term a meal taken about six in the morning.

The weather had been fine until midnight, when it began to snow and drift, with a strong breeze from the north. Thermometer + 13°. At noon the sky was too much overcast to obtain an observation. Our latitude was 67°24′20″ N., longitude 86°37′ W. both by account.

When we resumed our journey, at 7 o'clock in the evening of the 17th, there was still a strong breeze from N. N. W. with snow drift, the temperature being + 18°. Our snow hut of the previous day wo now found to be on the shore of a large bay, the most distant point of which bore nearly due north. To follow the coast would have cost us a great deal of additional walking; I therefore determined to attempt the traverse of the bay towards the point above referred to. All along the coast there was a belt of rough ice about two miles broad, over which we were forced to pass before reaching some that appeared smoother outside. To cross this barrier occupied us more than two hours, and gave us more

hents, ether , but coute, igh.

Simpcame which came learly

of ice t was e had ange-

wards loads, them nions. res of

erous afford

small rocky with ard of came with

violent exercise than all the remainder of the day's journey. It was half-past 3 A.M. when we arrived at the north point of the bay, which was low and level, with some hills a few hundred feet high, three or four miles inland. We had passed two small rocky islands to seaward in the first part of the night, and there was another close to a bluff point on the south side of the bay. To this cape I gave the name of Watt. The bay was called after Lieut. (now Captain) Lefroy of the Royal Artillery, whose name is well known to the scientific world, and of whose kindness in aiding me in my astronomical studies I retain a most grateful remembrance.

We crossed over to Cape W. Mactavish (so named after William Mactavish, Esquire, chief trader, an intimate friend, to whom I am much indebted for assisting me in fitting out the expedition,) and stopped about three miles beyond it. Here we built our snow hut, which was found by meridian observation to be in latitude 67° 42′ 22" N.; the variation of the compass 80° 35' W., and the longitude by account 86° 30' W. Directly opposite our encampment, and extending for about seventeen miles to the northward of it, there was a large island of table land, with not a single rock in situ to be seen on it. Its southern extremity bore nearly west (true) from us, and the strait which separated it from the mainland was not more than a mile and a half wide. This island was honoured

with the name of His Royal Highness the Prince of Wales, and a smaller one to the south of it was named after Colonel Sabine.

lay's

ived

and

igh,

two

rt of

bluff'

cape

ılled

oyal

htific

n my

ıem∍

med

, an

for

and

we

dian

the

ngi-

our

teen

land

situ

bore

hich

an a

ıred

Not a single living animal had been seen all day, but some traces of deer proceeding northward were noticed. We were again fortunate enough to find a little fuel.

Our route on the following night was nearly straight in a N.N.E. direction. The snow was very soft and deep in many places. A few hundred yards from the beach there were steep banks covered with shingle and small boulders of granite, where we usually found the snow less deep, and walking consequently better. After travelling nine miles we came to a considerable creek, about twenty yards wide, in which a deep channel had been worn among the mud and shingle. Near it there were numerous Esquimaux marks set up, and circular tent sites, but all of old date. We continued our march twelve miles further, and at 8 A.M. arrived at another creek somewhat larger than the last, and with higher banks. Here there were also many Esquimaux marks, and I afterwards learned that some parties had resorted hither from Repulse Bay, for the purpose of catching salmon, trout, &c. About an hour before reaching this place we crossed a long and curiously shaped point, which I named Point Hamilton after a near relative. formed by it was called Erlandson.

One of the men, although an able active fellow,

not being used to this sort of exercise, was much fatigued; and as the weather looked threatening, I ordered our snow-house to be built—the more readily as there was fuel to be found. In little more than a hour and a half we were comfortably housed, and not long afterwards we had taken our usual morning meal of pemmican seasoned with a handful of flour, those forming, when boiled together, a very nourishing and not unpalatable dish. The temperature all night had been 22° above zero, being too warm for walking pleasantly; and the men, having had to exert themselves much, were glad to get to rest as soon as possible, whilst I remained up to obtain a meridian observation of the sun. This gave latitude 67° 58′ 49" N. longitude by account was 85° 59′ 36" W. The sun was too much obscured by clouds to obtain the variation. We here deposited some penmican and a little flour for our return journey.

When we started at 8 h. 30 m. p.m. on the 19th it blew a gale of wind from S.S.E. with much drift and snow, the temperature being only 4° below the freezing point. Fortunately the wind was on our backs; but the drift was so thick that we were obliged to follow every turn of the coast, and we could not see more than twenty yards before us. When we had travelled six miles we came to a bay a mile and a half wide, on the north shore of which there were two strangely shaped rocks of granite, having the appearance of an old ruin or portion of

a fortress. They were of a square form, each about twenty-five feet high and nearly as much in extent.

uch

g, I

ore

ittle

ably

our

th a

oge-

lish.

ero,

the

vere

st I

n of

Our

sun

the

and

19th

drift

the

our

vere

we

us.

bay

aich

iite,

n of

Our course now lay due north; but we had not gone more than twelve miles altogether, when the weather became so unpleasant that we were glad to get under shelter, and before we did so, every part of our clothes was penetrated with snow drift. We could obtain no fuel here.

The weather continued so stormy that we were unable to leave our snow-hut until a quarter past 8 P.M. on the 21st. During our detention, finding that our provisions would run short if the walking continued as difficult as it had been, we took only one not overabundant meal during the twenty-four There was still some snow falling, so that I could not take the proper bearings of the land along which we passed. The land, after we had proceeded N.E. for a few miles, turned to the southward of east, forming a bay eight miles wide, which, as it was full of rough ice, we were under the necessity of coasting. This bay was called after the Rt Hon. the Earl of Selkirk, and the cape forming its western boundary was named after the amiable lady of our much respected governor, Sir George Simpson.

The snow was in many places so soft and deep that we sank above the knee at every step, which made our night's murch fatiguing in the extreme. On the N.E. side of Selkirk Bay, which is steep and rocky, there was a deep indentation or inlet,

into which two small creeks emptied themselves. The land for five miles had a N.W. trending, and again turned up to the eastward of N., forming a high rugged headland, which was named Cape Finlayson, after Duncan Finlayson, Esq., Chief Factor. At three miles from Cape Finlayson we vassed Point Barnston, and about four miles beyond this we came to another rocky point, which received the name of Cape Sibbald. The night had now become very disagreeable, with a heavy fall of snow; we persevered notwithstanding, partly crossing and partly coasting a bay heaped with rough ice, and encamped on what I supposed was its northern extremity, but which afterwards turned out to be an island, and to which I gave the name of Glen. bay we had just passed was called after William G. Smith, Esq., Assistant Secretary to the Hudson's Bay Company.

The snow not being in a good state for building, we were rather longer than usual in getting housed. There was no fuel to be found, so we followed our old plan, and took a kettle or two of snow to bed with us. The temperature was very high for the season, being only 5° below the freezing point.

When we started at a quarter-past 11 on the 22nd, the night was beautifully clear and calm, with the thermometer at 13° below zero. After a three hours' walk we arrived at the north point of a bay, three and a half miles wide, across which we had come. To the bay I gave the name of Fraser, and

to the point that of Corcoran, after two intimate friends, chief traders of the Company.

We had not advanced many miles farther, when some deer were noticed at no great distance, feeding on the banks of a stream. Being desirous of procuring some venison if possible, I sent Corrigal (who, with other good qualities, was a very fair shot) after them, and he was fortunate enough to shoot a fine buck. But the buck, though wounded, could still run too fast to be overtaken, and the sportsman was just about to give up the chase when I joined him, and we continued the pursuit together. The deer, having got a considerable way in advance, had lain down, but rose up before we could get within good shooting distance, and was trotting off at a great pace, when, by way of giving him a parting salute, I fired, and very luckily sent a ball through his head, which dropped him. His horns were already about a foot long, and the venison was in fine order for the season of the year.

I immediately returned to the men, who had been busily employed collecting fuel, of which great quantities grew along the borders of the creek, and sent two of them to assist in skinning and cutting up the deer, whilst I and the other men continued to gather heather, as we now anticipated great doings in the kitchen. We placed the greater part of our venison "en cache," but kept the head, blood, leg bones, &c., for present use; and being deter-

ives. and ng a

Cape Chief we vond

now now; now; and

and

h exe an The m G.

ding, used.

son's

l our bed r the

with three bay,

had and

mined to lose nothing, the stomach was partially cleaned by rubbing it with snow, and then cut up and boiled, which thus made a very pleasant soup, there being enough of the vegetable contents of the paunch to give it a fine green colour, although I must confess that, to my taste, this did not add to the flavour. Having discussed this mess, a second kettle full was prepared, composed of the blood, brains, and some scraps of the meat, which completed our supper.

It is well known that both Esquimaux and Indians are very fond of the contents of the paunch of the rein-deer, particularly in the spring, when the vegetable substances on which the animal feeds are said to be sweeter tasted. I have often seen our hunter, Nibitabo, when he had shot a deer, cut open the stomach, and sup the contents with as much relish as a London alderman would a plate of turtle soup.

The position of our snow-house was in latitude 68° 33′ 26″ N., longitude 85° 20′ 30″ W., both by account.

The weather was so stormy during the 23rd that we could not continue our journey. The thermometer rose as high as  $+39^{\circ}$  in the shade, and the melting of the snow having wet the heather, we were obliged to have recourse to alcohol. Three or four snow buntings and traces of partridges (tetrao rupestris) were seen.

On the 24th it still blew a gale of wind from

the east, but there being a partial thaw by the high temperature, there was no drift, and much of the ground was entirely cleared of snow.

ally

up up,

the ch I

add

ond

od,

bm-

ans

the

ge-

said

ter,

the

lish

up.

ude by

hat

no-

the

ere

our

rao

om

In the evening the weather became more moderate, and the thermometer fell to 5° below the freezing point. We started at a few minutes after 10 o'clock, our course being slightly to the east of north. travelling was still very fatiguing, as we were frequently forced to pass over the rocks, or to walk along the steep drift banks, in order to avoid the rough ice which had been heaped up against the shore. We passed a number of small bays and points, and when we had advanced fifteen miles, came to a high cape, which forms the N.W. promontory of a bay five miles in extent. To the cape I gave the name of M'Loughlin, after the gentleman who has been for many years in charge of the Columbia department, and the bay was called after my much valued friend Nicol Finlayson, Esq., Chief After passing Cape M'Loughlin we turned to the eastward, toward the head of the bay, and stopped at 7 A.M. near the mouth of a creek, where we took up our quarters for the day.

There was not so much fuel to be found as at our last encampment, but we gathered enough to boil our kettle. Some bands of deer and a few partridges were observed, but we did not waste time in endeavouring to get a shot at them. Since leaving Fort Hope not a day had passed without more or less snow falling, which made the travelling much

more difficult than I expected, and our progress consequently so much slower, that, notwithstanding the addition I had made to our stock of provisions, there was some danger of our still running short. I therefore decided on leaving two of the men here to fish and shoot, whilst I went forward with the others.

There was a little snow falling when, along with Corrigal and Matheson, I set out at 10 p.m. on the 25th. The night was mild (6° below freezing) with a light wind from the east. A walk of two miles brought us to a head land, which formed the north side of Finlayson Bay, and which extended seven miles in a W.N.W. direction. To this cape the name of Richardson was given, after the distinguished naturalist, who, having already exposed himself to many dangers and privations in the cause of science, is now about to incur similar hardships in the cause of humanity and friendship, by searching for Sir John Franklin and his gallant party, whose situation, it is too much to be feared, is a critical one.

At the place where we crossed Cape Richardson it was not more than a mile wide, and we found ourselves in a large bay, thickly studded with high and rugged islands. A chain of these islands, which lay outside of us, and to which I gave the name of Pomona, (after the largest island of the Orcadian group,) had effectually served as a barrier to the ice from seaward, and had thus made the

walking much smoother than we had hoped to find it. As we advanced there were many tracks of polar bears, and also those of a wolverine, that appeared to follow them very closely, expecting no doubt to appropriate some portion of whatever prey they might catch. A flock of long-tailed ducks passed us, flying to the westward, towards some open water, the vapour exhaled from which appeared in that direction.

As we approached the north side of the bay, which was named after Nicholas Garry, Esq., of the Hudson's Bay Company, there were so many islands that I was much at a loss what direction to Under these circumstances we encamped at 6 A.M. on a high island, about two miles in diameter, from which a good view could be obtained. Garry Bay is the most strangely shaped, and the most irregular in its outline, of any we had yet seen. It presented three long, narrow, and high points of land, and had four inlets. The largest and most southerly of these points was called after Lieut. Halkett, R.N., and the most northerly of the inlets received the name of Black Inlet. As no fuel could be obtained here, we were reduced to the necessity of using some more of our alcohol, of which but a small quantity now remained. The men were soon asleep under our single blanket, (for this was all the covering we had for the party,) whilst I remained awake for the purpose of obtaining an observation of the sun at noon. This gave latitude 68° 59′ 15"

ress ling

ort. iere the

vith the vith

iles orth ven the

tinsed iuse

nips ling lose

cri-

son und igh

ids, the the

rier the

N., variation of the compass 88° 26′ W., our longitude by account being 84° 48 W.

All the way between Lefroy and Garry Bays there is a range of hills, from 500 to 800 feet high, about five miles from the coast, which was distinguished by the name of His Royal Highness Prince Albert, consort of our beloved Sovereign.

The weather was beautiful all day, and was equally fine when we commenced our march at half-past nine at night. Our route lay somewhat to the west of north, between two lofty islands, the smaller of which received the name of Gladman, and the larger and most northerly I designated Honeyman, after a brother. Seven miles from our encampment we passed a bluff and precipitous point, the northern extremity of Garry Bay, to which the name of Cape Arrowsmith was given, in honour of John Arrowsmith, Esq., the talented hydrographer to Her Majesty.

The land was now completely serrated with narrow points and inlets, along which we were able to make nearly a straight course, as the force of the ice from the westward had been much broken by ridges of rocks that lay outside of us. To four of these inlets I gave the names of M'Kenzie, Whiffen, Bunn, and Hopkins, after much esteemed friends.

Towards the end of our night's journey the coast turned nearly due north, and when we had advanced seven leagues we encamped on Cape Miles, —so named after Robert Miles, Esq., Chief Factor,—

at 7 A.M. on the 27th. As the morning was exceedingly fine, we thought there was no necessity for building a snow-house, an omission which we regretted in the afternoon, when a heavy fall of snow took place.

By a good meridian observation of the sun, the latitude 69° 19′ 39″ N., and the variation of the compass 92° 20′ west, were obtained, the longitude by account being 85° 4′ W. The latter is evidently erroneous, as I had neither chronometer nor watch that I could place dependence upon, and the compasses were much affected by local attraction.

Our provisions being now nearly all used, I could advance only half a night's journey further to the northward, and return the following morning to our present quarters. Leaving one of the men, I set out with the other at half-past 9 p.m., the snow falling fast; and although we had little or nothing to carry, the travelling was very fatiguing as we crossed Baker Bay-so named in memory of a much valued friend—at the north side of which we arrived after a walk of four miles. It now snowed so thick that we could not see farther than fifty yards round us, and we were consequently obliged to follow the windings of the shore, which, when we had traced it six miles beyond Baker Bay, turned sharp to the eastward; but the weather continuing thick, I could not see how far it preserved this trending. waiting here nearly an hour, the sky cleared up for a few minutes at 4 A.M., which enabled me to dis-

ngi-

nere out hed

ert,

was ialfthe iller

the nan,

nent rthe of

ohn to

nare to the

by r of fen,

s. past ad-

les,

cover that we were on the south shore of a considerable bay, and I could also obtain a distinct view of the coast line for nearly twelve miles beyond it.

To the most distant visible point (latitude 69° 42′ N., longitude 85° 8′ W.,) I gave the name of Cape Ellice, after Edward Ellice, Esq. M.P., one of the Directors of the Company; the bay to the northward, and the headland on which we stood, were respectively named after the distinguished navigators Sir Edward Parry and Captain Crozier.

Finding it hopeless to attempt reaching the strait of the Fury and Hecla, from which Cape Ellice could not be more than ten miles distant, we took possession of our discoveries with the usual formalities, and retraced our steps, arriving at our encampment of the previous day at half-past 8 A.M. Here we found that Matheson, the man left behind, had built a snow-house after a fashion of his own, the walls being like those of a stone building, and the roof covered in the same way with slabs of snow placed on the opposite walls in a slanting position, so as to rest on one another in the Seven hours had been spent in building this edifice, which was not a very handsome one; but being sufficiently wide, and, when our legs were doubled up a little, long enough for us all when lying down, we found it pretty comfortable.

During the remaining four hours of our absence, he had been engaged in an attempt to coax a

little wet moss into a sufficient blaze to boil some chocolate; but, notwithstanding his most persevering exertions, by the time his fuel was expended, the chocolate was little more than lukewarm, although our cook pro tempore, who was of a sanguine temperament, firmly believed that it was just about to reach the boiling point. We finished the process with a little of our remaining stock of alcohol, and enjoyed an excellent though rather scanty supper.

Matheson was one of the best men I ever had under my command. Always ready, willing, and obedient, he did his duty in every respect; and whilst he possessed spirit enough for anything, he had a stock of good humour which never failed him in any situation, however difficult and trying. Were the walking difficult or easy, the loads heavy or light, provisions abundant or reduced to less than half allowance, it was all one to Peter Matheson; he had a joke ready for every occasion.

A few minutes after 10 P.M. on the 28th, we were on the march homeward. The night was very disagreeable, there being a strong breeze of head wind with heavy snow, and a temperature much too mild (only 8° below the freezing point) for walking comfortably. The snow also was very soft, so that, had it not been for the bad state of our victualling department, we would have remained snug in our quarters. But needs must when hunger drives, so we trudged on stoutly, crossing over the land for the purpose of shortening our distance. After a tough

nsitinct ailes

42' Cape e of the ood,

shed zier. trait llice took rma-

enenst 8 left n of

uildwith
in a
the
ding

one; legs s all le.

nce, ix a

walk, during which we met with some tracks of bears that had passed only about an hour before, we encamped on a small island close to Cape Arrowsmith, and nearly three miles to the northward of our snow hut of the 26th. The weather during the day became fine, so fine indeed that our house, not being built of good material, tumbled down about our ears just before we were leaving it.

29th.—When we started at half-past 9 P.M., the night was fine, but in half an hour it began to snow so thick that we could not keep our course in crossing Garry Bay, where the walking was much worse than when we formerly passed. In three hours the weather again cleared up, and I found that we had not deviated much from the right road.

At 7. A.M. we joined Folster and Mineau, whom we found quite well, but like ourselves very thin. The only animals they had killed were two marmots, and no fish had been caught. If we had been twelve hours longer absent, they intended to have boiled a piece of parchment skin for supper, and to have kept the small remaining piece of permican for travelling provisions.

I have had considerable practice in walking, and have often accomplished between forty and fifty, and, on one occasion, sixty-five miles in a day on snow shoes, with a day's provisions, blanket, axe, &c. on my back; but our journey hitherto had been the most fatiguing I had ever experienced. The severe exercise, with a limited allowance of food,

s of

fore, Cape

ward

iring

ouse,

lown

l, the

snow

ross-

nuch

three

ound

road.

hom thin.

nots,

been have

d to ican

and

ifty,

v on

axe,

een

The

ood,

May 1847.

had much reduced the whole party, yet we were all in excellent health; and although we lost flesh, we kept up our spirits, and marched merrily on, tightening our belts—mine came in six inches—and feasting our imaginations on full allowance when we arrived at Fort Hope.

On the 30th we continued our course homewards, crossing over the several points that we had formerly coasted. It snowed heavily all night, and the temperature was only two degrees below the freezing point. Eight cranes "winged their circling flight" northward, and half a dozen sandpipers were seen. It was near 4 A.M. on the 31st when we arrived at our snow house of the 23rd, which we found quite as good as when we left it and our cache of venison all safe. Three partridges were shot, which somewhat aided our short commons.

On the following night, after an ineffectual attempt to get to seaward of the rough ice, in which we lost a considerable portion of the skin off our shins, we travelled on the land, making short cuts whenever practicable.

On arriving opposite to Glen Island, we found that it was divided from the shore by a channel not much more than a quarter of a mile wide. There was an inlet a few miles in length to the eastward of it, which was named after the Rev. Mr. Mackar of Kingston, Canada West. This night was the finest we had experienced throughout the journey.

A specimen of trap rock was obtained from

June 1847.

some rising grounds a mile and a half distant from the north shore of Smith's Bay, near the head of which we now for the first time observed a lake of a couple miles in extent. When half a league from Cape Sibbald, we encamped under shelter of some precipitous trap cliffs nearly a hundred feet high. Some more cranes were seen, and numerous traces of deer and partridges. We here procured some fuel, there being patches of ground bare of snow. Our latitude by observation was 68° 19′ 50″ N. Variation of the compass 80° 55′ W. Two of the men were affected with snow blindness—one of them severely.

1st June.—It blew a gale of wind from S. E., with thick snowdrift at 8h, 30m, P.M. when we resumed our journey. At half-past 10 we crossed the largest stream that we had yet met with on Melville Penin-It was already partially open, owing to numerous springs, which had formed many small mounds of ice from ten to twelve feet high. taking a copious draught from the limpid stream, we continued our journey across Point Barnston and Cape Finlayson, until we arrived at Selkirk Bay, when, the weather having become much worse, we stopped at 1h. 30m. A.M. to build our snow hut at a place where there was such an abundant supply of heather, that we had enough to cover our snowbed with. Two deer were seen, and Corrigal made an ineffectual attempt to get a shot at them. I shot five ptarmigan, and four sandpipers were observed.

from

ad of

ke of

from

some

high.

races

some

now.

" N.

f the

them

with

umed

rgest

enin-

o nu-

small

After

ream,

n and

Bay,

e, we

iut at

apply

now-

made

shot

rved.

June 1847.

During the next night's journey the weather was very snowy, but the wind being more moderate we got on faster. After coasting Selkirk Bay, we cut across Cape Lady Simpson, and at half-past 6 A.M. on the 3rd of June, we reached our encampment of the 19th ultimo in Erlandson Bay, where we found our small "cache" of provisions quite safe, more partridges were shot, and some deer seen. The snow being very soft, we remained here all day, and at noon obtained the latitude 67" 59' N., and variation 75" 9' W. The thermometer in the shade rose as high as +54°, and our old snow-house tumbled down about our ears in the evening, just as we were going to take our supper,-perhaps breakfast would be the more appropriate term, as we had turned day into night.

We started at 8h. 30m. P.M., and notwithstanding the great power of the sun, so much snow had fallen lately that it lay far deeper on the ground than when we had previously passed this way. The walking also was so much more fatiguing, that we were not able to reach our snow-house of the 18th of May, and were in consequence under the necessity of building new lodgings. The night was mild and nearly calm. Two phalaropes (P. fulicarius) were seen, and a couple of ptarmigan shot. There was no fuel to be found here, but having picked up a little as we came along, we did not feel the want of it much.

The 4th was a fine night with the thermometer at

+23°, when, at 7h. 40m., we resumed our march. Whilst rounding Cape Mactavish we fell in with nine partridges, seven of which were shot, and I endeavoured to get within range of a couple of swans—the first we had seen--but they were too shy. We now crossed Lefroy Bay, the snow on which was very soft, and built our snow-house on the ice at 7h. A.M. about four miles from its south The work during this journey had been so much more severe than was expected, and the men had in consequence used so much more tobacco than they had anticipated, that their stock was now quite exhausted, and they appeared to feel the want as much as if they had been deprived of half their allowance of food,-perhaps more. It was really amusing to see how very particular they were in dividing the small remaining bits which they rummaged from the dust and rubbish in their pockets, and which at any other time they would have thrown away. I happened to have a little snuff with me, a pinch of which, in their necessity, they relished much.

We were on foot again at 20 minutes after 8 on the 5th. The weather had been stormy all day, but became fine an hour after we started. We kept well out from land, expecting to find the ice smoother; and this was the case as far as Point Cowie; but beyond that the rough ice extended quite across the bay; we therefore struck in for the shore, which after two hours' scrambling we rch.

with

nd I

e of

too

on

e on

outh

n so

men than

nuite

it as

their

eally

were

they

their

ould

little

sity,

8 on

day,

kept

ice

Point

nded

ı for

r we

June 1847.

reached, and directed our course over the rocks, -from which the snow had now, in many places, entirely dissappeared,—towards Cape T. Simpson, where we arrived at 5h. A.M. on the 6th, and found our "cache" of provisions, &c., as we had left it. No time was lost in getting the stones cleared away from it, not so much for the purpose of having something to eat, as to find some tobacco that had been left here among other things. A fine hare had been shot, and as soon as three of the party, who had stopped behind to gather fuel, came up, we had a much more abundant and palatable meal than we had enjoyed for many days before. To the large bay, the survey of which we had now completed, the name of Committee Bay was given, in honor of the Committee of the Hudson's Bay Company. This was the finest day we had experienced during this journey, the power of the sun being so great as to raise the thermometer to +82°.

By an excellent meridian observation in quick-silver, our latitude was 67° 19′ 14″ N., variation of compass, 64° 27′ W. Wishing to take a straighter, and consequently shorter, route to Repulse Bay than that by which we had gone, we started at 9 p.m. on the 6th, and after a walk of three hours came to the head of a narrow inlet, with high rocky shores, and about seven miles long, to which I gave the name of Munro. Our course overland was nearly due south, and we passed over a number of small lakes, from which the snow had been partially re-

moved by the joint action of the sun's rays and the wind.

On the following night our course continued the same with a slight inclination to the westward. We had a strong gale of fair wind, which helped us along amazingly; but as we could easily reach Fort Hope in another night, and as we had abundance of food, we encamped at 3h. 30m. A.M. on the 8th, during the whole of which day, until late in the evening, it blew hard with drifting snow, so that no observations could be made.

Being anxious to arrive at winter quarters early on the following day, we were again on the march at half-past 7 P.M., and the evening having now become fine, we kept up a smart pace for a few hours until we arrived at Christie Lake, where, finding some very fine heather quite dry and free from snow, it was impossible to resist the temptation of having something to eat and drink. taken up our quarters in an old snow-hut, the chocolate and pemmican kettles were soon on the fire, and we heartily enjoyed our rather unusual Following the lake and North Pole River, meal. we came to Fort Hope at 8h. 20m. A.M. on the 9th, all in good health and spirits, but very much reduced in flesh, although not quite so black as when we returned from the previous journey.

## CHAPTER VIII.

Occurrences at Fort Hope during the absence of the exploring party—Remove from winter quarters to tents—Sun seen at midnight—Build an oven and bake bread—Esquimanx method of eatching seals—A concert—Lateness of the summer—A native salmon-wear—Salmon spear—Boulders on the 'surface of the ice—Visited by a native from the Ooglit Islands—His report of occurrences at Igloolik—Indolence of the natives—Ice breaking up—Halkett's air-boat—A storm—The ice dispersed—Prepare for sea.

During my absence from Fort Hope little beyond the usual occurrences of the winter had taken place. The latter part of May was remarkable for the great quantity of snow that fell, with gales of wind and drift, which kept the men almost continually clearing away snow from the roofs of our houses. They were obliged even to go to work during the night, and notwithstanding all the care that was taken, two of the boats' yards were broken, and the masts very nearly shared a like fate, as the post placed under them gave way. For so great a quantity of snow lodging on our roof, the man left in charge was to blame, as shortly after my departure he had

the

the We l us Fort

ee of 8th,

the that

arly arch now few

iew iere, free

iptaving the

ı the ısual iver,

9th, 1 revhen

the snow thrown up in heaps, which, when the stormy weather and snowdrift came on, caused drift-banks to be raised to an equal height (about  $4\frac{1}{2}$  feet) on the tops of our dwellings.

During all this time the thermometer never fell lower than +9°, which was on the 16th of May, and rose as high as +45°, at mid-day on the 29th. The last day of May was very stormy; but on the 1st of June the weather changed for the better, although the thermometer was as low as +12°. On this day the first geese (laughing geese) and some sandpipers were seen, and one of each was shot. As the partridges were migrating northward about thirty had been killed, and there was a good stock of venison in store, the hunters having shot twenty deer. The does were now very large with young, and had become very poor; the bucks were, however, improving in condition.

The Esquimaux had brought in little for trade, a few pairs of boots, which were soon bought up by the men, and a little oil from Akkeeoulik being the principal articles. Some of them were getting short of provisions, not having been able to find a "cache" which they went for. They had all behaved well, not having committed any thefts that could be discovered. We had, however, one most incorrigible thief among our party, Ouligbuck's son, who, during the few days of his father's absence, was twice caught with the old man's bale open, eating sugar; some tobacco was also taken, and the trousers of

most of the men were completely cleared of buttons by the same hands. On my return only one family of Esquimaux (Shimakuk's) remained near us. Shimakuk had been waiting for his dogs, which were with the party who had gone in search of meat.

the

lrift-

fect)

fell

May,

the

but

bet-

-12°.

and

was

vard

good shot

with

ere,

e, a

the t

the

hort

he"

vell.

dis-

ible

lur-

ice

ar;

s of

On the 13th divine service was read, and thanks returned to the Almighty for His protection throughout the winter and during the late journey.

There was a strong breeze of N. wind, with frequent showers of snow. House very damp; the clay falling from the inside of the walls.

14th.—The weather was fine and permitted us to get our flour, pemmican, &c., removed from the meat store (which was now dropping much from the roof) to the rocks, where it was well covered up with oilcloths.

The 20th was a most stormy day with occasional showers—wind N.W. There was a considerable stream of water running on the ice of North Pole River, forming large pools on the sea-ice, through which it did not yet find a free exit.

21st.—There was a change in the weather for the better, although it still blew a gale; however, as the day advanced the wind became more moderate, and about noon shifted round to the south.

The water was rising fast in all the creeks, showing that the process of destruction was fast going on among the snow and ice. The latter was still nearly four feet thick on the lakes, but very porous.

The great rise of water in the creeks and small

streams rendered it very unpleasant and even dangerous to cross them. In attempting to get near some geese this day I sunk to the waist amidst snow and water, and not being able to get any firm footing, I found much difficulty in scrambling out without wetting my gun.

23rd.—This being a fine day, all the men were employed dismantling the house and carrying down the provisions, clothes, &c. to the summer tents, which had been pitched about 300 yards nearer the shore. Two leather tents were put up for cooking in. We saw the sun at midnight, his lower limb touching the high grounds to the northward.

We made some bread in an oven which we had built of stones cemented with clay of an excellent quality. The upper part of our first batch was well baked, but the floor of the oven was not sufficiently warm to bake the lower part. It however rose well, and we afterwards succeeded in making excellent bread, though the oven was heated with heather.\*

15th July.—Weather still stormy and cold to the feelings, the thermometer being +35°. The water of North Pole Lake had broken through its barrier of

<sup>\*</sup> Receipt.—Seven lbs. flour, 1 oz. carbonate soda,  $\frac{3}{4}$  oz. citric acid,  $\frac{3}{4}$  oz. common salt, water (cold), about  $\frac{1}{2}$  gallon. The salt, soda, and acid being finely powdered and dry, are to be well mixed together; this mixture being well wrought up with the dry flour, the water is to be added in 2 or 3 parts and mingled with the flour as quickly as possible; the dough being put into pans is immediately to be placed in the oven.

July 1847.

snow and ice, and was rushing down the river with great force, carrying with it large masses of ice.

All the men except Flett, who remained at the tents, and Germain, who had charge of the nets, went to North Pole Lake on the 19th to bring down the boat. The river being one continued rapid throughout its whole length, with not an eddy to stop in, they came down at rather a quick rate, but were compelled to stop within a few hundred yards of the salt water, on account of the shallowness and the number of stones. Twenty-two salmon were caught, some in good condition, others very soft and thin. The former contained roe about the eighth of an inch in diameter.

A number of Esquimaux arrived for the purpose of catching salmon, having finished their seal hunting, which had been successful, although the number killed could not be ascertained. Our old friends were accompanied by three strangers, viz., an old man and two young ones, with their wives and families. Our travelling companion Ivitchuk had shot some deer with his gun, but having spent nearly all his ammunition, he requested and obtained a small additional stock.

Another Esquimaux, a jolly old fellow, with two wives, joined the party here; he had come from the direction of Wager River this spring on the ice. He and one or two more old men were nearly starved to death last winter, being so much reduced that they could not walk. Twenty-three salmon were got

lear 10W Dot-

an-

vere own

ith-

nts, arer ook-

wer ard. had

lent
well
otly
ell,
lent

the rof

itric salt, ixed the r as tely July 1847.

from the nets; some of these were in very poor condition, being evidently out of season; others were in fine order and full of roe.

22nd.—One of the old Esquimaux at the fishery speared a seal on the ice near the edge of the open water, but it got away in consequence of the line breaking. Their mode of approaching the seal requires much patience and is very fatiguing, as the hunter must lie flat on his face or on his side, and advance towards the seal by a series of motions resembling those of the animal itself. He has frequently to proceed in this way some hundred yards, but so well does he act his part that he can get within a few feet of his object, and a looker-on would find much difficulty in telling which was the man and which the seal.

The seal actually comes to meet the hunter, who, as soon as it has got some distance from its hole, springs up and intercepts its return. The women are very expert at this mode of hunting, and frequently having no spear, use a small club of wood with which they strike the seal on the nose.

The greater part of the Esquimaux were encamped about a quarter of a mile from us, and had a concert every night,—a union of the vocal and the instrumental. Their only musical instrument is a sort of drum or tambourine, consisting of a stout wooden hoop, about 30 inches in diameter, round which, when it is to be used, a wet parchment deer skin is stretched. In beating this rough instrument,

con-

were

herv

open

line

ıl re-

s the

and

tions

fre-

ards

get

er-on

s the

who,

hole,

men

fre-

vood

en-

had

l the

is a

stout

ound

deer

ient,

the hoop, not the skin, is struck. The performer being in the centre of the tent, keeps turning slowly round, whilst four or five women add their voices to the execrable sound, producing among them most horrible discord. Each of the men in his turn takes up the drum and thumps away till he is tired, when he lays it down and another takes his place, and so on it goes until it has passed through the hands of all the males of the party, including the boys.

The whole of the natives, with the exception of a few old people who were remaining at the fishing station, and three young men and their wives, went the following day to an island four miles off for the purpose of killing more seals, and also to put new covers on their canoe frames.

25th.—This was the anniversary of our arrival here last year; and certainly everything wore a very different aspect from what it then did. Last summer at this date there was no ice to be seen in Repulse Bay; the snow had nearly all disappeared, and the various streams had shrunk to their lowest level. Now there was not a pool of water in the bay, except where the entrance of a river or creek had worn away or broken up the ice for a short distance. There was much snow on the ground in many places, and most of the streams were still deep and rapid.

The musquitoes were rather troublesome; but this I was not sorry for, as the Esquimaux said that the ice in the bay would soon break up after these tormentors made their appearance. July 1847.

As our native friends were now getting sufficient fish to maintain them, they required no further Their mode of assistance from us at present. catching salmon is a very simple one. They build a barrier of stones about 1½ or 2 feet high across a creek, some distance below high-water mark. The salmon, which keep close to the hore at this season, are by this means, during the ebb of the tide, cut off from the sea, and are easily speared. About sixty were thus killed this day. The spear used is usually made of two diverging pieces of musk-ox horn, from 4 to 5 inches apart at the extremities; between these there is a prong of bone about 3 or 4 inches shorter than the outer ones. Each of the longer prongs is furnished with a barb on its inner side, made of a bent nail or piece of bone, which prevents the fish from escaping. The handle is 6 or 8 feet long. The head of the instrument much resembles a three-pronged fork, with the middle prong a little shorter than the others.

The moon was full this day. High-water at 45 minutes past noon. Arkshuk, Shimakuk, and Keiik-too-oo visited us on the 28th, bringing a few pairs of boots for sale. The tins which contained preserved meat, and table knives and forks, were in great demand among these good folks. One of the ladies to whom I gave a fork, used it as neatly in eating fish as if she had been accustomed to it from childhood. Thermometer as high as  $+60^{\circ}$  in the shade.

The ice in the bay had broken up for more than a mile from the shore opposite the mouth of the river, but some distance out it looked as white and firm as ever.

cient

rther

e of

build

oss a

The

ason.

it off sixty

ually

from

these

iches

nger

side,

pre-

or 8

h re-

rong

ıt 45

Kei-

few

ined re in


f the ly in

from

the

I had for some time observed that large stones, some of them of one or two tons weight, were making their appearance on the ice; and I was much puzzled to make out how they came there. They could not have fallen from the shore, as the beach was sloping at the place, nor had they been carried in by drift ice of the previous season. The only way that I could account for it was this. At the commencement of winter the ice er acquiring considerable thickness, had become frozen to the stones lying on the bottom, and raised them up when the tide came in. The stones would get gradually enclosed in the ice as it grew thicker by repeated freezings, whilst by the process of evaporation, which goes on very rapidly in the spring, the upper surface was continually wasting away, so that in June and July there was little of the first formed ice remaining, and thus the stones which at first were on the under surface of the ice appeared on the top. This may perhaps in some measure account for boulders, sand, shells, &c. being sometimes found where geologists fancy they ought not to be. Ice has been time out of mind the great "conveyancer."

August 1st.—We were visited this day by an Esquimaux named I-ik-tu-ang, whom I had not before seen. He had passed the winter near the



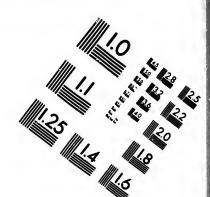
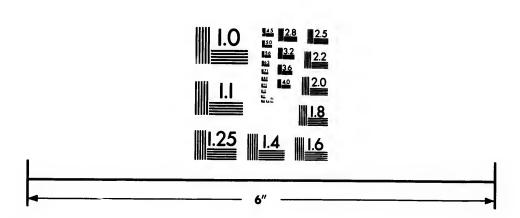



IMAGE EVALUATION TEST TARGET (MT-3)



Photographic Sciences Corporation

23 WEST MAIN STREET WEBSTER, N.Y. 14580 (716) 872-4503 STATE OF THE STATE



Ooglit Islands, a few days' journey from Igloolik. He said that, when a boy, he was frequently on board the Fury and Hecla in 1822-23, and that the "Kabloonaus" killed a number of walruses, and some black whales, with two small boats; that the walruses were put in "cache" for them (the Esquimaux), who were rather short of provisions at the time, and that they received the skins of the whales. They had abundance of provisions last winter, but were visited by a very fatal disease—from what I learnt of the symptoms, resembling influenza—which carried off twenty-one grown-up persons. The children were not attacked with this complaint. Two of the party at Igloolik had been reduced to the necessity of putting to death and eating two children, to save themselves from starvation.

Four men, whilst hunting the sea-horse with their canoes lashed together, were assaulted by this fierce animal, struck down with his formidable tusks, their canoes capsized and broken, and the whole party drowned. Another poor fellow having early in the winter harpooned a walrus through a hole in the ice, was dragged into the water before he could disengage himself from the line. The ice being still thin and transparent, the body was found a few days after.

I-ik-tu-ang also informed me—as I had already supposed from various appearances—that there is open water throughout the winter between this and the Frozen Strait, through which a strong current runs

with the flow and ebb of the tide,—so strong is it that when bears are pursued and take the water, they are often swept under the ice and drowned.

In the afternoon two more Esquimaux with their wives from the same quarter, accompanied by Akkee-ou-lik and his family, made their appearance.

Some of the natives who had taken up their quarters near us were supplied daily with fish. They appeared quite as indolent as most of the other savage tribes of America, and never thought of looking out for food, so long as they could get enough to support life from us. Although they had a wear made for confining the salmon, they would not take the trouble to spear them when in it.

We endeavoured to get some young marmots, but without success. I find that these curious little animals leave their winter habitations, which are usually formed in dry sandy banks, as soon as the snow has in a great measure disappeared, and take up their summer residence among the rocks, where, I have no doubt, they are much safer from their numerous enemies.

The weather was still fine on the 6th; but it appeared to have little effect on the ice in the bay, which still remained hard and fast. All the largest and deepest lakes were covered with strong ice.

9th.—On looking out this morning I was happy to see a lane of open water stretching completely across the bay, but there was still a strong barrier between us and the south point, although a passage

board 'Kabsome druses

loolik.

), who d that ey had

were learnt ch carcildren

of the cessity to save

h their s fierce tusks, whole g early

hole in could being

a few

lready nere is and the

to the northward might easily have been made. The nets produced eighty salmon, the greater part of which were given to the Esquimaux. The fishery was now abandoned, as we could procure close at hand as many salmon as we required.

During the whole of our spring fishing Halkett's air-boat was used for setting and examining the nets, and was preferred by the fishermen to the large canvas canoe, as it was much lighter, and passed over and round the nets with more facility. Notwithstanding its continued use on a rocky shore, it never required the slightest repair. It is altogether a most useful little vessel, and, as I have said before, ought to form part of the equipment of all surveying parties, whether by land or sea.

The men from the fishery were followed soon after by the Esquimaux with their baggage, which it took more than a dozen trips of our canoe to ferry over.

The large lakes were still covered with a thick coat of ice. There were a great many seals in the open water, and some of the fish in the nets had been eaten by them.

10th.—A storm from the north with rain and snow until noon, when the wind somewhat abated, and the weather cleared up. Great havoc was made among the ice, and in the evening there was a clear sea as far as the point of the bay.

11th.—There was a gale of wind all day with rain occasionally—the weather cold and unpleasant.

We were all busily employed in preparing for sea. All the snow-banks for six or eight feet from the ground having been converted into solid ice soon after the spring thaw commenced, we had to dig out the chain and anchor of one of the boats, which were buried under ice of that thickness; yet on the very spot where this chain and anchor lay, there was not a particle of either ice or snow on the 25th July last year; such is the variable nature of this northern climate.

In the afternoon Nibitabo was sent to endeavour to get some fresh venison for our voyage, and shot two young deer; St. Germain and Mineau set the nets for a supply of salmon, and I was busy distributing among the Esquimaux axes, files, knives, scissors, &c. &c. &c.

The large lakes were still covered with ice, but in the bay there was little or none to be seen.

in and
bated,
made
a clear

made.

r part

isherv

ose at

lkett's

g the

to the

r, and

cility.

rocky

It is

I have

ent of

soon

which

noe to

thick in the ts had

y with easant.

## CHAPTER IX.

Voyage from Repulse Bay to York Factory.

Having got every thing ready, the boat launched and loaded about 2 o'clock P.M. on the 12th of August, I was about to distribute our spare kettles, some hoop iron, &c. among the Esquimaux, when the compass of one of the boats was missing. Search was made, but no compass was to be found. At last I thought of turning over some heather that lay close to where my tent had been, and there discovered it. It had been concealed by one of the Esquimaux women—a widow—to whom more presents had been made than to any of the others.

Some of the most decent of the men appeared really sorry at parting, and waded into the water to shake hands with me.

We got under weigh with a light air of wind from the N.E. at 25 minutes past 2. Our progress was very slow, there being frequent calms, so that, between pulling and sailing, we reached only to within five miles of Cape Hope at 4 A.M. of the

13th. A large black whale and some white ones, with innumerable seals, were seen. Thermometer at +65; but it became much colder after the wind came from sea. During the night we sailed among loose ice. As it was still calm we anchored at halfpast 4 A.M. to wait for the other boat, which was some miles astern, to re-stow the cargo and cook breakfast. Thermometer at 5 A.M. + 48°.

At half-past 6 we began pulling along shore. An hour afterwards a light breeze sprung up, but still ahead. The breeze becoming stronger, we hoisted sail and turned to windward, and would have made good progress had it kept steady; instead of which it followed or rather preceded the sun in his course westward, and thus headed us at every point we weathered. The flood-tide assisted us until 4 P.M., when we put ashore, as the ebb was too strong for us. Shot a young Arctic hare. There is a number of long narrow lakes near the point we stopped at, which is formed of grey and red granite and gneiss, and is about five miles from the S.E. point of Repulse Bay. Caught three species of marine insects with fins, which they use like wings: preserved specimens of them. Every appearance of rain this evening. Thermometer + 65° at 8 P.M.

14th. The wind shifted to the N.N.W. at halfpast 9 last night, when we immediately got under weigh and sailed cautiously along shore, examining every bay and inlet when I supposed us near the

N 2

th of ettles, en the

ose to it. It romen made

last I

eared ter to

wind ogress that, dy to of the

northern outlet of Wager River, but not a trace of it was to be seen. If it exists, I think it not likely that it should have escaped our notice twice. The wind was for a few hours variable and squally; but it now shifted to N.E. by N. and blew hard. In crossing Wager River Bay, eight or ten miles from shore, there was a very heavy cross sea, which washed over our gunwales occasionally. On nearing the shore the run of the sea became more regular; but the wind increased so as to make it necessary to reef sails. The weather assuming a very threatening appearance, and the navigation being intricate and dangerous, we were forced to seek a harbour, which, after some difficulty, we found in a small bay at 8 P.M., having run from ninety to ninety-five miles, seventy-three of which were measured by Massey's patent log. Two white bears and many walruses were seen on a small island near Whale Island; but the weather was too stormy to permit us to pursue them.

It had been my intention to cross over to South-ampton Island and trace that portion of the coast from Port Harding southward which had not yet been surveyed; but a stream of ice and the state of the weather prevented my doing so, nor did I think it an object of sufficient importance to detain the expedition a day or two for that sole purpose. Thermometer about + 41° all day.

The male eider and king ducks appeared to have

left this coast already, there being none but females seen. Our boat took the ground about half ebb—a fine bottom of sand and mud.

15th. It blew a complete gale all night and during the greater part of this day. The sky, however, was sufficiently clear to allow me to obtain a meridian observation for latitude and variation. The former was found to be 64° 49′ 06″ N. — the latter 41° 27′ W. Thermometer + 46°.

The wind began to fall in the evening, and the tide having come in so as to float the boats, we started at 4 P.M. under reefed sails. The sea was still running high, but it was long and regular; and as there was every appearance of fine weather, I determined to sail all night, keeping a sharp lookout ahead for shoals, reefs, and islets. There was a heavy swell all night which broke with great violence on the reefs; and it being very dark, both boats were once or twice nearly filled by getting into shallow water before we were aware of it.

16th. At half-past 5 this morning we were opposite Cape Fullerton, and at 6 Massey's log was examined, when it indicated a run of seventy-two miles. At 9 A.M. it fell calm. Thermometer +43°. An hour afterwards there was a light breeze from S.W., with which we turned to windward among numerous rocky islands.

At noon the latitude, 63° 56′ 13″ N., was observed, and shortly afterwards two Esquimaux were seen coming off in their kayaks, paddling at a great rate;

l. In miles s sea, onally. ecame so as eather

ace of likely

The

; but

diffinaving -three t log. en on

eather

d the

were

Southcoast ot yet ate of think

n the rpose.

have

Aug. 1847

but the breeze had now freshened, and it would have given them hard work to overtake us had we not shortened sail, and afterwards landed on an island, where we waited for them. Three more joined us there. They were very dirty, and far inferior in every respect to our friends of Repulse Bay. One of them was about five feet eight inches high, had a formidable beard and moustache, and was better looking than the others. After making them some presents we shoved off, and stood across the bay to the westward of Cape Fullerton. This bay is much deeper than it is laid down in the chart, and is crowded with islands.

It was near high water when we reached the main shore, and as we could make no progress against wind and tide, we put into a safe harbour. Nothing was to be seen for a mile or two inland but rocks, clothed in some spots with moss or grass. Deer were observed, and a young one shot by Nibitabo.

About an hour after our landing the wind shifted to W.N.W., and, as I was afraid of getting aground in our present berth, the boats were moved to a more open situation from which they could start at any time of tide.

The Esquimaux could tell us nothing about Churchill, none of them having visited that place either this or the previous summer. Thermometer at 9 P.M. +53.

17th.—We were under weigh at 2 A.M., but the

wind was both light and close, so that our progress was slow. Before the tide changed it came more from the southward; we were therefore obliged to anchor as soon as it began to ebb. The latitude of our harbour was 63° 47′ 33″ N. Var. 31° 8′ W. The rocks, like those where we landed last night, were grey granite and gneiss. Thermometer at noon +60°. A large black whale was seen this morning.

At half-past 1 P.M. the tide began to flow, and at two we were under sail, the wind having gone round to the northward, so as to permit us to lie our course along shore. A succession of reefs lines the coast, which is itself very irregular in its outline, being indented with numberless inlets, some of them running many miles inland.

The tide began to ebb at 8 P.M., and as the wind had fallen and headed us, we ran in shore and cast anchor under the shelter of some rocks. It was just getting dark when a fresh breeze of fair wind sprung up. This was annoying enough. At 10 o'clock nine Esquimaux visited us, but staid only a short time, as we were to stop near their tents in the morning. Two of them said they would sleep on the rocks near us, with the intention of pointing out the deepest channel when we should resume our voyage.

18th.—We started at daylight this morning, but the fair wind, which had continued all night, soon

cross This a the

vould

d we

n an

more

d far

pulse

nches

and

aking

d the gress bour. pland

rass. t by

ifted ound to a rt at

bout lace eter

the

failed us. Aided by the flood-tide, however, an hour's rowing brought us to the encampment of our last night's visitors, who welcomed us with much noise, and soon brought to the beach a number of furs and other articles for trade. They were very easy to deal with, apparently putting implicit confidence in our honesty; nor were they losers by this conduct. Ammunition was the article chiefly in demand, as they had two guns among the party. Files, knives, fire-steels, &c. were distributed among the men, and beads, needles, buttons, &c. among the women. One of the women was rather goodlooking, but they were all much darker than the natives of Repulse Bay. They were well provided with food, as they had a large seal lying on the rocks, besides venison. It was still calm when we left them, but favoured by the ebb-tide we pulled out of the inlet, and shaped our course towards Chesterfield Inlet, which we crossed with the last of the The day was beautiful—far too much so and the few light airs of wind were all against us. We landed in a small cove on the south side of the inlet to pick up a deer that was shot from the boat. Four more deer were killed, but all in poor condition.

About two miles to the northward of the inlet I obtained a meridian observation of the sun in the natural horizon, which gave latitude 63° 32′ 00″ N. Thermometer at noon +65°, and in the evening

+70°. The musquitoes were very numerous and troublesome. Numbers of turnstones (Tringa interpres) were seen.

r, an

f our

nuch

er of

very

con-

v this

ly in

party.

nong

nong

roodn the

vided

n the

n we

d out

Ches-

f the

so-

t us.

f the

boat.

con-

let I

the

/ N.

ning

19th.—There was a fine breeze again all last night, which died away at daylight. As soon as the flood-tide began to come in, we started with a light wind fair enough to allow us to lie our course along shore for a few miles. It again fell calm, when we took to the oars and landed on a point five miles to the southward of our last night's harbour, where we breakfasted at 9 A.M.

Dovekies in countless numbers were sitting on the stones, and swimming along the shore;\* one or two pintailed and mallard ducks were seen on a lake a few hundred yards inland—the first we have seen since passing Nevill's Bay last year. Some dovekies' eggs were found with the birds formed in them.

Having obtained a meridian observation of the sun, which gave for the latitude 63° 17′ 00″ N., and variation 9° 21′ W., we got under weigh and beat to windward with the last of the ebb, which here ran to the south. There was a fine breeze, but we made only about five miles southing, when at 6 P.M.

<sup>\*</sup> The dovekie, or black guillemot (Uria grylle), breeds in great numbers in the Orkney islands. I believe ornithologists are mistaken in supposing that this bird becomes white or rather grey during the winter. It is only the young birds that are so; the old ones are seen in winter without any change in the colour of their summer plumage.

the flood setting in strong against us, we put ashore for the night under the lee of the point. It was not easy to find a harbour, all the coast from Chesterfield Inlet being flat and stony, and lined with shoals. A young buck was shot, but it was in poor condition. Thermometer at noon +63°—at 8 p.m. +57°. Some of the copper came off our boat to-day and stopped her way before it was observed.

20th.—We were under weigh this morning by daylight, but the wind was right ahead and blowing fresh. Some more copper came off the boat, and she was evidently out of trim, as the Magnet went fast to windward of us. She had become leaky also, and therefore I determined to lay her aground as soon as the tide turned.

We had gained between six and seven miles, when, finding that we made but slow progress, I put on shore at the first place that offered shelter, a little before noon. Several deer were seen, and a large buck shot, which I was surprised to find very lean. At this season, near Repulse Bay they are in fine condition. Thermometer at noon +61°. At half-past 2 the wind changed to W.N.W., but it blew a gale before the tide flowed sufficiently to float us. We could do nothing but haul out into deeper water, to be ready by dawn next morning.

Some pintails, mallards, and Hutchins and laughing geese were seen here; also a brood of well-grown young king-ducks in a small lake at

some distance from the sea, with which it had no connection.

Just as our boats floated, the wind became more moderate; and as we had still an hour and a half of daylight, we sailed along the coast for  $4\frac{1}{2}$  miles, being forced to keep some miles from shore to avoid shoals. Soon after sunset we ran into a bay for shelter during the night. In doing so we grazed some ridges of stones, but found good anchorage in four fathoms water. Thermometer  $+47^{\circ}$ .

21st.—Thermometer +44°. There was a strong breeze with heavy squalls from the north all night. On starting at daylight and making for the only outlet that appeared, we found it too shallow, and so were forced to wait the flow of the tide. The wind was W. by N., but gradually shifted round against us and became very light. We managed, however, to reach an island near the north point of Rankin's Inlet.

Although there was a fine breeze, it being right ahead, nothing was to be gained against the ebb tide.

We found many old signs of Esquimaux visits to the island. Among other articles picked up were an ivory snow-knife, a drill for producing fire, and an iron drill; also some vertebræ of a whale measuring ten inches in diameter. There were numerous graves of Esquimaux here, with spears,

l lined
it was
+63°
me off
it was

ashore

It was

from

ng by
owing
t, and
t went
leaky
round

miles, ress, I helter, and a d very ey are °. At but it tly to t into

ng.
and
od of
ke at

lances, &c. deposited beside them. Most of these articles were old and much corroded with rust, but a very excellent seal-spear head had been placed there this spring. Thermometer at noon  $+52^{\circ}$ ; 8 p.m.  $+47^{\circ}$ . Temperature of water  $+41^{\circ}$ .

22nd.—Thermometer +42°. At a little before 5 this morning the wind shifted to S.S.E. We set out to cross Rankin's Inlet, although we could not lie our course, and after five hours' sailing reached an island near the south shore, where we landed, as the breeze had increased to a gale and gone more to the southward, with a heavy sea, which washed over us occasionally. We here picked up some specimens of copper ore, but the ore did not appear to be abundant.

The aurora was very bright last night. It appeared first to the S.S.E., moved rapidly northward, spreading all over the sky, and finally disappearing in the north. This agrees with what Wrangel asserts, "that the aurora is affected by the wind in the same way as clouds are." Heavy rain and a strong gale from noon until 8 P.M. Temperature of water +42°; air +43°.

23rd.—The wind was right ahead but light this morning. We got under weigh and beat to windward some miles, alternately sailing and pulling until we reached the north point of Corbett's Inlet. We were here visited by eighteen Esquimaux in their kayaks. All the news they could give us was

that one of Ouligbuck's sons had passed the winter near this place, and that he had walked to Churchill in the winter, where all were then well. A brisk trade was soon opened; the articles in greatest request being powder and ball. Some fox and wolf skins were received; but before they had brought out the half of their stock, the wind changed from S.W. to N.W. by W. and blew a gale, which soon raised a sea that washed over the canoes alongside. Being anxious to take advantage of the fair wind to cross Corbett's Inlet before dark, after making our friends presents of various articles, we set sail and ran across the inlet, encountering a heavy sea caused by a swell from the south meeting the waves raised by the present gale. We were three hours crossing to the south point of the inlet, off which lie some dangerous reefs five or six miles from land. The wind was very close as we turned the point; and after gaining six miles further, we were forced to make a number of tacks before getting into a harbour, which proved to be an excellent one, land-locked on all sides. Little soil was to be seen on the rocks, which were of granite. We had shipped a good deal of water, and it was past 9 P.M. when we got under shelter. Thermometer +45°. Hundreds of grey phalaropes were seen, supposed to be Phalaropus fulicarius.

24th.—It blew so hard this morning that we could not start until 8 o'clock. The wind after that moderated gradually, and latterly fell calm. By

placed +52°; before

these

ld not eached anded, I gone which

Ve set

ked up lid not

It apnorthly diswhat ted by Heavy

ht this windoulling
Inlet.
eux in

aux in us was

rowing we arrived at the S.E. end of the island \* near Whale Cove, where we were visited by a party of natives, who brought off some furs and boots for A breeze from S.S.E. sprung up about trade. 1 o'clock, with which we turned to windward through a narrow channel between a small island and the main. When we reached the open sea the wind was too much ahead for us to advance against the ebb tide, and as a convenient harbour offered itself, we anchored for the night. Our latitude at noon was 62° 13′ 19″; after which we advanced about four miles to the southward. Ouligbuck told us that, when a little boy about seven years old, he visited this place with his parents, and went out to Sea-Horse Island on the ice to hunt the animals from which it takes its name. Three large black whales were seen to-day. Thermometer +46°,  $+53^{\circ}$ , and  $+42^{\circ}$ .

I was much pleased to observe that the nearer we approached to Churchill, the more confidence the Esquimaux placed in us. They fixed no price for their goods, but threw them on board the boat, and left it to me to pay them what I pleased. This confidential mode of dealing, which is not in keeping with the habits of the Esquimaux tribes, at least shows that they are satisfied with the treatment they receive at Churchill. To the Hudson's Bay Company, indeed, they have much reason to be grateful

<sup>\*</sup> This place is laid down on the chart as an island, but is a peninsula according to the account we received from the Esquimaux.

for having, by their influence, at last created a friendly feeling between them and the Chipewyans, with whom they used to be at constant and deadly enmity.

25th. — There was heavy rain all last night, which continued until between 9 and 10 o'clock this morning. We then got under weigh with the first of the flood, but it fell calm. We rowed for fourteen or fifteen miles, the rain pouring all the time. A fine breeze from N. by E. sprung up at 4 P.M., before which we ran direct for the passage between Sir Bibye's Islands; but finding the water become very shallow, and learning from Ouligbuck that there was not water enough for boats except at full tide, we kept outside the islands altogether. We reached the main land a little after sunset at the south point of Nevill's Bay, and ran for shelter into a small inlet separated on the south by a narrow point from a deep river, to which the Esquimaux resort to catch salmon. Thermometer +37° and +41°. As the moon was full, I at first intended running on all night, but the threatening look of the weather deterred me.

26th.—Last night, about an hour after casting anchor, the moon became overcast, and it blew a perfect gale. On landing this morning we found a quantity of wood, a large sledge 30 feet long, and some slender pieces of wood fastened together to the length of 40 feet. There were two of these poles, which are used by the natives for spearing small

a party
ots for
about
idward
island
sea the
against
offered
tude at
vanced
ek told
rs old,

sland\*

nimals black +46°,

ent out

rer we ce the ice for and This

keept least
t they
Com-

is a peiimaux.

ateful

seals. It is said that, in Davis' Straits, the Esquimaux use poles of the same kind for spearing whales.

As the bay in which we were lying was not very safe should the wind change, we got under weigh and turned into the mouth of the river under close-reefed sails. The boats shipped much water, particularly the Magnet, keeping a man constantly baling. We at last got under the lee of a point where there was a sandy bottom, but not water enough to float the boats at low tide. The river is about a mile broad, and deep enough in the middle for a vessel drawing 12 or 14 feet water.

We saw a number of whalebone snares set along the edges of the lakes for geese, large flocks of which were feeding about, but very shy. There was a storm from N.N.W. all the afternoon with heavy rain. Thermometer +36°.

27th.—It felt very cold this morning; the thermometer was at the freezing point, and there was some snow. The storm had continued all night with increasing strength, but towards day-light the weather became more moderate, so that about 9 o'clock we were able to start under reefed sails. The breeze gradually died away and went round to the S.W., and it finally became calm. Heavy rain and sleet began to fall; the wind veered round to the S.E., so that we could lie our course, and make good progress with the flood.

At 6 P.M. we reached a bay a few miles north of Knapp's Bay, which I had not noticed on our out-

ward voyage, and which is not laid down on the charts. It is about ten miles wide and eight deep; the water in it is very shallow, no where exceeding ten feet; and as it was within an hour or two of high water, the greater part of it must be dry when the tide is out.

Numbers of Brent geese were feeding in all directions on a marine plant (zostera marina, Linn.) which grows here in great abundance.

We anchored under the lee of an islet in Knapp's Bay, a very small portion of which was visible at high water. Thermometer +38°.

28th.—We were under weigh at day-light this morning, with a strong breeze of north-west wind, which made us close-reef our sails. There was a heavy sea in Knapp's Bay. At 8 A.M. we passed to the westward of the island, under which we found shelter during the gale of the 8th of July last. The wind was cold, with occasional showers of rain. Great numbers of geese were seen passing to the southward. In the evening the wind became more moderate and finally calm. Our water-kegs being empty, I ran inshore a little before sunset, and entered Egg River, in which we found a safe harbour. This river discharges a considerable body of water into the sea by five mouths, separated by four islets. There is no island lying opposite to its mouth, as represented in the charts. Thermometer from +35° to  $+40^{\circ}$ .

29th.—The boat lay afloat all the night, which

Esquiwhales. to very weigh c closec, partibaling. te there to float

t along ocks of There on with

a mile

a vessel

thermoas some
at with
ght the
about 9
d sails
ound to
avy rain
ound to

orth of our out-

l make

Aug. 1847.

was fine but dark. There was not a breath of wind until 7 o'clock. An hour after starting, a moderate breeze sprung up from W. by N., but soon became light and variable, and at last it fell calm a short time before sunset, when, having gained about 40 miles, we pulled into a small bay, which afforded us good shelter. The day was fine throughout, with occasional light showers of rain. Thermometer from  $+45^{\circ}$  to  $+52^{\circ}$ .

The sky was too much overcast for me to obtain any observation, but it appears to me that Egg River is laid down in the charts about 12 miles too far to the southward, and Egg Island is 12 miles south of the river instead of being near its mouth, as there represented.

30th.—We had 13 feet water last night when the tide was in, but it was not until the flood had made two hours that we floated. The night was as fine There was a light air of west as the last and calm. wind when we got under weigh, with which and the flood-tide we slipped alongshore pretty fast. In an hour or two the wind began to fly about from all points, with calms between, so that even with the help of our oars we only made 22 miles; and not being able to reach Seal River, we ran into a small bay—the only spot that appeared clear of stones for some miles—about 12 miles north of it. Here abundance of drift wood was found, with which the men lighted fires sufficiently large for the coldest winter night. The evening was very warm, and the

Sept. 1847.

musquitoes were troublesome. The country inland is well wooded. Great numbers of mallard, teal, pintails, and long-tailed ducks were seen, but only two or three were shot.

wind

erate

came short

ut 40 orded

hout,

ome-

btain

Egg

es too

miles th, as

en the

made

s fine

f west

nd the

In an om all

ith the

nd not

small stones

Here ich the

coldest

and the

31st.—Left our harbour as soon as the tide permitted, which was at 7 A.M. A light but fair breeze from N. by W. gradually increased, so that we made a fine run across Button's Bay, which is as full of rocks and shoals as represented in the charts, and entering Churchill River a few minutes after 1 P.M., landed in a small cove a few hundred yards above the Old Fort.

On visiting the Company's establishment, I found that Mr. Sinclair was absent at York Factory; but I was very kindly received by Mrs. Sinclair, and liberally supplied with everything we required for the continuation of our voyage. As we had carried away our bowsprit, Turner was set to make a new one.

I received many letters from much valued friends, and after remaining for a few hours, returned to the boats at 9 P.M. in order to be prepared for starting early in the morning, should wind and weather prove favourable. The stock of provisions on hand was eight bags of pemmican and four cwt. of flour. We left Ouligbuck and his son at Churchill.

3rd September.—For the last two days the wind had been fair, but blowing a gale, with such a heavy sea that we could not proceed. The weather was so cloudy that I could obtain no observations;

Sept. 1847.

I therefore employed most of my time in shooting Esquimaux curlews, which were so abundant near the Old Fort that I bagged seven brace in a few hours.

This morning the wind shifted more to the westward, and becoming more moderate, we got under weigh at 9 A.M. There was still a heavy swell outside and at the entrance of our little harbour. Whilst coming out in the dawn of the morning three seas came rolling in one after the other, and broke completely over the bows of the boat, washing her from stem to stern. I thought she would have filled, but we got into deep water before any more seas caught her. The Magnet was even more roughly handled in following us, having shipped much water and struck heavily on the rocks-fortunately without damage. The wind died away, and during the morning shifted to south. We, however, reached Cape Churchill, and at 8 P.M. cast anchor under its lee, exactly opposite an old stranded boat.

4th.—We had a breeze from S. W. by S. to-day, which enabled us to get along the coast sixteen or eighteen miles during the flood. It blew so hard in the afternoon that we required to double-reef our sails. The weather was very warm, the thermometer being as high as +60° in the shade. A Canada nuthatch (sitta Canadensis) flew on board to-day, and was very nearly caught. There were a good many ducks and geese near the place where

oting near

few

west-

ınder

l out-

bour.

rning

other.

boat,

t she

before

even

aving

n the

l died

We.

P.M.

n old

-day,

en or

ard in

ef our

ermo-

e. A

board

vere a

where

we landed to get fresh water. Between thirty and Sept. 1847. forty of the former and two of the latter were shot. The boats were allowed to take the ground, after two hours' ebb, on a fine shingle beach, on which a considerable surf was breaking.

5th.—It was calm all night. At 3 this morning the boat floated, and we pushed out a short distance from shore to be ready for the first fair wind. At half-past seven a light air sprung up from N. E., but did not increase till past noon, when there was a fine breeze. A meridian observation of the sun gave latitude 58° 26′ 14" N. At 5 P.M. we were opposite the mouth of Broad River, latitude  $58^{\circ} 7' 0'' N$ . Thermometer at noon  $+ 56^{\circ}$ .

6th.—We were under weigh this morning a little before daylight with the wind from N. E. The weather was so thick that we could not see more than a hundred yards ahead. We, however, ran on by soundings until I thought we were near North River, and then kept inshore until we got sight of land, which proved to be close to Nelson River, across which we stood, directing our course by compass, and coming in directly opposite the We arrived at York Factory between 9 and 10 o'clock, P.M. and were warmly welcomed by our friends, who had not expected to see us until next summer.

In justice to the men under me, let me here express my thanks for their continued good conduct under circumstances sometimes sufficiently trying;—

Sept. 1847.

in fact, a better set of fellows it would be difficult to find anywhere.

As to their appearance when we arrived at York Factory, I may adopt the words of Corporal M'Laren in charge of the Sappers and Miners who are to accompany Sir John Richardson,—" By George, I never saw such a set of men."

ilt to

York aren re to orge,

# APPENDIX.

## LIST OF MAMMALIA,

Collected during Mr. Rae's Expedition, with Observations by J. E. Gray, Esq., F.R.S. &c.

- 1. Mus Musculus. Linn. York Factory. Probably introduced from Europe.
- 2. Arctomys Parryi. Richardson, Faun. Bor. Amer. p. 158, tab. 10.
- 3. Lepus Glacialis. Leach. Richardson, Faun. Bor. Amer. 221.
- Myodes.—The specimens brought by the expedition have enabled me to make some corrections in the characters assigned to these species. I may observe that the large size or peculiar form of the claws which has been regarded as a character of the species, appears to be peculiar to one sex—probably the males.
  - 1. The upper cutting teeth narrow, smooth without any longitudinal groove. Thumb with a compressed curved acute claw. (Lemnus).

Myodes, Lemnus Pallas. Glires 77 of Sweden.

- Myodes Helvolus. Richardson, Faun. Bor. Amer. p. 128, belong to this section. All the museum specimens of these species have small, simple, curved, acute claws.
- 4. Myodes Hudsonius. Richardson, Faun. Bor. Amer. 132.
  - Grey, black washed beneath white, sides reddish, sides of the neck red, nose with a central black streak, claws of male (?) very large, compressed, equal, broad to the end, and notched; of female small, acute. In winter with very long black white-tipped hairs. Mr. Rae brought home two males, one in winter and one in change fur, and two females in summer fur.
- 5. Myodes Greenlandicus.
  - Reddish-grey, brown, black varied, back with a longitudinal black streak, beneath grey brown, chest, nape, and sides ruffous. Front claw of males (?) compressed, curved, the under surface (especially of the middle one) with a broad, round, expanded tubercle. I have not seen this species showing any change in its winter fur.
  - Upper cutting teeth broader, with a central longitudinal groove. The claw of the front thumb strapshaped, truncated, and notched at the tip.
- 6. Myodes Helvolus. Richardson, Faun. Bor. Amer. 128. (female?)
  - Fur very long, black, grey-brown; black grizzled, hinder part of the body reddish, beneath grey, sides yellowish. Claws of the fore feet (of the males?) large, 'thick, rounded, curved, bluntly truncated at the tip; of the female compressed, curved, acute.

7. Myodes Trimuconatus. Richardson, Faun. Bor. Amer. 130.

Bright red brown, head blackish-grey, sides and beneath pale ruffous, chin white, claws moderate, compressed. This species is best distinguished from the former by its larger size and the great brightness of the colour, and the fur being much shorter and less fluffly.

## LIST OF THE SPECIES OF BIRDS

Collected by Mr. Rae during his late Expedition, named according to the "Fauna Boreali-Americana," by G. R. Gray, Esq., F.L.S.

FALCONIDÆ.

Aquila (Pandion) haliæeta.

Falco peregrinus.

,, islandicus.

Accipiter (Astur) palumbarius.

Buteo lagopus.

" (Circus) cyaneus.

STRIGIDÆ.

Strix brachyota.

" funerea.

,, Tengmalmi.

JANIADÆ.

Tyrannula pusilla.

MERULIDÆ.

Merula solitaria.

SYLVIADÆ.

Sylvicola æstiva.

. coronata.

central
e, comotched;
th very
orought
one in

fur.

ner. p.

iuseum simple,

Amer.

eddish,

with a brown, at claw e under with a save not e in its

ngitudinb strapp. ner. 128.

grizzled, ath grey, t (of the , bluntly appressed,

Sylvicola striata. (Vermivora) rubricapilla. peregrina. Seiurius aquaticus. Anthus aquaticus. FRINGILLIDÆ. Alauda cornuta. Emberiza (Plectrophanes) nivalis. lapponica. picta. ,, canadensis (Zonotrichia) leucophrys. pennsylvanica. ,, iliaca. Fringilla hyemalis. Pyrrhula (Corythus) enucleator. Logia leucoptera. Linaria minor. STURNIDÆ. Quiscalus versicolor. Scolecophagus ferrugineus. CORVIDÆ. Garrulus canadensis. PICIDÆ. Picus (Apternus) tridactylus. Colaptes auratus. RASORES. Tetrao canadensis. (Lagopus) mutus. saliceti. ,, (Centrocercus) phasianellus. GRALLATORES. Calidris arenaria.

Charadrius semipalmata.

Vanellus melanogaster. Strepsilas interpres.

Tringa Douglassii.

- ,, maritima.
- " alpina.
- " Schinzii.
- " pusilla.
- " cinerea.

Totanus flavipes.

.. macularius.

Limosa hudsonica.

Scolopax Wilsoni.

Phalaropus hyperboreus

fulicarius.

#### NATATORES.

Podiceps cornutus.

Larus argentatoides.

Lestris pomarina.

- ,, parasitica.
- " Richardsoni.

Anas (Boschas) crecca, var.

" " discors.

Somateria spectabilis.

" mollissima.

Oidemia perspicillata.

.. americana.

Harelda glacialis.

Mergus serrator.

Anser albifrons.

- " hyperboreus.
- " Hutchinsii.
- " bernicla.

Colymbus arcticus.

" septentrionalis.

Myiodioctes pusilla.
Regulus calendula.
Sitta canadensis.
Linaria borealis.
Tringa rufescens.
,, pectoralis.
Totanus solitarius.

## FISHES,

Collected during Mr. Rae's Expedition. By J. E. Gray, Esq., F.R.S.

GADIDÆ.

Lota Maculosus. Richardson, Faun. Bor. Amer. iii. 248. Male and female.

Esocidæ.

Esox. Lucius. Richardson, Faun. Bor. Amer. iii. 124. Female.

CYPRINIDÆ.

Catastomus Forsterianus? Richardson, Faun. Bor. Amer. iii. 116. Female. Lakes near York Factory. The "Red Sucker."

Catastomus Hudsonius. Richardson, Faun. Bor. Amer. iii. 112. River near York Factory. "The Grey Sucker."

SALMONIDÆ.

Salmo. Salar?? Richardson, Faun. Bor. Amer. 145. Repulse Bay.

Salmo Hoodii. Richardson, Faun. Bor. Amer. iii. 173, t. 82, f. 2, t. 83, f. 2, t. 87, f. 1. Male and female. Lakes near York Factory.

Salmo Coregonus Albus. Richardson, Faun. Bor. Amer. 195. t. 89, f. 2. a. b. Male. The Atti-

hawmeg. Lower jaw shortest; ridge behind the eye becoming close to the orbit beneath the eye.

Salmo (Coregonus) Tullibee. Richardson, Faun. Bor.
Amer. 201. Lakes near York Factory. "The
Tullibee." Lower jaw shortest, ridge behind
continued distant from the orbit and produced
towards the nostrils.

Salmo Coregonus Harengus? Richardson, Faun. Bor. Amer. 210. t. 90, f. 2, a. b. Lower jaw longest, ridge behind the eyes becoming rather nearer to, but distinct from, the orbit beneath. River near York Factory.

## PLANTS,

Named by SIR W. J. HOOKER, K.H., D.C.L., F.R.A. & L.S. &c. &c.

Plants collected on the Coast between York Factory and Churchill, and in the neighbourhood of Churchill.

#### DICOTYLEDONES.

RANUNCULACEÆ, Juss.

- 1. Anemone Richardsoni, Hook. Fl. Bor. Am. i. 6, Tab. 4, A.
- Ranunculus Lapponicus, L.—Hook. Fl. Bor. Am.
   p. 16.

CRUCIFERE, Juss.

- 3. Nasturtium palustre, De Cand.—Hook. Fl. Bor. Am. i. p. 39.
- 4. Arabis petræa, Lam.—Hook. Fl. Bor. Am. i. p. 42.
- 5. Cardamine pratensis, L.—Hook. Fl. Bor. Am. i. p. 45.
- 6. Draba hirta, L.-Hook. Fl. Bor. Am. i. p. 52.

ī. Gray,

· Amer.

. iii. 124.

ın. Bor. ork Fac-

n. Bor. . "The

ner. 145.

mer. iii.

lale and

ın. Bor.

he Atti-

- 7. Draba alpina, L.—Hook. Fl. Bor. Am. i. p. 50. CARYOPHYLLEÆ, Juss.
  - 8. Stellaria *Edwardsii*, Br.—Hook. Fl. Bor. Am. i. p. 96, Tab. 31.
  - 9. Cerastium alpinum, L.—Hook. Fl. Bor. Am. i. p. 104.
  - 10. Silene acaulis, L.—Hook. Fl. Bor. Am. i. p. 87.
  - 11. Arenaria peploides, L.—Hook. Fl. Bor. Am. i. p. 102.

## LEGUMINOSÆ, Juss.

- 12. Phaca astragalina, De Cand.—Hook. Fl. Bor. Am. i. p. 145.
- 13. Oxytropis campestris, De Cand.—Hook. Fl. Bor. Am. i. p. 147.
- 14. Oxytropis deflexa, De Cand.—Hook. Fl. Bor. Am. i. p. 148.
- 15. Hedysarum *Machenzii*, Rich.—Hook. Fl. Bor. Am. i. p. 155.

## Rosaceæ, Juss.

- 16. Dryas integrifolia, Vahl,—Hook. Ex. Fl. Tab. 200, Fl. Bor. Am. i. p. 174.
- 17. Rubus acaulis, Mich.—Hook. Fl. Bor. Am. i. p. 182.
- 18. Potentilla anserina, L.—Hook. Fl. Bor. Am. i. p. 189.
- 19. Potentilla pulchella, Br.—Hook. Fl. Bor. Am. i. p. 191.
- 20. Potentilla nivea, L.—Hook. Fl. Bor. Am. i. p. 195. Onagrarieæ, Juss.
  - 21. Epilobium latifolium, L.—Hook. Fl. Bor. Am. i. p. 205.

## SAXIFRAGEÆ, Juss.

22. Saxifraga oppositifolia, L.—Hook. Fl. Bor. Am. i. p. 242.

- i. p. 50.
- r. Am. i.
- . Am. i.
- i. p. 87.
- . Am. i.
- . ...... ..
- Fl. Bor.
- Fl. Bor.
- Fl. Bor.
- Fl. Bor.
- Fl. Tab.
- Am. i.
- . Am. i.
- r. Am. i.
- i. p. 195.
- . Am. i.
- or. Am.

- 23. Saxifraga cæspitosa, L.—Hook. Fl. Bor. Am. i. p. 244.
- 24. Saxifraga *Hirculus*, L.—Hook. Fl. Bor. Am. i. p. 252.
- 25. Saxifraga tricuspidata, L.—Hook. Fl. Bor. Am. i. p. 254.

## COMPOSITÆ, Juss.

- 26. Nardosmia corymbosa, Hook. Fl. Bor. Am. i. p. 307 (Tussilago corymbosa, Br.)
- 27. Achillæa millefolium, L.—Hook. Fl. Bor. Am. i. p. 318.
- 28. Chrysanthemum arcticum, L.—Hook. Fl. Bor. Am. i. p. 319.
- 29. Pyrethrum inodorum, Sm. Hook. Fl. Bor. Am. i. p. 320.
- 30. Senecio aureus, L.—Hook. Fl. Bor. Am. i. p. 333. var. nanus.
- 31. Arnica montana, L.—

  Bor. Am. i. p. 330.

## CAMPANULACEÆ, Juss.

32. Campanula *uniflora*, L.—Hook. Fl. Bor. Am. ii. p. 29.

## ERICEÆ, L.

- 33. Ledum palustre, L.—Hook. Fl. Bor. Am. ii. p. 44.
  —var. α. angustifolium; and var. β. latifolium.
- 34. Azalea procumbens, L.—Hook. Fl. Bor. Am. ii. p. 44.
- 35. Rhododendron Lapponicum, Wahl.—Hook. Fl. Bor. Am. ii. p. 43.
- 36. Vaccinium Vitis Idea, L. Hook. Fl. Bor. Am. ii. p. 34.

## MONOTROPEÆ, Nutt.

37. Pyrola rotundifolia, L.—Hook. Fl. Bor. Am. ii. p. 46.

## BORAGINER, Juss.

38. Lithospermum maritimum, Lehm.—Hook. Fl. Bor. Am. ii. p. 86.

#### SCROPHULARINEÆ, Juss.

- 39. Castilleja pallida, Benth.—Hook. Fl. Bor. Am. ii. p. 105.
- 40. Bartsia alpina, L.—Hook. Fl. Bor. Am. ii. p. 106.
- 41. Pedicula.: Wlassoviana, Stev.—Hook. Fl. Bor. Am. ii. p. 107.
- 42. Pedicularis *Lapponica*, L.—Hook. Fl. Am. ii. p. 108.
- 43. Pedicularis Sudetica, Willd.—Hook. Fl. Bor. Am. ii. p. 109.
- 44. Pedicularis flammea, L.—Hook. Fl. Bor. Am. ii. p. 110.
- 45. Pedicularis euphrasioides, Stev.—Hook. Fl. Bor. Am. ii. p. 108.

## PRIMULACEÆ, Juss.

- 46. Androsace septentrionalis, L.—Hook. Fl. Bor. Am. ii. p. 119.
- 47. Primula *Hornemanniana*, Lehm.—Hook. Fl. Bor. Am. ii. p. 120.

## Polygoneæ, Juss.

48. Polygonum viviparum, L.—Hook. Fl. Bor. Am. ii. p. 130.

## AMENTACEÆ, Juss.

- 49. Salix Richardsoni, Hook. Fl. Bor. Am. ii. p. 147, Tab. 182.
- 50. Salix vestita, Ph.—Hook. Fl. Bor. Am. ii. p. 152.
- 51. Salix Arctica, Br.-Hook. Fl. Bor. Am. ii. p. 152.
- 52. Betula glandulosa, Mx.—Hook. Fl. Bor. Am. ii. p. 156.
- 53. Betula nana, L.-Hook. Fl. Bor. Am. ii. p. 156.

## MONOCOTYLEDONES.

## MELANTHACEÆ, Br.

ook. Fl.

or. Am. ii.

i. p. 106.

Fl. Bor.

Am. ii.

Fl. Bor.

r. Am. ii.

Fl. Bor.

Fl. Bor.

Fl. Bor.

r. Am. ii.

i. p. 147,

i. p. 152.

ii. p. 152.

r. Am. ii.

. p. 156.

Tofieldia palustris, Huds.—Hook. Fl. Bor. Am. ii.
 p. 179.

## ORCHIDEÆ, Juss.

- Platanthera obtusata, Lindl.—Hook. Fl. Bor.
   Am. ii. p. 196, Tab. 199.
- Platanthera rotundifolia, Lindl.—Hook. Fl. Bor. Am. ii. 200, Tab. 201.

#### CYPERACEÆ, Juss.

- 57. Carex dioica, L.-Hook. Fl. Bor. Am. ii. p. 208.
- 58. Carex fuliginosa, Sternb. and Hoppe.—Hook. Fl. Bor. Am. ii. p. 224.
- 59. Eriophorum capitatum, Host,—Hook. Fl. Bor. Am. ii. p. 231.
- 60. Eriophorum polystachyon, L.—Hook. Fl. Bor. Am. ii. p. 231.

# Collected between Churchill and Repulse Bay.

## DICOTYLEDONES.

## RANUNCULACEÆ, Juss.

1. Ranunculus affinis, Br. — Hook. Fl. Bor. Am. i. p. 12, Tab. 6 A.

## PAPAVERACEÆ, Juss.

- 2. Papaver nudicaule, L.—Hook. Fl. Bor. Am. i. p. 34.
- 3. Arabis petræa, Lam. Hook. Fl. Bor. Am. i. p. 42.
- 4. Cardamine pratensis, L.—Hook. Fl. Bor. Am. i. p. 45.
- 5. Draba alpina, L.-Hook. Fl. Bor. Am. i. p. 50.

6. Eutrema Edwardsii, Br.—Hook. Fl. Bor. Am. i. p. 67.

#### CARYOPHYLLEÆ, Juss.

- 7. Silene acaulis, L.—Hook. Fl. Bor. Am. i. p. 89.
- 8. Lychnis apetala, L.-Hook. Fl. Bor. Am. i. p. 94.
- 9. Stellaria Edwardsii, Br.—Hook. Fl. Bor. Am. i. p. 96. Tab. 31.
- 10. Cerastium alpinum, L.—Hook. Fl. Bor. Am. i. p. 104.

#### LEGUMINOS Æ, Juss.

- 11. Oxytropis campestris, De Cand.—Hook. Fl. Bor. Am. i. p. 146.
- 12. Oxytropis *Uralensis*, De Cand.—Hook. Fl. Bor. Am. i. p. 145.
- 13. Phaca astragalina, De Cand.—Hook. Fl. Bor. Am. i. p. 145.

#### Rosaceæ, Juss.

- 14. Dryas integrifolia, Vahl,—Hook. Fl. Bor. Am. i. p. 174.
- 15. Rubus Chamæmorus, L.—Hook. Fl. Bor. Am. i. p. 183.
- 16. Potentilla nana, Lehm.—Hock Fl. Bor. Am. i. p. 194.

## ONAGRARIEÆ, Juss.

17. Epilobium latifolium, L.—Hook. Fl. Bor. Am. i. p. 205.

## SAXIFRAGEÆ, Juss.

- 18. Saxifraga oppositifolia, L.—Hook. Fl. Bor. Am. i. p. 242.
- 19. Saxifraga caspitosa, L.—Hook. Fl. Bor. Am. i. p. 246.
- 20. Saxifraga cernua, L.-Hock. Fl. Bor. Am. i. p. 246.
- 21. Saxifraga rivularis, L.—Hook. Fl. Bor. Am. i. p. 246.

Am. i.

. 89. p. 94.

. Am. i.

Am. i.

l. Bor.

l. Bor.

. Bor.

Am. i.

Am. i.

Am. i.

Am. i.

Am. i.

Am. i.

p.246.

Am. i.

22. Saxifraga *Hirculus*, L.—Hook. Fl. Bor. Am. 1. p. 252. and var. *bi-triflora*.

23. Saxifraga tricuspidata, L.—Hook. Fl. Bor. Am. i. p. 253.

COMPOSITÆ, Juss.

24. Leontodon Taraxacum, L.—Hook, Fl. Bor. Am. i. p. 296.

 Chrysanthemum integrifolium, Rich.—Hook. Fl. Bor. Am. i. p. 319, Tab. 109.

26. Erigeron uniflorus, L.—Hook. Fl. Bor. Am. ii. p. 17. Campanulace E., Juss.

27. Campanula uniflora, L.—Hook. Fl. Bor. Am. ii. p. 29.

ERICEÆ, Juss.

.28. Andromeda tetragona, L.—Hook. Fl. Bor. Am. ii. p. 38.

29. Ledum palustre, L.—Hook. Fl. Bor. Am. ii. p. 44. var. angustifolium.

DIAPENSIACEÆ, Lindl.

30. Diapensia Lapponica, L.—Hook. Fl. Bor. Am. ii. p. 76.

BORAGINEÆ, Juss.

31. Lithospermum maritimum, Lehm.—Hook. Fl. Bor. Am. ii. p. 36.

SCROPHULARINE Æ, Juss.

32. Pedicularis *hirsuta*, L.—Hook. Fl. Bor. Am. ii. p. 109.

33. Pedicularis Langsdorffii, Fisch.—Hook. Fl. Bor. Am. ii. p. 109.

PLUMBAGINEÆ, Juss.

34. Statice Armeria, L.-Hook. Fl. Bor. Am. ii. p. 123.

AMENTACEÆ, Juss.

35. Salix Myrsinites, L.-Hook. Fl. Bor. Am. ii. p. 151.

36. Salix Arctica, Br.-Hook. Fl. Bor. Am. ii. p. 152.

#### MONOCOTYLEDONES.

JUNCEÆ, Juss.

37. Luzula hyperborea, Br.—Hook. Fl. Bor. Am. ii. p. 188.

CYPERACE E., Juss.

- 38. Carex membranacea, Hook. Fl. Bor. Am. ii. p. 220.
- 39. Eriophorum polystachyon, L.—Hook. Fl. Bor. Am. ii. p. 231.

GRAMINEÆ, Juss.

- 40. Alopecurus alpinus, L.—Hook. Fl. Bor. Am. ii. p. 234.
- 41. Hierochloe *alpina*, Ræm. et Sch.—Hook. Fl. Bor. Am. ii. p. 234.
- 42. Colpodium latifolium, Br. Hook. Fl. Bor. Am. ii. p. 238.
- 43. Poa Arctica, Br.-Hook. Fl. Bor. Am. ii. p. 246.
- 44. Festuca brevifolia, Br.—Hook. Fl. Bor. Am. ii. p. 250.
- 45. Elymus arenarius, L.—Hook. Fl. Bor. Am. ii. p. 255.

Plants collected between REPULSE BAY and CAPE
LADY PELLY.

## DICOTYLEDONES.

RANUNCULACEÆ, Juss.

1. Ranunculus Lapponicus, L.—Hook. Fl. Bor. Am. i. p. 16.

PAPAVERACEÆ, Juss.

2. Papaver nudicaule, L.—Hook. Fl. Bor. Am. i. p. 34.

CRUCIFERE, Juss.

lm. ii.

m. ii.

· Bor.

lm. ii.

. Bor.

Bor.

. 246.

m. ii.

m. ii.

PΕ

r. Am.

Am. i.

- 3. Cardamine pratensis, L.—Hook. Fl. Bor. Am. i. p. 44.
- 4. Draba alpina, L.-Hook. Fl. Bor. Am. i. p. 50.
- 5. Draba stellata, Jacq.—Hook. Fl. Bor. Am. i. p. 53. CARYOPHYLLEÆ, Juss.
  - 6. Stellaria humifusa, Rottb.—Hook. Fl. Bor. Am. i. p. 97.
  - 7. Cerastium alpinum, L.—Hook. Fl. Bor. Am. i. p. 104.

LEGUMINOSÆ, Juss.

- 8. Oxytropis *Uralensis*, De Cand.—Hook. Fl. Bor. Am. i. p. 145.
- 9. Oxytropis campestris, De Cand.—Hook. Fl. Bor. Am. i. p. 147.

Rosace E, Juss.

- Dryas integrifolia, Vahl,—Hook. Fl. Bor. Am. i. p. 174.
- 11. Potentilla nana, Lehm.—Hook. Fl. Bor. Am. i. p. 190.

ONAGRARIEÆ, Juss.

12. Epilobium latifolium, L.—Hook. Fl. Bor. Am. i. p. 204.

SAXIFRAGEE, Juss.

- 13. Saxifraga oppositifolia, L.—Hook. Fl. Bor. Am. i. p. 242.
- 14. Saxifraga cernua, L.—Hook. Fl. Bor. Am. i. p. 245.
- 15. Saxifraga rivularis, L.—Hook. Fl. Bor. Am. i. p. 246.
- Saxifraga nivalis, L. Hook. Fl. Bor. Am. i. p. 248.
- Saxifraga foliolosa, Br.—Hook. Fl. Bor. Am. i. p. 251.

18. Saxifraga *Hirculus*, L.—Hook. Fl. Bor. Am. i. p. 252.

#### COMPOSITE, Juss.

- 19. Leontodon *Taraxacum*, L.— Hook. Fl. Bor. Am. i. p. 296.
- 20. Pyrethrum inodorum, Sm.—Hook. Fl. Bor. Am. i. p. 320.
- 21. Arnica montana, L.—β. angustifolia, Hook, Fl. Bor. Am. i. p. 330.
- 22. Erigeron uniflorus, L.—Hook. Fl. Bor. Am. ii. p. 17.

#### ERICEÆ, Juss.

23. Andromeda tetragona, L.—Hook. Fl. Bor. Am. ii. p. 38.

#### MONOTROPEE, Nutt.

24. Pyrola rotundifolia, L.—Hook. Fl. Bor. Am. ii. p. 46.

## SCROPHULARINEÆ, Juss.

25. Pedicularis hirsuta, L.—Hook. Fl. Bor. Am. ii. p. 109.

## AMENTACEÆ, Juss.

26. Salix Arctica, Br.—Hook. Fl. Bor. Am. ii. p. 152.

#### MONOCOTYLEDONES.

## JUNCEÆ, Juss.

27. Yuzula hyperborea, Br.—Hook. Fl. Bor. Am. ii. p. 188.

## CYPERACEÆ, Juss.

- 28. Carex dioica, L.-Hook. Fl. Bor. Am. ii. p. 208.
- 29. Carex membranacea, Hook. Fl. Bor. Am. ii. p. 220.
- 30. Carex caspitosa, L. Hook. Fl. Bor. Am. ii. p. 217.

- lm. i.
- Bor.
- Am. i.
- , Fl.
- m. ii.
- lm. ii.
- .m. ii.
- m. ii.
- . 152.
- m. ii.
- 208.
- n. ii.
- m. ii.

- 31. Carex ustulata, Wahl.—Hook. Fl. Bor. Am. ii. p. 224.
- 32. Eriophorum capitatum, Host, Hook. Fl. Bor. Am. ii. p. 231.
- GRAMINEÆ, Juss.
  - 33. Hierochloe *alpina*, Ræm. and Sch.—Hook. Fl. Bor. Am. ii. p. 234.
  - 34. Colpodium latifolium, Br. Hook. Fl. Bor. Am. ii. p. 238.
  - 35. Dupontia Fischeri, Br.—Hook. Fl. Bor. Am. ii. p. 242.
  - 36. Poa Arctica, Br.-Hook. Fl. Bor. Am. ii. p. 246.
  - 37. Poa angustata, Br. Hook. Fl. Bor. Am. ii. p. 246.
  - 38. Poa alpina, L.-Hook. Fl. Bor. Am. ii. p. 246.

## SPECIMENS OF ROCKS,

- Described by James Tennant, Esq., Professor of Mineralogy in King's College, London.
- Cape Lady Pelly, 67° 30' N. 88° W. Gneiss.
- NEAR POINT HARGRAVE, 67° 25' N. 87° 35' W. Gneiss.
- CAPE T. SIMPSON, 67° 22' N. 87° W.

Gneiss with chlorite.

Mica-slate.

Mica-slate, with indistinct crystals of precious Garnets.

ISTHMUS connecting Ross's Peninsula with the Continent. Felspar.

SIMPSON'S PENINSULA, 68° 1' N. 88° 20' W.

Compact argillaceous Limestone.

A HILL on the western shore of Halkett's Inlet, 69° 14' N. 90° 50' W.

Cellular Quartz, coloured by oxide of Iron.

Mica-slate full of Garnets.

HELEN ISLAND, one of the Harrison Group in Pelly Bay, 68° 54' N. 89° 52' W.

Felspar-red colour.

Gneiss; the Felspar, Mica, and Quartz distinctly stratified.

Gneiss; the Felspar red and greatly predominating. Beacon Hill, near Fort Hope, 66° 32′ N. 86° 56′ W.

Granite.

Ditto, with a small quantity of Mica; the Felspar red, and constituting four-fifths of the mass.

Gneiss, with veins of red Felspar running diagonally to the stratification.

Mica-slate.

NORTH POLE RIVER.

Mica-slate.

Ditto, with veins of Quartz.

Gneiss.

Ditto, the Felspar red and greatly predominating.

Ditto, the Felspar very friable.

Quartz rock with Felspar.

Argillaceous Limestone, compact.

NORTH POLE LAKE, 66° 40′ N. 87° 2′ W.

Gneiss.

Mica-slate.

REPULSE BAY, 66° 32' N. 86° 56' W.

Quartz, coloured by oxide of Iron, and containing minute particles of Gold.

MELVILLE PENINSULA, 68° 27' N. 85° 24' W.

. Hornblende-slate.

MUNRO INLET.

Granite, the Felspar greatly predominating.

ISLAND near the north point of Rankin's Inlet.

Quartz, enclosing chlorite and Copper Pyrites.

Talcose-slate.

Carbonate and silicate of Copper, with Copper Pyrites on argillaceous slate.

Ditto, with a thin coating of green carbonate of Copper.

Mica-slate.

Chlorite-slate, friable.

Ditto, with very thin veins of Calcareous Spar running diagonally in stratification.

ISLAND near the south point of Rankin's Inlet.

Quartz and Iron Pyrites; the latter crystallized in cubes, the faces of which are not above one-sixteenth of an inch.

Quartz, with Iron Pyrites, and superficially coloured by oxide of Iron.

Hornblende-slate.

Mica-slate.

Chlorite-slate.

tinctly

y Bay,

14' N.

W.

ing.

'elspar s. onally

onany

g.

aining

Dip of the needle and force of magnetic attraction at various stations along the west shore of Hudson's Bay, and at Fort Hope, Repulse Bay.

Variation of Compass.	deg. mi. sec.											
Therm.	deg. mi. +31 0	+25 0	+25 0	+33 0	+25 0	+30	1 4 0	-13 0	0 9 -	0 8 +	-19 0	0 0
Time of 10 Vibrations.	Needle No. 2 deflected, 20 deg. from dip.											
	÷ 0	0	0	0	2	4	7	c,	64	63	2	63
Dip Mean.	deg. mi. see. 83 47 0	43	37	41	42	43	48	42	54	43	43	48
	deg.	83	83	83	83	83	83	83	83	83	83	83
	A.M.	2	30 г.м.	. M.		2		2	8	2	2	2
Times.	. i.	0	30	0 A.M.	0	30	30	30	30	30	30	30
-		6	63	6	6	6	6	6	6	6	6	6
	345								•			
Date.	5 Nov. 1845	ž	2	2	2	2	2	2	Dec.	8	2	2
	5 No	8	12	15	19	22	56	53	3 D	9	10	13
ge	٥ پود	0			0							
ngitu W.	deg. mi. sec. 92 26 0	56	2	2	56	2	:		2	2	:	2
Longitude W.		92			92							
ge	dog. mi. ecc.	0			0							
Latitude N.	. mi.	0	:	2	0		2		2	2		2
-	deg. 57	57			57							
tion.	York Factory											
Name of Station.	ory											
ne of	Fact	2	2	2	2	2	2	2	Σ	2		2
Na	ork ]											
	آخز											

Variation of Compass.	deg. mi. sec.													
Therm.	dep. mi.		-23 0	+ 7 0	+20 0	+50	+ 7 0	-20	-10 0	+23 5	+15 0		227	
Time of 10 Vibrations.	Needle No. 2 deflected, 20 deg. from dip.											~~		,
Dip Mean.	deg. mi. sec.	39	83 45 5	83 46 0	83 46 1	83 47 0	83 45 5	83 43 9	83 44 8	83 41 7	83 45 8	83 45 8	83 50 5	83 45 5
Times.	A. mi. 9 35 A.W.	9 30 "	10 10 %	10 30 "	10 30 "	10 30 ",	10 30 ,,	10 30 "	10 30 "	10 30 "	10 30 "	10 0 A.M. 3 0 P.M.	10 0 A.M. 3 0 P.M.	10 0 A.M.
Date.	17 Dec. 1845	20 ,,	24 ,,	31 "	3 Jan. 1846	7 "	10 ,,	14 "	21 "	24 "	. 38	31 ,, {	4 Feb. " {	7 " 2
Longitude W.	deg. mi. sec. 92 26 0	*	,	•										
Latitude N.	deg. mi. sec. 57 0 0	£		:	*	°,				ů				
Name of Station.	York Factory	33					6					:		:

9 30 ,,

Variation of Compass.	deg. mi. 41°C.													
Тъетв.	deg. mi 5 0 -11 3	0 0 8 		$\frac{-11}{+6}$			+ 6 5 + 4 0						0 0 0 0 ++	
Time of 10 Vibrations.	Needle No. 2 deflected, 20 deg. from dip. {		~~	~~	~~	<b>~~</b>	<u> </u>	~~	~~	~~	~~	~~	~~	~~
a i	မွ ထ	9 =	9	0	6	7	7-1	2	9	6	9	7	0	8
Dip Mean.	deg. mi. 83 44	83 41 83 38	83 36	83 41	83 40	83 39	83 44	83 42	83 44	83 40	83 39	83 37	83 47	83 43
Times.	й. ті. 10 0 а.м. 3 30 г.м.	30		30 30		္က င္က	9 9 9	30 40				စ္က ဓ္က	<b>9</b> €	
ته	1846	·~~	~~	~~	~~	~~	*	~~	<b>~~</b>	~~	~~	~~	·~~	·~~
Date.	Feb. 1846	•	*	•	~~ :	*	Mar. " {	•	~~ 2	~~ :	•	:	;	
	11 Feb. 1846	14 ,, \$	38 " 8I	21 " {	25 ", 25	28 ,, \$2	4 Mar. " {	~ · ·	11 " 11	14 ,, \$	18 " §	21 " 2	25 ,, {	28 " \$
	deg. mi. sec. 92 26 0 11 Feb. 1846						" 4 Mar. " {		, 11 , <					
Latitude Longitude Date.	mi, ecc. 26 0	14	18	21	35	28		7	n	14	18	21	25	28

0000 8 8 000 ++++

25

5 5

2

:

Variation of Compass.	deg. mi. sec.													
Therm.	dey. mi. + 8 0 + 15 0	+35 0	+410	1 9 5	+ 60 0	++45 0		++43			+36 0	+49 0	0 09+	000
Time of 10 Vibrations.	Needle No. 2 deflected, 20 deg. from dip. §				~~		Ther. +41° 0'	Zls34 Ther. +46° 0'	21523	Ther. +66° 0'	Ther. +43° 0'	21s13	Ther. +61° 0'	21s-14
Dip Mean.	deg. mi. sec. 83 42 8	83 45 2	83 40 6	63 35 7	83 40 2	63 38 6	83 35 5	83 38 0	83 38 5	83 37 9	93 30 0	84 46 4	84 50 8	84 43 9
Times.		9 30 A.M. 3 30 P.M.	9 <del>6</del>	9 35 A.M. 3 30 Р.M.	9 9 9	10 30 д.м. 3 35 г.м.	10 0 А.М. 3 30 Р.М.	45 30	9 30 А.м.	9 30 A.M. 3 30 Р.М.	9 35 A.M. 3 35 P.M.	3 45 г.м.	9 47 A.M. 3 35 P.M.	30
Date.	1 April 1846	. 4	II " II	15 ,, 51	., 81	22 ,, 5	25 " 5	29 " 5	2 May " \$	9	Je " 91	20 June "	29 " 5	I July " §
Longitude W.	deg. mi. sec. 92 26 0		*			•	ŗ	2				92 20 0	94 14 0	:
Latitude N.	deg. mi. sec.	*	· ·	ŗ					:	:	•	58 2 0	58 43 50	
Name of Station.	York Factory	"				••				**	*	Creek	Churchill	•

Variation of Compass.	deg. mi. sec.												West	Ge OF 70
Therm.	deg. mi.			+58 0 +52 0		+52 0	+52 0		+830	+53 0		+52 0		+ 6 0 + 10 0
Time of 10 Vibrations.	Needle No. 2 deflected, 20 deg. from dip.		,	~~	Ther. +54° 0'	Ther.+65° 5′ 21s03		Ther. +57° 5′ 5		,		Ther.+52° 0′ 21s8	~~	Ther.+10° 5′ 5′ 5′ 22s66 (
Dip Mean.	deg. mi. sec. 84 44 5	86 18 3		87 16 3	86 36 5	87 10 6		88 16 7				88 27 1	87 51 5	88 11 4
Times.	A. mi. 8 10 P.M.	10 45 а.м.	3 0 г.м.	5 15 г.м.	Noon.	4 5 р.м.	11 35 л.м.	11 15 а.м.	2 40 P.M 3 15 P.M.	6 20 P.M. 6 50 P.M.		5 30 р.м.	11 15 A.M. 2 0 P.M.	9 45 A.M. 2 15 P.M.
Date.	4 July 1846	<b>"</b>	<b>x</b> &	12 "	18 "	21 "	22 "	27 "	28 " \$	31 " [8	3 Aug. "		18 Nov. " \$	31 " 25
Longitude W.	deg. mi. sec. 94 14 0	2		*	0 0 88		87 10 0	*		•	•	2	86 56 0	
Latitude N.	deg. mi. sec. deg. mi. 58 43 50 94 14	61 9 42	"		64 6 0	65 10 0	65 15 36	66 32 0		•	2	2	66 32 0	•
Name of Station.	Churchill	Knapp's Bay	2	•	**	Near Wager River	•	Repulse Bay	Flett's Portage	Descent Portage	Cape Lady Pelly	3 Miles N.W. of do.	Fort Hope	*

Ther. +10° 5′ 5 22s.-66

Fort Hope

2

Variation of Compass.	dea. mi ve											
Therm.	deg. mi.	-21		999		) 	° 87 5	122	1280	98		-25 0 +25 0
Time of 10 Vibrations.	Needle No. 2 deflected,	S dim wife of the car.	Ther. + 9° 0′ 5	0-527								~
G-11		6	6	က	7	က	5	6	5			0
Dip Mean.	deg. mi.	88 8	88 13	88 13	88 12	88 16	88 17	88 10	88 13			83 47
Times.		2 16 Р.М.	10 0 A.M. 2 0 P.M.	10 10 A.M. 2 5 P.M.	10 0 A M. 2 20 P.M.	10 0 A.M. 2 0 P.M.	10 10 A.M. 2 30 P.M.	9 50 A.M. 2 10 P.M.	9 50 A.M. 2 10 P.M.	9 50 A.M. 2 15 P.M.	12 5	222
Date.	;	25 Nov. 1846	5 Dec. " \$	12 " 21	16 " <b>%</b>	23 "	2 Jan. 1847 }	10 Feb. " {	13 " 81	27 . 71	24 " \$	18 Sept. " }
Longitude W.	deg. mi.	0 00 00	"			3	•	2	,	2	s	92 26 0
Latitude N.	-	0 25 00	£		•	8	•	2	•	8	"	57 0 0
Name of Station.	Fort Hone	•••••					•					York Factory

224 FORT HOPE, REPULSE BAY.—Abstract of

Day of the Month.	Temperatu taken ei four hou	re of the A ght times i	tmosphere in twenty-	Prevailing Winds.	
N	Highest.	Lowest.	Mean.	Direction.	Force.
1	deg.m. +35	deg.m. +27	+29.7	E.S.E	2-4
2	+37	+27	+31	E.S.E.	5-4
3	+36	+25	+31	EVble.	9-1
4	+34	+28	+30.3	E. by S.	8
5	+42	+26	+32.7	0.—N.N.W.	0-7
6				N.	6
7	+31	+25	+27	N.	6
8	+35	+26	+30.5	N.N.W.	6
9				N.N.W.	6
10	+32	+30	+31.3	N.N.WOS.E.	4-5
11	+34	+31	+32.5	E. by S.	10-8
12				E. by S.—S. E. by E.	9-5
13				S.W. by S.—S.W.	5—9
14					
15	+45	+45	+45	S.S.E.	4
16	+34	+25	+28.7	VbleOE. by N.	1-2
7	+32	+24	+28	W.	2-3
18	+29	+26	+27.7	N.W.—W.N.W.	6-7
19	+33	+26	+29.7	W.N.W.—O.—E.	9-0
20	+32	+24	+28	N.N.W.	5-4
21	+36	+24	+29.3	N.—O.—E.	0 3
22	+31	+23	+27.7	N. by W.	5-6
23	+28	+16	+22.3	W.N.W.	3-4
24	+42	+21	+29.3	Vble.	1-0
5	+30	+16	+24.3	Vble.	0-2
26	+30	+26	+23	E.N.E.	8-9
27	+26	+24	+25	N. by W.	5-6
8	+26	+20	+22.7	N.N.W.	7-6
9	+24	+22	+23	W.N.W.	4
10	+22	+18	+19.7	Vble.—S. E. by E.	1-4
	ļ		714.4		
			+28.57		1

Force.

5-4 9-1

0-7
6
6
6
6
4-5
10-8
9-5
5-9

1-2 2-3 6-7 9-0 5-4 0 3 5-6 3-4 1-0 0-2 8-9 5-6 7-6

# Meteorological Journal for September, 1846.

T	rometer and hermometer attached.	Remarks on the Weather, &c.
Baro	m. Thermo	
	.	c. c. o. Solar balo with parhelia.
••••	•   ••••	c. c. c.
••••	•	s. b. c.
		c. c. c. p. of sleet.
••••		c. c. o. Full moon.
		p. s. o.
<b></b>		p. s. c.
		c. p. s.
• • • •	••••	c. p. s.
	• • • •	c. b. c. o.
	••••	s. c. s. c. b. much drift,
		o. c. c. ( last quarter.
		b. c.
	İ	
<b> </b>		c. p. s.
		c. c. c.
		b. c.
		O. S. S.
	<b> </b>	s. s.
		s. o. cs.
		C. C. C.
••••		s. s. b. Aurora visible to the southward at 8 P M.
••••		b. b. c.
		o. b. c. o.
• • • •		c. o.
••••		S. S. S.
• • • •		s. drifting.
••••		p. so. drifting.
		b c.
••••		h. b. s.
		P
	1	•

226
FORT HOPE, REPULSE BAY.—Abstract of

Day of the Month.	Temperati taken e four hou	ure of the A ight times irs.	tmosphere in twenty-	Prevailing Winds.	
Day	Highest.	Lowest.	Mean.	Direction.	Force.
1	deg.m. +27	deg.m. +25	deg.m. +26	Vble S.W.—N.W.	1-5
2	+25	+16	+21	N.W.	8
3	+24	+10	+18	Vble. E. by S.	1-5
4	+38	+38	+38	S.E. by E.	4
5	+37	+30	+33	Е.	2-4
6	+33	+28	+30.3	N.E.	3-4
7	+30	+28	+29	N.E.	4-3
8	+28	+25	+26.3	N.—N.N.W.	4-5
9	+22	+21	+21.5	N.W.—O.—Vble.	3-0-2
10	+27	+26	+26.5	Е.	8-9
11	+32	+28	+30	N.E.—O.	1-0
12	+27	+25	+25	N. by W.	7-9
13	+29	+27	+28.1	N. by W.	8-9
14	+26	+13	+23.2	N.	10-11
15	+12	+10	+11	N. by W.	10-11
16	+ 5	0	+ 2.6	N.N.W.	7-4
17	+ 3.5	_ 1	+ 0.8	N.N.W.	7-8
18	+ 6	- 0.8	+ 1.7	S.W.W.—W.N.W.	4-6
19	+ 2	4.8	- 0.7	N.—N.N.W.	5-9
20	+ 3	- 2.5	_ 0.3	N.W.	10-11
21	_ 2.8	-10	- 6	N WN.W.byN.	7-11
22	- 4.5	15	- 8.1	N.W. Vble. S.W.	0-2
23	+ 5.3	- 0.5	+ 3	N.W. by WN.W. by N.	35
24	- 0.	- 6.4	<b>— 4.2</b>	N.W.byW - N.W.	4-5
25	+ 4.5	- 6.2	1.8	N.W. by N.	5
26	- 7.3	-10.2	- 8.5	N.W.—N.W. by N.	4-6
27	<b>-</b> 6.	15	-10.6	N.W. by N.—N.W.	0-3-5
28	- 1.8	-11.8	- 6.4	N.W. & N.N.W.	0-4
29	+10	+ 3.1	+ 8.4	S.S.E. S.—calm.	0-2-4
30	+25.3	+21	+23.4	S.S.E.—S.W.—W. by N.	2-8
31	+10	0	+ 5.2	S. N.W. W.S.W. N.N.W.	1-4
		1	389.4		
		:	+12.56		

Force.

1-5 8 1-5 4 2-4 3-4 4-3 4-5 3-0-2 8-9 1-0 7-9 8-9 10-11 10-11 7-4 7-8 4-6 5-9 10-11 7-11 0-2 3--5 4-5 5 4-6 0-3-5 0-4 0-2-4 2-8 1-4

# Meteorological Journal for October, 1846.

T	rometer and hermometer attached.	Remarks on the Weather, &c.
Baro	m. Thern	
		s. ps.
•••	•   ••••	b. c. drifting.
• • • •	•   ••••	h. p. s. o. s.
	•   ••••	h. p. r.
• • • • •	•   ••••	h. wet.
••••		h. p. s. o. p. s.
••••	• • • • •	h. p. s.
• • • •		c. o. o.
••••		հ. շ. շ.
••••		s. drifting.
••••		S. S. S.
••••		s. with much drift.
29.338	+49	s. and much drift.
29,431	+46.3	s. and drift.
29.690	+44	s. much drift.
29.605	+30.5	h. c. ; drift; haze and some drift-parhelia; have with scale
29.719	+32.8	h. c.; drift; haze and some drift—parhelia; haze with scaly snow; faint aurora to the S. and S. by E. alt. 12°. h. c., much drift; aurora to the S.S.E. parallel to the horizon alt. 12°.
29.641	+31.5	b. c., drift; cirrus; some faint streaks of aurora to the W.
29.662	+29	b. c., drifting: solar halo with prismetic
29.842	+29.5	snow and much drift.
29,959	+30.5	b. c., much drift; at 8 p.m. several streaks of faint aurora ex-
29.828	+28.5	rays in different parts of the heavens.
29.919	+32	f. o. f. o. s. o. s. b. c. f. s.
9.974	+31	b. c. o. drifting.
0.023	+29	o. drifting.
0.062	+29.3	o. m. b. c. drifting.
0.47	+26.5	b. c. m., some faint streaks of aurore in and
0.505	+26.	b. C., a few clouds near horizon.
0.119	+30.3	aurora to the S.E. and N.W.
9.078	+39.7	c. s. b. c. s. o. m. b. c., cirrus extending from S.S.E. to N.N.W., resembling much the aurora. Lunar halo.  o. m. o. s. b. c. o. drifting.
0.094	+34.3	b. b. c. c., solar halo; cirrus; 120 lunar distances were observed from Jupiter and at. Aquilse, E. and W. of the moon.  Lunar halo diam. 40° or 50°.

228

FORT HOPE, REPULSE BAY .- Abstract of

Day of the Month.	Temperati taken ei four hou	re of the A ght times i	tmosphere n twenty-	Prevailing Winds.	
Day	Highest.	Lowest.	Mean.	Direction.	Force.
1	deg.m. +18	deg.m. - 3.0	deg.m. + 8.5	W.N.W. N.E. E.	2—7
2	+26.5	+22.3	+24.4	S.E. S.E. by E. E. by W.	2-5
3	+27	+25.5	+26.3	S.E. E.S.E.	2-5
4	+26	+21.5	+23.8	S.E.S. S.S.E.	3-5
5	+22	+ 0	+13.2	N. by W. N.W. by W.	2—7
6	<b></b> .5	- 9.5	- 3.5	W.N.W.	3 - 7
7	+11.5	+6	+ 9.7	N. by E.	47
8	+11	+ 5	+ 8.5	N.	47
9	+12.5	+95	+10.9	E.N.E. N.E.	310
10	+28.2	+22.5	+25.6	E.S.E. S. S.S.W.	38
11	+17	+ 2.5	+ 7.5	N.W. N.N.W. W.by N.	58
12	+ 2.3	- 8.5	1	N.N.E. W. N.N.W.	2-5
13	<b>—</b> 6	<b>—</b> 8	<b>-</b> 6.8	N. by W. N.N.W.	48
14	- 4.6	<b>— 8.7</b>	- 6.6	N.N.W. N. N. by W.	3-7
15	+ 4.5	-10.5	- 3.8	Calm. Vble. E.	0-4
16	+17.3	+15	+16.3	E. N.E. N.	1-6
17	+ 7.5	8	+ .25	N. by W.	46
18	4	<b>-</b> 9.2	- 7.1	N.W. by N. Calm S.W.	0-2
19	+21.7	+18	+20.61	S.S.E. S.E. E.	4-7
20	+12	- 8.8	+2.9	Calm. S. by E. N.	0-2
21	+ 4.5	_ 4.2	- 0.9	S. S.E. E.	4-1
22	<b>—</b> 3	_ 4.2	- 3.6	S. by E. W. N.W.	2-6
23	-18.5	-22.5	-19.77	N. by W. N.N.W.	3-5
24	-20.5	-25.2	-22.54	N.N.W.	51
25	-14.5	-24.5	-20.06	N.byE. N.W. N.W.byW.	1-3
26	-17.5	-23.5	-20.7	N.	6-9
27	11.8	-15.5	-13.6	N. by W.	9-10
28	- 5.4	- 8.5	- 6.6	N. by W.	7-9
29	-16.5	-25.3	-20.3	N.N.W. W.N.W.	6-3
30	-17.5	-24.4	-21.	W. W.N.W. N.W.	6-3
			+20.59		
1			+ 0.68		

# tract of

Force.

2-7 2-5 2-5 3-5 2—7 3 – 7 4-7 4-7 3—10 3-8 5-8 2-5 4-8 3-7 0-4 1-6 4--6 0 - 24--7 0-2 4-1 2-6 3-5 5-1 1-3 6--9 9-10 7—9 6-3 6-3

Meteorological	Journal for	November,	1846.
Barometer and			

Barometer and Thermometer attached.		Remarks on the Weather, &c.
Barom	. Thermo	
30.011	.   , 55	b. c. o. s. and drift.
29.715	, , , ,	0. m s. o m. o s.
29.623	, , , , , , , , ,	J 5. U.S.
29.624	1 , 55.5	o. m. bc. o m.
29.796	+41	o. m s. b c. b. drifting. A faint ray of aurora to the S. E.
30.009	+38.8	b. c. drifting. Some faint beams of
29.894	+37.3	N.W., alt. 60°; one ray to the S.E. pointing towards L. zenith.
30.1	+39.5	o. drifting.
39.996	+35.2	o. s. drifting thick.
29.598	+40.2	o s. o. b. c. o. much drift.
29.728	+38	o. s. o. m. b. c. drifting.
30.163	+38.1	b. c. m. b. drifting.
30.214	+34.9	b. m. b. c. m. much drift.
30.39	+36.2	b. m. much drift. Solar halo and parhelia with prismatic colours;
30.239	+37	directed toward the zenith; drifting.
29.963	+38	o. s. b. c. m. drifting.
30.102	+37	0. S. h. c. m. duifting m
30,006 29,573	+33.7 +36.7	b. c. fo. o. m. At 9 A.M. there was a very red sky to the N. westward; sound heard at a great distance
29.420	+36.8	o. s. b. c. dritting.
29.409	+37	o. s. m. o. s. f. b. c. m. At 7 h. 30 m. a faint aurora extending from W. to S.E., alt. 20°; motion rapid; no prismatic colours. o. s. b. c. s. o. f. s. b. m. s.
29.615	+39	b. c. Some faint streaks of aurora, most of them to the S. castward, and pointed towards the horizon
29.918	+33.7	b. m. b. c. Some faint range of authorition.
30.408	+33.7	5 h. 30 m. in different parts of the heavens; drifting. b. c. drifting.
30.573	+30.8	b. b. m. Two faint heams of aurora hearing W.N.W. and pointing towards the zenith a distinct of hearing W.N.W.
30.606	+32	ing towards the zenith; altitude of lower limb 30°. b. m. b. much drift.
29.555	+31	b. m. o. s. drifting. Door drifted up.
29.41	+26.6	o. m. b. c. s. o. s. drifting.
29.894	+27.5	b. c. drifting.
30.354	+26	b. c. m. drifting.
i	- 1	

230
FORT HOPE, REPULSE BAY.—Abstract of

Day of the Month.	Temperat taken four hou	ure of the A	Atmosphere in twenty-	Prevailing Winds.		
Day	Highest.	Lowest.	Mean.	Direction.	Force.	
1	deg.m. -24	deg.m. -27	deg.m. -25.875	Calm. N.E. N.	0-3	
2	-26.7	-30	-28.1	N.E. Calm. N.	1-0	
3	-24.8	-28.5	-26.4	N. by W.	1-4	
4	-24.8	-28	-29.97	N.W. by W. S.S.W.	4-0	
5	-17.3	-21	-19.7	Calm. S. by E. S.S.E.	0-2	
6	- 6.5	-11	- 9.14	E. by S. N.E. N.	5-2	
7	-16.5	-24	19.7	N.	57	
8	-19.5	-25.6	-22.61	N.	9-8	
9	+14	15	+ .03	N.N.W. N.N.E. N.E.	11-5	
10	+17	+14.8	+15.74	N.E. by N. N.E. E.	4-6	
11	+12.7	+ 9.8	+11.6	N. by E. N.N.W. N.W.	4—1	
12	+ 4	- 6	+ .74	S. S.S.E. Calm.	0-3	
13	13	-17	-14.93	N. N. by W.	4-1	
14	_19	-23	20.94	Calm. Vble.	0—2	
15	_ 9	-19	-16.55	N.N.W. N. by W.	1-4	
16	0	_ 3	1.64	N. E.N.E. Calm. Vble.	0-1	
17	<b>–</b> 5	- 9.6	-6.05	Vble. W.N.W.	1-2	
18	- 6	- 8.5	<b>— 7.04</b>	N. by W. W. Vble.	2-1	
19	-14.2	-20	_17.4	N. by W. N.N.W.	5-4	
20	- 8.7	-13	-10.56	S. by W. N. by W. N.	1-4	
21	-20.7	-32.3	-24.83	N.W. Vble. N.	1-2	
22	-30.5	-36.5	_33.4	W. Calm. N. by E.	0-2	
23	-21.4	-26	_23.3	N.N.E. N.E.N.	01	
24	-31	-35.3	_33.13	N.	7—10	
25	-36	-38	_36.83	N. by W.	10—8	
26	-34	-38	-36.46	N. by W. N.	8—11	
27	-30	-30	30	N.	10—11	
28	-30.8	-34.8	-33.01	N. N. by W.	6-4	
29	-24.5	-40	-35	N.W. by W. Vble. N.N.W.	0-5	
30	-25	-32.3	-29.63	N.	6-9	
31	-23	-32.5	-29.25	N. by W. Vble. N.	17	
		i-	597.43			
		-				
1	1	<b>!</b> -	-19.27	ł		

### Meteorological Journal for December, 1846.

tract of

Force.

0-3 1-0 1-4 4-0 0-2 5-2 5-7 9-8 11-5 4-6 4-1 0-3 4-1

0-2

0—1 1—2

5-4 1-4 1-2 0-2 0-1 7-10 10-8 8-11 10-11 6-4 0-5 6-9 1-7

Ther	neter and mometer ached,	Remarks on the Weather, &c.
Barom.	Thermo.	
30.452	+18.75	b. c.
30,237	+19.6	b. c. b. c. m. Lunar halo.
30.886	+16.3	b. c. b. c. m.
30.013	+17	b. c. m.
29.778	+17.6	b. c. m. parhelia with prismatic colours; aurora visible to the south in two arches arising from near the horizon to the zenit.
29.480	+27.5	o. s. b. c.
29.764	+26	b. m. c. drifting.
30.039	+23	b. c. drift.
29.974	+22	s. o. drifting.
29.892	+28.3	s. o. b. c. o. s. drifting.
29.759	+32	0. s. m.
30.016	+26.6	o. m. s. b. m.
30.36	+31	b. m. b. c. The sky to the north had a beautiful lake colourer tint at sunset; the most brilliant display of aurora I have observed this winter, the centre being towards the true sout and gradually rising from an altitude of 12° to 70° or 80°. It was a pale yellowish green colour. Horizottler, the
30.473	+26	b. c. m. Some faint beams of aurora in different parts of the heavens. A very faint aurora to the southward.
	+27	o. m. o. c. o. A very faint aurora; centre true south
30.186	+30.7	0. m.
30.205 30.274	+27.6   +29.3	o. m. b. m. Wind variable from N. to E.; faint aurora to th S.; alt. 10°; centre S.S.W. 30°. o. b. c. m. Aurora faint to the S. by W.
30.245	+27.3	b. c. m. drifting.
30.259	+28	b. c. o. s.
30.268	+29	b. m. Arch of surors sever sever
30.264	+22.3	brightest at western extremity.
30.168	+25.3	b. m. b. c. b. m. s. Speculas of snow falling I amen b.
30.065	+23.6	b. m. much drift.
29.996	+22	b. m. much drift.
29.83	+20	b. c. m. much drift.
29.523	+15.5	b. c. m. much drift.
29.536	+14.3	b. m. b. drifting.
29.603		8.
9.577	+11.6	<ul> <li>b. b. c. A faint halo, centre S., alt. about 20°; wind variable from N. to W. by S.; cirrus clouds; halo round moon.</li> <li>b. c. drifting; much drift.</li> </ul>
9.564		b, c.

232

## FORT HOPE, REPULSE BAY .- Abstract of

Day of the Month.	Temperati taken ei four hou	ire of the A ight times i	tmosphere n twenty-	Prevailing Winds.	
Day	Highest.	Lowest.	Mean.	Direction.	Force.
1	deg.m. -23.5	deg.m. -32	deg.m. -26.96	N.N.W. N.W.byW. N.byW.	1-6
2	-29.5	-33.5	-31.8	N.N.W. N. by W. N.W.	2-5
3	-30.3	32	-31.4	N. by W. Calm. N.N.E.	0-1
4	-31	-34	-32.82	N. Calm. N.	0-2
5	-27.5	30	-28.61	N. 1 W.	5—8
6	-26.5	-31	-28.3	N.N.W.	6-8
7	<b>—40</b>	- 42	-40.9	N.W. Calm. W. N.W.N.	0-1
8	-44	-47	-46.7	N.W. N.N.W. N. by W.	1-7
9	-38	-40	-39	N.	1011
10	-12	-17	-14.5	N.N.W.	10-12
11	-10	10	<b>—</b> 10	N. by W.	7—11
12	—12	—16	—10 —14	N. by W.	7-8
13	-28.5	-33.5	-30.8	N.N.W. N. by W.	6-7
14	_33.8	-36.3	-35.1	N.by W. N. HW. N. by W.	7-5
15	—38	<b>-39.5</b>	-38.7	N. by W. N.W. N.N.W.	2-5
16	-39.3	<b>—41</b>	-37.07	N. by W. N.N.W. N.by W.	26
17	-38	-41	-39.6	N. by W.	7—8
18	<b>—37</b>	-40	-38.95	N.W. by N. N. by W.	2-4
19	-25	-31	-30.6	N.N.W. N.N.W.	9-11
20	14	20	17	N.N.W.	8-10
21	-20.5	-26.5	-23.4	N. by W. N.N.E. N.	2-9
22	14	26	<b>—18.87</b>	N.W. N.N.W.	6—11
23	<u>_10</u>	13	-11.2	N.N.W.	9—11
24	<b>—13</b>	13	-13	N.N.W.	9-11
25	-26.5	-32.5	-29.25	N.N.W.	47
26	-31.5	<b>—37</b>	-34.47	N. Calm. Vble. N.	0-1
27	-29	35	-32.05	N. N. by W.	1-2
28	-33.3	-35.5	-34.65	N. by W.	6-7
29	-36	-42.7	-39.25	N. by W. W.N.W. N.W.	4—1
30	-24.7	-36.5	-28.64	S. by W. Vble. E.	l5
31	-27.5	<b>—35</b>	31.5	N. by W.	4-7
			909		
		-	<u>-29.32</u>		1
	'		29.32	ī	'

## Meteorological Journal for January, 1847.

act of

Force.

1-6 2-5 0-1 0-2

6-8 0-1 1-7 10--11 10-12 7-11 7-8 6-7 7—5 2-5 2--6 7-8 2-4 9-11 8-10 2-9 6-11 9-11 9-11 4-7 0-1 1-2 6-7

4-1

4-7

Therm	ter and ometer ched.	Remarks on the Weather, &c.
Barom.	Thermo.	
29.908	+17	b. c. b. c. s. drifting.
30.128	+16	b. m. b. Faint aurora, centre S.W. by S., alt. 15°; drifting
30.134 30.023	$+18.5 \\ +15.6$	some streaks of aurora to the southward pointing to the zenith b. c. b. Much refraction; thermometer in house +11°; a beau of aurora to the south pointing to the zenith.
	·	b. b. Hills much refracted; aurora faint; centre of arch S. b. W.; alt. 10°; aurora in a narrow line parallel to horizon alt. 4°, extent 70°, centre south.
29.93	+14.6	b.c.m. drifting.
30.04	+14.6	b. m. drifting. A faint aurora extending from S.S.E. acro
29.861	+12.6	b. c. m. Mercury froze after two hours' exposure.
29.8	+11	b. b. drifting.
29.974	••••	Much drift; could not get out to see thermometer, door bein drifted up.
29.139	+ 6	o. o. Much drift; obliged to take the thermometers into the house, as the pillars of snow on which the posts were place were nearly all blown away.
29.193	+10.5	o. b. m. Much drift; a beam of aurora S.E.; alt. 25°.
29.309	+14.5	b. m. Much drift; very faint aurora; centre W. by N.; alt. 10
29.549	+12.3	b. m. drifting; a very faint aurora, centre S.S.W., alt. 16 extent 60° or 70°.
29.588	+13	b. c. m. drift; arch of aurora faint, alt. 11°, centre S.S.W. extent 90°.
29.608	+ 7.6	b. m. c. Streams of hright light shooting from the sun to the a of 5°.
29.67	+ 7	b. c. b. drifting, stratus; arch of aurora faint, centre sout alt. 18°, extent 60°. Centre S.S.W., alt. 12°, extent 90°.
29.887	+13	b. m. drifting. Aurora visible, faint but brightest to the wes
29.245	+ 6	ward; centre S., alt. 60°. b. c. b. c. m. A very faint arch of aurora from N.W. by N. e
29.662	+ 7	tending across zenith. m. o. much drift; door drifted up.
29.472	+11	o. q. much drift.
29.604	+ 9.5	b. m. much drift.
29.445	+ 8	b. m. o s. o. m. q. s. o. q. drifting.
29.273	+ 9.5	o, m. much drift.
29.366	+10	o q. gale all night; much drift.
29.83	+ 8	b. m. drifting; solar halo with parhelia.
30,035	+ 6.3	b. A faint arch of aurora across zenith S.W. and N.E
29.911	+ 4.6	b. c. b. c. s. o. m. o. s.
29.908	+ 7.3	b. m. drifting. Very cold to the sensation; spiculæ of sne falling; a broad band of aurora, the lower edge having a reddi or lake tint, running parallel to the horizon; alt. 2°, cent S.W., extent 70°; some beams of aurora S.E. pointing towar the zenith.
29.954	+ 7.3	b. m.
29.737	+ 5.6	o. b. c. m. s. b. c. s.
	1	b, c. m. Cirrus; drifting.

234
FORT HOPE, REPULSE BAY.—Abstract of

Temperature of the Atmosphere taken eight times in twenty- four hours.    Highest.   Lowest.   Mean.   Direction.	Prevailing Winds.	
1       -29.8       -38.5       -33.65       N.N.W. N.W. W.         2       -30.8       -37.3       -33.73       N.W. Vble. W. Calm. N.         3       -29       -35       -31.53       S.W. Calm. Vble.         4       -19       -26.5       -22.67       Calm. Vble. Calm.         5       -14       -20       -16.71       N.W. by S.         6       -14.7       -22.5       -17.5       N.         7       -22.5       -27       -25.16       Calm. N. by W. Calm.         8       -22.3       -30.5       -26.25       N. by W. N.N.W.         9       -20       -25.5       -21.65       N.W. N.W. N.W. by W.         10       -20       -27       -23.35       N. W. N.W. N. by W.         11       -8.7       -18.3       -11.64       N. by W. N.W. by W.         12       -18       -23.5       -20.25       N. by W.         13       -35.3       -38       -36.83       N.N.W. N. by W.         14       -26       -36.5       -31       N.         15       -37.5       -42       -39.83       N.         16       -36.5       -42       -39.14       N. by W.     <	Force.	
3       -29       -35       -31.53       S.W. Calm. Vble.         4       -19       -26.5       -22.67       Calm. Vble. Calm.         5       -14       -20       -16.71       N.W. by S.         6       -14.7       -22.5       -17.5       N.         7       -22.5       -27       -25.16       Calm. N. by W. Calm.         8       -22.3       -30.5       -26.25       N. by W. N.N.W.         9       -20       -25.5       -21.65       N.W. N.W. N.W. by W.         10       -20       -27       -23.35       N. Vble. N. by W.         11       -8.7       -18.3       -11.64       W.N.W. N. by W.         12       -18       -23.5       -20.25       N. by W.         13       -35.3       -38       -36.83       N.N.W. N. by W.         14       -26       -36.5       -31       N.W.         15       -37.5       -42       -39.83       N.         16       -36.5       -42       -39.14       N. by W.         17       -35.5       -40.5       -38.4       N. N. by W.       N.N.W.         18       -27.5       -25.5       -27.57       N. by W.	6-1	
4       -19       -26.5       -22.67       Calm. Vble. Calm.         5       -14       -20       -16.71       N.W. by S.         6       -14.7       -22.5       -17.5       N.         7       -22.5       -27       -25.16       Calm. N. by W. Calm.         8       -22.3       -30.5       -26.25       N. by W. N.N.W.         9       -20       -25.5       -21.65       N.W. N.W. by W.         10       -20       -27       -23.35       N.W. N.W. N. by W.         11       -8.7       -18.3       -11.64       W.N.W. N. by W.         12       -18       -23.5       -20.25       N. by W.         13       -35.3       -38       -36.83       N.N.W. N. by W.         14       -26       -36.5       -31       N.W.         15       -37.5       -42       -39.83       N.         16       -36.5       -42       -39.14       N. by W.         17       -35.5       -40.5       -38.4       N. N. by W.       N.W.         18       -27.5       -34.5       -30.57       N. N. by W.       N.N.W.         19       -22       -32.5       -27.57       N.	0—1	
5	0-1	
6	0-1	
7         -22.5         -27         -25.16         Calm. N. by W. Calm.           8         -22.3         -30.5         -26.25         N. by W. N.N.W.           9         -20         -25.5         -21.65         N.W. N.W. by W.           10         -20         -27         -23.35         N. Vble. N. by W.           11         -8.7         -18.3         -11.64         W.N.W. N. by W.           12         -18         -23.5         -20.25         N. by W.           13         -35.3         -38         -36.83         N.N.W. N. by W.           14         -26         -36.5         -31         N.W.           15         -37.5         -42         -39.83         N.           16         -36.5         -42         -39.14         N. by W.           17         -35.5         -40.5         -38.4         N. N. by W.         N.W.           18         -27.5         -34.5         -30.57         N. N. by W.         N.N.W.           19         -22         -32.5         -27.57         N. by W.         N.N.W.           20         -22.5         -27.5         -25.3         N. by W.         N.N.W.           21         -19	46	
8       -22.3       -30.5       -26.25       N. by W. N.N.W.         9       -20       -25.5       -21.65       N.W. N.W. by W.         10       -20       -27       -23.35       N. Vble. N. by W.         11       -8.7       -18.3       -11.64       W.N.W. N. by W.         12       -18       -23.5       -20.25       N. by W.         13       -35.3       -38       -36.83       N.N.W. N. by W.         14       -26       -36.5       -31       N.W.         15       -37.5       -42       -39.83       N.         16       -36.5       -42       -39.14       N. by W.         17       -35.5       -40.5       -38.4       N. N. by W. N.W.         18       -27.5       -34.5       -30.57       N. N. by W. N.N.W.         19       -22       -32.5       -27.57       N. by W. N. N.W.         20       -22.5       -27.5       -25.3       N. by W. N. N.W.         21       -19.5       -27       -22.83       N.N.W. N. S.E.         22       -13       -26.5       -18.85       N.E. N.N.W.         23       -23.5       -27.5       -26.57       N.N.W. N. N.W. <td>3-6</td>	3-6	
9	0—1	
10	1-4	
11       — 8.7       —18.3       —11.64       W.N.W. N. by W.         12       —18       —23.5       —20.25       N. by W.         13       —35.3       —36       —36.83       N.N.W. N. by W.         14       —26       —36.5       —31       N.W.         15       —37.5       —42       —39.83       N.         16       —36.5       —42       —39.14       N. by W.         17       —35.5       —40.5       —38.4       N. N. by W. N.W.         18       —27.5       —34.5       —30.57       N. N. by W. N.N.W.         19       —22       —32.5       —27.57       N. by W. N. N.N.W.         20       —22.5       —27.5       —25.3       N. by W. N. N.N.W.         21       —19.5       —27       —22.83       N.N.W. N. S.E.         22       —13       —26.5       —18.85       N.E. N.N.W.         23       —23.5       —31.5       —26.57       N.N.W. N.         24       —23       —34.5       —27.43       W. W. by N. N. N.W.         25       —9.5       —27.5       —20.2       W. Calm. Vble.         26       —9.3       —22       —13.5       S.E. E. E. by N. N	1-6	
12     -18     -23.5     -20.25     N. by W.       13     -35.3     -36     -36.83     N.N.W. N. by W.       14     -26     -36.5     -31     N.W.       15     -37.5     -42     -39.83     N.       16     -36.5     -42     -39.14     N. by W.       17     -35.5     -40.5     -38.4     N. N. by W. N.W.       18     -27.5     -34.5     -30.57     N. N. by W. N.N.W.       19     -22     -32.5     -27.57     N. Vble. S.S.E.       20     -22.5     -27.5     -25.3     N. by W. N. N.N.W.       21     -19.5     -27     -22.83     N.N.W. N. S.E.       22     -13     -26.5     -18.85     N.E. N.N.W.       23     -23.5     -31.5     -26.57     N.N.W. N.       24     -23     -34.5     -27.43     W. W. by N. N. N.W       25     -9.5     -27.5     -20.2     W. Calm. Vble.       26     -9.3     -22     -13.5     S.E. E. E. by N. N.       27     -24     -27.5     -25.54     N.W. by N. N.N.W.	0-2	
13       -35.3       -38       -36.83       N.N.W. N. by W.         14       -26       -36.5       -31       N.W.         15       -37.5       -42       -39.83       N.         16       -36.5       -42       -39.14       N. by W.         17       -35.5       -40.5       -38.4       N. N. by W. N.W.         18       -27.5       -34.5       -30.57       N. N. by W. N.N.W.         19       -22       -32.5       -27.57       N. Vble. S.S.E.         20       -22.5       -27.5       -25.3       N. by W. N. N.N.W.         21       -19.5       -27       -22.83       N.N.W. N. S.E.         22       -13       -26.5       -18.85       N.E. N.N.W.         23       -23.5       -31.5       -26.57       N.N.W. N.         24       -23       -34.5       -27.43       W. W. by N. N. N.W         25       -9.5       -27.5       -20.2       W. Calm. Vble.         26       -9.3       -22       -13.5       S.E. E. E. by N. N.         27       -24       -27.5       -25.54       N.W. by N. N.N.W.	1-6	
14     -26     -36.5     -31     N.W.       15     -37.5     -42     -39.83     N.       16     -36.5     -42     -39.14     N. by W.       17     -35.5     -40.5     -38.4     N. N. by W. N.W.       18     -27.5     -34.5     -30.57     N. N. by W. N.N.W.       19     -22     -32.5     -27.57     N. Vble. S.S.E.       20     -22.5     -27.5     -25.3     N. by W. N. N.N.W.       21     -19.5     -27     -22.83     N.N.W. N. S.E.       22     -13     -26.5     -18.85     N.E. N.N.W.       23     -23.5     -31.5     -26.57     N.N.W. N.     N.W. W. by N. N. N.W.       24     -23     -34.5     -27.43     W. W. by N. N. N.W.       25     -9.5     -27.5     -20.2     W. Calm. Vble.       26     -9.3     -22     -13.5     S.E. E. E. by N. N.       27     -24     -27.5     -25.54     N.W. by N. N.N.W.	8-6	
15     -37.5     -42     -39.83     N.       16     -36.5     -42     -39.14     N. by W.       17     -35.5     -40.5     -38.4     N. N. by W. N.W.       18     -27.5     -34.5     -30.57     N. N. by W. N.N.W.       19     -22     -32.5     -27.57     N. Vble. S.S.E.       20     -22.5     -27.5     -25.3     N. by W. N. N.N.W.       21     -19.5     -27     -22.83     N.N.W. N. S.E.       22     -13     -26.5     -18.85     N.E. N.N.W.       23     -23.5     -31.5     -26.57     N.N.W. N.       24     -23     -34.5     -27.43     W. W. by N. N. N.W       25     -9.5     -27.5     -20.2     W. Calm. Vble.       26     -9.3     -22     -13.5     S.E. E. E. by N. N.       27     -24     -27.5     -25.54     N.W. by N. N.N.W.	7-2	
16     -36.5     -42     -39.14     N. by W.       17     -35.5     -40.5     -38.4     N. N. by W. N.W.       18     -27.5     -34.5     -30.57     N. N. by W. N.N.W.       19     -22     -32.5     -27.57     N. Vble. S.S.E.       20     -22.5     -27.5     -25.3     N. by W. N. N.N.W.       21     -19.5     -27     -22.83     N.N.W. N. S.E.       22     -13     -26.5     -18.85     N.E. N.N.W.       23     -23.5     -31.5     -26.57     N.N.W. N.       24     -23     -34.5     -27.43     W. W. by N. N. N.W       25     -9.5     -27.5     -20.2     W. Calm. Vble.       26     -9.3     -22     -13.5     S.E. E. E. by N. N.       27     -24     -27.5     -25.54     N.W. by N. N.N.W.	6-3	
17	4-7	
18     -27.5     -34.5     -30.57     N. N. by W. N.N.W.       19     -22     -32.5     -27.57     N. Vble. S.S.E.       20     -22.5     -27.5     -25.3     N. by W. N. N.N.W.       21     -19.5     -27     -22.83     N.N.W. N. S.E.       22     -13     -26.5     -18.85     N.E. N.N.W.       23     -23.5     -31.5     -26.57     N.N.W. N.       24     -23     -34.5     -27.43     W. W. by N. N. N.W       25     -9.5     -27.5     -20.2     W. Calm. Vble.       26     -9.3     -22     -13.5     S.E. E. E. by N. N.       27     -24     -27.5     -25.54     N.W. by N. N.N.W.	75	
19     -22     -32.5     -27.57     N. Vble. S.S.E.       20     -22.5     -27.5     -25.3     N. by W. N. N.N.W.       21     -19.5     -27     -22.83     N.N.W. N. S.E.       22     -13     -26.5     -18.85     N.E. N.N.W.       23     -23.5     -31.5     -26.57     N.N.W. N.       24     -23     -34.5     -27.43     W. W. by N. N. N.W.       25     -9.5     -27.5     -20.2     W. Calm. Vble.       26     -9.3     -22     -13.5     S.E. E. E. by N. N.       27     -24     -27.5     -25.54     N.W. by N. N.N.W.	7—3	
20    22.5     -27.5     -25.3     N. by W. N. N.N.W.       21     -19.5     -27     -22.83     N.N.W. N. S.E.       22     -13     -26.5     -18.85     N.E. N.N.W.       23     -23.5     -31.5     -26.57     N.N.W. N.       24     -23     -34.5     -27.43     W. W. by N. N. N.W.       25     -9.5     -27.5     -20.2     W. Calm. Vble.       26     -9.3     -22     -13.5     S.E. E. E. by N. N.       27     -24     -27.5     -25.54     N.W. by N. N.N.W.	17	
21     -19.5     -27     -22.83     N.N.W.     N. S.E.       22     -13     -26.5     -18.85     N.E.     N.N.W.     N.       23     -23.5     -31.5     -26.57     N.N.W.     N.       24     -23     -34.5     -27.43     W. W. by N.     N.       25     -9.5     -27.5     -20.2     W.     Calm.     Vble.       26     -9.3     -22     -13.5     S.E.     E.     E. by N.     N.       27     -24     -27.5     -25.54     N.W. by N.     N.N.W.	4-1	
22	7-4	
23	31	
24	1-5	
25   -9.5   -27.5   -20.2   W. Calm. Vble. 26   -9.3   -22   -13.5   S.E. E. E. by N. N. 27   -24   -27.5   -25.54   N.W. by N. N.N.W.	3-1	
26 - 9.3 -22 -13.5 S.E. E. E. by N. N. 27 -24 -27.5 -25.54 N.W. by N. N.N.W.	14	
27 -24 -27.5 -25.54 N.W. by N. N.N.W.	1-0	
	1-2	
28 -34.5 -40 -39.2 N.N.W. N.W. by W.	4-6	
25   222   25   262   272   271	6-3	
746.85		
<u>-26.68</u>	1	

### stract of

Force.

6-1 0-1 0-1 0-1 4-6 3-6 0-1 1-4 1--6 0-2 1-6 8-6 7-2 6--3 4-7 7—5 7-3 1---7 4-1 7-4 3---1 1-5 3-1 1-4 1-0 1-2 4---6 6-3

## Meteorological Journal for February, 1847.

Barom.	1	Remarks on the Weather, &c.
	Thermo.	
30.459 30.326 30.008	+ 7.6 + 5.3 + 2.6 + 5 + 5.6 + 11. + 12. + 10.3 + 12.6 + 12. + 10.5 + 10. + 12.6 + 13.3 + 7.6 + 7.3 + 6.7 + 8 + 7 + 9.6 + 9.3 + 7 + 6	

236

## FORT HOPE, REPULSE BAY.—Abstract of

Day of the Month.	Temperate taken e four hou	ure of the A ight times i	tmosphere in twenty-	Prevailing Winds.		
Day	Highest.	Lowest.	Mean.	Direction.	Force	
1	deg.m. -30.5	deg.m. 45	deg.m. -37.5	N.byW. Chble. N.W.byN.	0-2	
2	-30.5	-40.5	-35.4	N.W. by N. N.N.W.	2-4	
3	-30	<b>—37</b>	-33.7	N.W. by N. N.N.W.	4-7	
4	-27	-38	32	N. by W. N.W. by N.	4-7	
5	-26	33	-28.4	N. by W. N.W. by N.	8-6	
6	<b>—27</b>	-33	-29.4	N. by W.	8-4	
7	27.5	37	33	N.N. ½ E.	7-5	
8	-25	-31.5	-27.5	N. N. by W. N. N. W.	7-9	
9	-20	-30.5	25.3	N.N.W. N.W. by N.	4-2	
10	-21	-33.5	-27.2	N.W. N.N.W.	1-4	
11	-10.7	-27.5	20	N.W. by N. N. by W.	13	
12	-19.5	-30.5	-23.7	N.N.W. N. N. by W.	8-10	
13	15	-19.5	-16.5	N.N.W.	10—1:	
14	-13.5	15	-14.5	N. by W.	11-7	
15	-11	-19	-14.2	N. N.N.W.	8-5	
16	- 7.7	19	-11.7	N.W. by N. N. by W.	3-6	
17	-24	-30	-26.5	N. W.N.W. W.	1-6	
18	-18.7	-37.5	-29.1	Calm. S.S.E. W.	0-6	
19	-14	-29.5	-21.4	W. Vble.	2-1	
20	-23.5	-32.5	29.1	N.N.W. N. N. by W.	6-4	
21	_23	-29.5	-25.9	W.N.W.	10-7	
22	-16	<b>—27</b>	-21.6	N W. by N. W.	6-1	
23	-16	33	-22.6	N.W. Chble. N. by W.	1-6	
24	-29	-33.5	-30.9	N. by W. N.N.W.	9_7	
25	_27	-35	-30.4	N. by W. N.N.W.	7-9	
26	-26.5	-35.5	-30.6	N. by W.	6-8	
27	-24.5	34	-28.1	N. by W. N.N.W.	6-8	
28	-26	-35	-30.2	N. by W.	2-7	
29	-22	_33	-26.37	N.N.W. N. W.N.W.	8-5	
30	-15	-32	-20.54	N.W. N. by W.	2-6	
31	- 6	-14	8.6	N.N.W. N.W. by N.	7-6	
			811.91			
			-28.1			

Meteorological Journal for March, 1847.

### ract of

Force.
0-2
2-4
4-7
47
86
8-4
75
7—9
4-2
1-4
13
810
10—12
11-7
8-5
36
1-6
0-6
2-1
6-4
10-7
6-1
1-6
9_7

6-8 6-8 2-7 8-5 2-6 7-6

	The	meter and rmometer tached.	Remarks on the Weather, &c.
	Barom	. Thermo	
	30.152	+ 4.3	b. b.
	30.296	6 + 4	b.
	30.268	+ 4.6	b. m. drifting. The wind between noon and 2 P.M. went round
	30.399	+6.3	for a few minutes, and then went back to its old direction.  b. m. drifting.
	30.492	+ 7	b. m. b. c. m. much drift.
	30.63	+11.3	
	30.514	+10.5	
	30.232	+ 7.6	b. c. m. much drift.
	30.194	+ 8	b. b. c.
	30.179	+ 4	b. b. c. cirrus.
	30.305	+ 4.7	b.
	30.449	+ 9.7	b. m. much drift.
	30.089	+ 7	b. q. thick drift.
	30.07	+ 5	b. m. q. b. c. m. much drift.
	30.886	+13	b. c. m. q. b. c. m. o. m. drifting.
	29.578	+12	o. s. b. c. s. b. c. drifting.
	29.814	+ 6.6	b. c. b. q. drifting.
	29.99	+ 4.6	b. c. m. Solar halo with prismatic colours; drifting.
	30.001	+ 5.6	b. m. b. c. cirrus.
i	29.569	+ 8	b. m. b. c. m.
	29.372	+ 3	o. s. o. m. b. m. drifting.
i	29.673	+ 5	b. c. m. q. cirrus.
	29.823	+ 6.7	b. c. m. o. s. Spiculæ; halo with prismatic colours; drifting.
	29.854	+ 3.7	b. m. b. c. m. much drift; door drifted up.
	29.899	+ .7	b. m. c. m. much drift; door drifted up.
	30.196	+ 1.3	b.c. m. drifting.
I	30.046	3	b. m. b. c. m. drifting.
ı	30.161	+1	b. m. c. drifting.
I	30.142	+ 2	b. m. drifting.
l	30.182	+ 3.5	b. c. m. o. m. drifting.
	30.867	+10.6	b. c. m. b. c. s. o. s. drifting.
	- 1		•
ł	ľ	1	

238
FORT HOPE, REPULSE BAY.—Abstract of

Month.	Temperat taken e four hou	ure of the A ight times : irs.	tmosphere in twenty-	Prevailing Winds.		
Nic	Highest.	Lowest.	Mean.	Direction.	Force.	
1	deg.m. — 6.5	deg.m. -18.3	deg.m. 11.57	N.W. by W. W. by N.	3-6	
2	- 0.5	21	- 9.03	W. N.N.W. N.W.	2-4	
3	+ 8	-23.5	- 6.7	Vble. Calm.	10	
4	0	—13	- 4.5	N.W. by N. N.	2-1	
5			-10	N. by W.	5	
6	+11	20	- 5.3	S.	4	
7	+18	9	+ 3.67			
8	+20	- 2	+ 8.3			
9	+ 2	12	_ 5	N.N.W.		
10	+19	15	+ 3.66	Е.		
11	+10	15	- 1.6	E.	1	
2	+16	17	_ 2	S.	1	
3	+21	-11	+ 5.3	N.N.W.		
4	+15	0	+ 6.6	W.		
5	<b>—</b> 7	17	-11.3	N.N.W.	9	
6	10	19	-15.3	N.	9	
7	- 8	22	-16.3	N. '	ł	
8	- 2	-20	12	N.W.		
9	- 5	25	_13.7	N.N.W.		
0	<b>—</b> 5	20	-12.67	N.		
1	0	22	-10.3	N.N.W.		
2	- 8	-22	-13.3	N. by W.		
3	+17	-12	+ 1.67	Vble.	2	
4	- 6	-10	- 4.3	N.W.	••••	
5	+ 7	_ 2	+ 1	N.	İ	
6	+ 5	-10	- 1.6	N.N.W.		
7	+8	_ 5	+ 2	N.N.W.		
8	+10	_ 3	+ 4	N.N.W.		
9	+11	_ 1	+ 4	N.N.W.		
0	+20	- 1	+ 9.6	N.	••••	
		ļ	122.57			
		ľ	<del>- 3.95</del>			

Force.

3-6 2-4 1-0

2-1

## Meteorological Journal for April, 1847.

### Barom.   Thermo.    29.83		Remarks on the Weather, &c.				
b. b. c.  b. b. c.  b. b. c.  b. b. c.  b. b. c.  b. b. c.  b. b. c.  b. b. c.  b. b. c.  colourless rose to 5° only, although freely exposed the sun's rays. At 5 p.m. a faint aurora of an orange colour centre south; alt.5°,  o. m., b. c. s. os.  o. s.  much drift all day.  much drift.  much drift and snow.  thick drift and snow. Some partridges seen.  drifting.  drifting.  drifting.  drifting.  drifting.  drifting.  drifting.  drifting.  drifting.	Thermo.					
29,708 + 4  b. b. c. Barometer not registered after this. Thermometer with colourless rose to 5° only, although freely exposed the sun's rays. At 8 p.m. a faint aurora of an orange colour centre south; alt. 5°, o. in., b. c. s. os.  much drift all day. much drift.  much drift and snow. thick drift and snow. Some partridges seen.  drifting.  drifting.  drifting.  drifting.  drifting.  drifting.  drifting.  drifting.	+10					
much drift all day. much drift.  much drift.  much drift and snow. thick drift and snow. Some partridges seen. drifting. drifting thick. snow and drift. drifting. drifting. drifting.	+ 4					
much drift all day. much drift.  much drift.  much drift and snow. thick drift and snow. Some partridges seen.  drifting.  drifting thick.  snow and drift. drifting. drifting. drifting.		colourless rose to 5° only, although freely exposed to the sun's rays. At 6 p.m. a faint aurora of an orange colour centre south; alt. 5°,  O. In. b. c. s. OS.				
much drift.  much drift and snow. thick drift and snow. Some partridges seen.  drifting.  drifting thick.  snow and drift. drifting. drifting. drifting.	••••	O. S.				
much drift.  much drift and snow. thick drift and snow. Some partridges seen.  drifting.  drifting thick.  snow and drift. drifting. drifting. drifting.						
thick drift and snow. Some partridges seen.  drifting.  drifting thick.  snow and drift. drifting. drifting. drifting.						
drifting.  drifting thick.  snow and drift. drifting. drifting. drifting.		much drift and snow.				
drifting thick.  snow and drift. drifting. drifting.	••••	thick drift and snow. Some partridges seen.				
snow and drift. drifting. drifting. drifting.		drifting.				
drifting. drifting. drifting.		drifting thick.				
drifting.		snow and drift.				
drifting.		drifting.				
drifting.		-				
i i						

240
FORT HOPE, REPULSE BAY.—Abstract of

Day of the Month.	Temperatu taken ti four-hou	are of the A bree times i	tmosphere in twenty-	Prevailing Winds.	
Day	Highest.	Lowest,	Mean.	Direction.	Force.
1	deg.m. +20	deg.m. + 4	deg.m. +11.6	w.	
2	+20	+ 5	+12	N.	••••
3	+17	+ 4	+ 9.3	N. by W.	••••
4	+10	+ 0	+ 3.3	N.N.W.	
5	+10	_ 4	+ 3.67	N.N.W.	
6	+23	0	+ 9.3	Vble. Calm.	1-2
7	+24	- 1.5	+10.5	S.E. E.	2
8	+23	+ 6	+14.8	Vble. E. S.S.E.	1-3
9	+26	+16	+18.5	S.E. E.	2-6
10	+19.5	+12	+15.67	E. by S. E.N.E.	6-10
11	+32.3	+18.5	+24.6	S. by E. S.W. W.N.W.	1-6
12	+25.5	+10	+15.93	N.W.	2-6
13	+25	+ 4.5	+11.5	w.	7-6
14	+33	+18	+23.3	s.w.	
15	+17	+10	+12.67	N.	
16	+15	+ 9	+11.3	N.W.	
17	+20	+15	+17	W.N.W.	
18	+30	+15	+21.67	N.W.	
19	+40	+18	+27.6	S.	
20	+37	+21	+27.3	N.	
21	+28	+18	+21.3	N.	11
22	+22	+16	+18.3	N.	10
23	+25.	+16	+21	N.	10
24	+33	+26	+28.66	N.E.	
25	+43	+23	+30.67	N.E. by N.	İ
26	+31	+24	+27.67	N.N.E.	
27	+28	+21	+24.66	N.	
28	+25	+16	+20	N.W.	
29	+45	+18	+28	S.	
30	+43	+24	+30.67	S.E.	
31	+23	+18	+21	N.	••••
			553.44		
			+17.88		

## bstract of

Force.

2 1-3 2-6 6-10 1-6 2-6 7-6

> 11 10 10

## Meteorological Journal for May, 1847.

Barometer and Thermometer attached.  Barom. Thermo.		Remarks on the Weather, &c.  Newman's improved Cistern Barometer used.  Correction for capacities — 31  Neutral point —30.302, Capillary action +.042, Temperature +60°.					
					• • • •		A snow bird seen.
					••••		drifting.
••••		drifting.					
• • • •		b. c.					
••••	• • • • •	o. s b c. s.					
••••		o. s. An inch of snow fallen.					
••••		0. s. o. o.					
••••	••••	o. s and drifting thick.					
••••	}	o. s. pools of water. Beautiful evening.					
••••		b. c. drifting.					
••••		b. c. o. m.					
••••		fine weather.					
••••		thick weather.					
		Much snow drift.					
• • •	• • • •	Much snow and snow drift.					
•••	••••	Much snow drift.					
		Snow and drift until evening.					
		Cloudy with snow.					
		Strong gale with drift.					

242
FORT HOPE, REPULSE BAY.—Abstract of

Day of the Month.	Temperat taken ti four hou	ure of the A hree times i	tmosphere in twenty-	Prevailing Winds.		
Day	Highest.	Lowest.	Mean.	Direction.	Force.	
1	deg.m. +25	deg.m. +12	deg.m. +19.3	s.		
2	+35	+17	+25.3	N.	1	
3	+26	+14	+20	N.		
4	+32	+14	+21.7	N.W.		
5	+29	+18	+22	N.W.		
6	+43	+21	+28.3	Vble.		
7	+28	+18	+22	N.		
8	+30	+16	+22.7	N.		
9	+38	+24	+30.6	N.N.W. and Vble.	3-5	
10	+39	+26	+31.3	N. and N.N.E.	1-3	
11	+34	+28.5	+30.8	Vble. N.	1-6	
12	+35	+26.5	+30.7	N. by W.	6-8	
13	+37	+27	+32.3	N.	5-7	
14	+40	+29.5	+34	N. by E.	2-4	
15	+43.5	+26	+35.5	E. Vble. S.W.	23	
16	+39.5	+36	+37.3	N: N.W.	4-2	
17	+37	+30.5	+34	E. by S. S.E.	3—1	
18	+38.5	+32.5	+34.67	E. N.E.	25	
19	+34.5	+31	+32.5	N.N. by W.	7—9	
20	+37	+33.5	+34.8	W.N.W.	10-11	
21	+45.5	+33	+37.66	W. by N. S.E.	9-6-5	
22	+40.5	+32	+35.1	N. N.N.W. N.W.	8-7	
23	+42	+32.5	+36.2	W·N.W.	6-4-2	
24	+46.5	+33	+38.73	Calm. Vble. S.E.	0-2	
25	+36.7	+32.5	+34.23	E. by S.	3-4	
26	+37	+31.3	+33.66	E.S E. E. by N. N.E.	6—9	
27	+34.3	+31	+32.6	N.W. W.N.W.	10-11	
28	+34	+31.5	+32.83	W. W. by N. W.N.W.	9—8	
29	+37.3	+33.7	+35	N.W. N.W. by W.	10-8-0	
30	+41	+32.3	+35.6	W.N.W. N.W. N.	7—8	
			942.51			
		1				
1	,		+31.38			

## bstract of

Force.

3--5 1--3 1-6 6-8 5-7 2--4 2--3 4-2 3--1 2--5 7-9 10-11 9-6-5 8-7 6-4-20--2 3-4 6--9 10-11 9--8 10-8-0 7-8

Meteorological	Journal for	June,	1847.

The	ometer and ermometer attached.	Remarks on the Weather, &c.
Barom	Therm	
••••	••••	A strong gale.
29.480 29.817 80.289 80.14 90.147	+37 +49 +40 +40,3 +46.5	h. c. m. Arrived at the house from our journey at 8h. 20m. A.M. by watch, or 7h. 20m. true time. b. c. o. s. o. s. o. p. s. o. p. s. o. b. c. p. sleet. b. c. b. c. p. o. r. First rain this spring. o. r. o. f. o. r. s. o. r. o. p. r. b. c. b. c. p. r. b. c. b. c. q. o. r. o. h. c. p. s. Showers of snow and sleet during the night. o. h. c. Saw sun at midnight, lower limb touching the high b. c.
0.04 9.68 9.273 9.39 9.488	+40 +38.7 +37 +35.6 +40	o. o. f. A few flakes of snow falling. o. s. o. w. s. Half inch of snow during the night. Wet snow. o. s. o. p. s. q. From 6 to 8 inches of snow during the night. b. c. q. o. s. q. o. p. s. q. b. c. q. b. c. p. s.
0.61	+38	o. s. b. c. p. s. q. b. c. p. r. q. Wet snow.

244
FORT HOPE, REPULSE BAY.—Abstract of

of the onth.	Temperature of the Atmosphere taken three times in twenty-four hours.			Prevailing Winds.		
Day	Highest.	Lowest.	Mean.	Direction.	Force.	
1	deg.m. +39	deg.m. +29.3	deg.m. +33.6	N.N.W. N. by W. N.	46	
2	+38	+31.3	+34.6	N. N.W. by N. N.W.	7—4	
3	+46.5	+32	+38.17	W. Calm.	7-6-0	
4	+35.5	+33	+34.1	N.E.	6-5-4	
5	+45.5	+35	+39.8	W.	5-3-6	
6	+46	+34	+39.17	W.N.W. N. by W. Chble.	70	
7	+49	+38	+43	E. by S. S.E. Calm.	2-4-0	
8	+51	+35	+42	E. E.S.E. E.	3-5-1	
9	+48.7	+32.3	+38.7	N. Vble. E.	5-2	
10	+41	+35	+37.17	E.S.E.	5-6	
11	+36	+33	+34.5	E. by N. Calm.	4-3-0	
12	+39.3	+35	+36.7	N. N. by E.	3-5-6	
13	+38	+33.5	+35.6	N. by W. N.	89	
14	+38	+33.7	+35.23	N.	9	
15	+42.5	+34	+37.2	N. by W.	9-10	
16	+39	+35.3	+37.7	N. Calm.	10-7-0	
17	+46	+36	+42.5	N.N.W. W. by N.	8-5-3	
18	+43	+35	+39.5	Vble. Calm.	3-4-0	
19	+47.3	+36	+41.6	N.W.	5-6-3	
20	+55.5	+41	+46.9	N.N.W. N.W. Calm.	3-5-0	
21	+57	+44	+49.17	N. Vble. N.N.W.	4-1-3	
22	+47	+40	+42.5	Calm. N.N.W.	065	
23	+49.3	+38.5	+43.26	N.N.W. N. N. by W.	8-7-8	
24	+48	+36.5	+41.9	N. N.W. by N.	9-7-3	
25	+52	+36	+43.16	N.W. Calm.	6-4-0	
26	+43	+38	+40.2	S.S.E. E.S.E. E.	2-6	
27	+51.5	+40	+44.17	N.E. Calm.	5-3-0	
28	+60	+45	+51.8	W. W.N.W. W. by S.	2-3-2	
29	+53.5	+47	+50.2	N.	4-3-1	
30	+55	+38.3	+46.6	W. by N. N.	4-8-10	
31	+48	+37.5	+42.5 1285.4	N, by W.	3-8-5	
			+41.46		1	

## stract of

Force.
46
7—4
7-6-0
6-5-4
5-3-6
70
2-4-0
3-5-1
5—2
56
4-3-0
3-5-6
89
9
9—10
10-7-0
8-5-3
3-4-0
5-6-3
3-5-0
4-1-3
0-6-5
8-7-8
9-7-3
6-4-0
2-6
5-3-0
2-3-2
4-3-1
4-8-10

3-8-5

## Meteorological Journal for July, 1847.

				Jor July, 1047.			
	Barometer and Thermometer attached.		ıd r	Remarks on the Weather, &c.			
	Bare	om. The	r.10.				
	29.7		9,83	b. c. p. s. a little frost during the night.			
	1	29.838 +35		b. c.			
	29.9	a.   ' -		b. c. a beautiful night.			
	29.8			o.p. o.f. p.r. o. sleet.			
	30.0	, ,	- 1	b. c.			
	30.12	1 '	!	b. c. b. c. q. Ther. at midnight +35°; coat of ice on pools where there is snow.			
	30.21	1	.5	where there is snow.  b. c.			
	30.18	1 '		b. c.			
	30.21		.3	o. b. c. o.			
ı	30.02	,		o. b. c. o.			
	29.82	,		p. r. f. o. f. w. o. Heavy rain during the night; wet fog and showers of rain.			
I	29.80	$2 \mid +40$		showers of rain.  o. f. p. r. o. w. f.			
I	29.938	-   100	- 1	o. f. p. r. o. f. o. p. r. q.			
l	29.968			r. o. b. c. o.			
	29.905	5 +41.		O. b. C. O. r. A great annull.			
	29.865	+44.	2	River this morning; sleet.  p. w. s. q. o. s. b. c. Snow showers all night; ther. at 6 p. M. +45°.			
	29.902	+47.	2   ,	o. b. c. at 5 p.m. Ther. at +54°.			
			1	b. c. b. c. o.			
	29.716	1		b. c. q.			
	29.714	+56	,	2). c.			
	29.776	+54.	5   b	D. C.			
	29.794	+46.5		b. c. p. r. b. c.			
	29.791	+46		b. c. p. r. b. c.			
:	29.858	+45.8		. c.			
;	29.967	+53	Ь	· c.			
2	29.815	+47.2	- 1	. c. b. c. q.			
2	9.917	+49		. c.			
3	0.038	+53.5	1	· · · · · · · · · · · · · · · · · · ·			
3	0.113	+56.8	ı	c.			
3	0.017	+49	1	C. D. r. The harometer C. I.			
3	0.102	+51.5	b.	c. p. r. The barometer fell some hundredths lower than when registered at 6 A.M., but immediately began to rise as soon as the wind changed to the north. C.			

246
FORT HOPE, REPULSE BAY.—Abstract of

Day of the Month.		are of the A hree times i		Prevailing Win	ds.
Day	Highest.	Lowest.	Mean.	Direction.	Force.
1	deg.m. +52	deg.m. +40	deg.m. +44.8	N.	4-6-3
2	+56	+⋅40	+47.7	N.N.W.	6-2-1
3	+49	+44.5	+46.2	N.W. N.N.W.	6-7-5
4	+41	+34.7	+36.9	N.N.W. N.	9-8
5	+54	+34	+62.5	N. N. by W.	763
6	+50	+46.5	+49.8	Vble. W.S.W.	3
7	+59.3	+43.5	+49.3	S.W. Calm.	4-5-0
8	+49.5	+42	+45.5	Vble. N.W.	1-2-6
9	+44.5	+37.	+39.83	N. N.W.	8-6-4
10	+37.5	+35		N.	9-10-8

247

tract of

Force.

4-6-3 6-2-1 6-7-5 9-8 7-6-3 3 4-5-0 1-2-6 8-6-4 9-10-8

## Meteorological Journal for August, 1847.

Theri	neter and nometer nehed.	Remarks on the Weather, &c.			
Barom.	Thermo.	weather, ac.			
30.054 30.057 30.051 29.93 30.169 30.124 30.035 29.806 29.882 29.732	+56 +56.5 +48.5 +41.5 +46.5 +54 +61 +54 +47 +43	b. c. b. c. b. c. c. q. p. r.; at 5 p. m. a heavy squall and showers of rain. b. c. q. p. s. b. c.; frost last night. b. e. Ther. at 5 p. m. +62°—; all the large and deep lakes still covered with ice. b. c. q. o. p. r. b. c. q. o. r. s. s. b. c.			

Figures and Letters used for denoting the state of the Weather and the force of the Wind, as recommended by Captain (now Admiral) Beaufort.

0-Calm.

1-Light air.

2-Light breeze.

3-Gentle breeze.

4-Moderate breeze.

5-Fresh breeze.

6-Strong breeze.

7—Moderate gale. 8—Fresh gale.

9-Strong gale.

10-Whole gale.

11—Storm. 12—Hurricane.

b.—Blue sky.

c .- Cloudy.

d.—Drizzling rain. f. - Foggy.

g.—Gloomy dark weather. h.—Hail

1.- Lightning

m.—Misty hazy atmosphere.

o.-Overcast.

p.-Passing temporary showers.

q. - Squally.

r .- Rain -continued rain.

s -Snow.

t .... Thunder.

u.- Ugly, threatening appearance of the weather.

v.-Visibility of distant objects whether the sky be cloudy or not.

w .- Wet dew.

. -- Under any letter indicates an extraordinary degree.

#### LIBRARY OF

## AUSTRALIAN TRAVELS, &c.

PUBLISHED BY T. AND W. BOONE,

29, NEW BOND STREET.

Now really, in 2 vols. 8vo. with numerous Plates, some coloured,

#### NARRATIVE OF AN EXPEDITION

INTO

#### CENTRAL AUSTRALIA,

BY ORDER OF HER MAJESTY'S GOVERNMENT,

DURING THE YEARS 1844, 5, 6,

#### With Notices of the Colony of South Australia.

BY CAPTAIN CHARLES STURT,

LATE 39TH REGT.

COLONIAL TREASURER, AND

AUTHOR OF "TWO EXPEDITIONS INTO SOUTHERN AUSTRALIA."

The character of the far interior of Australia had long been a most interesting

geographical problem, many imagining the centre to be occupied by a large inland sea, others conjecturing that it was an arid desert, which opinion was further

the weather. ther the sky

e of the

ended by

xtraordinary

CH-STREET.

strengthened by Mr. Eyre's unsuccessful endeavour to penetrate higher than the 29th degree of latitude in his expedition during the years 1840 and 1. Captain Sturt, so appropriately denominated the "Father of Australian Discovery," in consequence of being the first traveller to explore the rivers Murray, Murrumbidgee, Bogan, and Castlereagh, volunteered to conduct a party into the interior to determine this important question. With the approbation of Lord Stanley, the Colonial Minister, he accordingly started in the year 1844, and, after a series of unparalleled privations, succeeded in reaching the centre of the Continent in a line direct north of Adelaide. The journal of this perilous Expedition gives an account of the remarkable Stony Desert, the bed of Lake Torrens, descriptions of the Natives and their villages, and the discovery of several small rivers, &c.; added to which, his observations and collections on the Natural History have since been arranged by R. Brown, Esq. and J. Gould, Esq. in the form of an Appendix.

<sup>&</sup>quot;The details of this romantic and perilous Expedition are replete with interest. From the numerous and lengthened expeditions he has undertaken, and the general intelligence and scientific skill he brings to hear upon the question, we know of no recent traveller in Australia whose opinions are entitled to more weight.—The portion of the work which refers to the Colony of South Australia is particularly valuable to intending emigrants."—Morning Herald.

#### JOURNALS OF EXPEDITIONS OF DISCOVERY

IN

#### NORTH-WEST AND WESTERN AUSTRALIA,

DURING THE YEARS 1837, 1838, AND 1839,

Under the Authority of her Majesty's Government.

With Observations on the Agricultural and Commercial Capabilities and Prospects of several newly-explored fertile Regions, including

#### AUSTRALIND,

and on the Moral and Physical Condition of the Aboriginal Inhabitants, &c. &c.

BY GEORGE GREY, Esq., LATE CAPTAIN 83RD REGT.

With Two large Maps by J. Arrowsmith, and numerous Illustrations, some coloured, in 2 vols. 8vo.

"It is not with the slightest hope of satisfying curiosity, or to anticipate the interest which the public in general, and geographers especially, always feel in enterprises of this nature, but merely to give such a sketch of the principal features of the expedition us may serve to direct those who are desirous of obtaining information respecting a portion of this remarkable country—hitherto only visited by Tasman, Dampier, Baudin, and King, and never before, we believe, penetrated by an European—to look forward to the detailed journals of the spirited officers who had the conduct of the expedition."

From Geographical Transactions.

A great portion of the country described in this Journal has never before been visited by any European. The Eastern coast of Short's Bay was for the first time seen and explored during the progress of these expeditions.

- "We have rarely seen a more interesting book; it is full of splendid description and startling personal adventure; written in a plain, manly, unaffected style."—Examiner.
- "It is impossible to have perused these highly interesting and important volumes without being inspired with feelings of warm admiration for the indomitable perseverance and heroical self-devotion of their gallunt and enterprising author. Setting aside the vastly important results of Captain Grey's several expeditions, it is hardly possible to conceive narratives of more stirring interest than those of which his volumes are for the most part composed."—United Service Gazette.
- "We have not read such a work of Travels for many years; it unites the interest of a romance with the permanent qualities of an historical and scientific treatise."—Atlas.
- "We recommend our readers to the volumes of Captain Grey, assuring them they will derive both amusement and instruction from the perusal."—Times.
- "This is a work deserving high praise. As a book of Travels it is one of the most interesting we remember to have met with."—Westminster Review.
  - "A book which should be in every lending library and book-club."

Englishman's Magazine. "The contents of these interesting volumes will richly repay an attentive perusal."

Emigration Gazette. "These narratives are replete with interest, and blend information and amusement in a very happy manner."—Australian Magazine.

RY

RALIA,

s and Prospects

tants, &c. &c.

REGT.

Illustrations,

ipate the interest in enterprises of of the expedition tion respecting a Dampier, Baudin, to look forward the expedition." cal Transactions. efore been visited

l description and le."—Examiner. portant volumes

st time seen and

mitable perseveauthor. Setting tions, it is hardly hich his volumes

es the interest of rentise."—Atlas. suring them they

one of the most

nb."
nan's Magazine.
eutive perusal."
pration Gazette.
and amusement

Just published, in 1 vol. 8vo. with Plates and Woodcuts,

#### JOURNAL

OF AN

### OVERLAND EXPEDITION IN AUSTRALIA,

FROM

#### MORETON BAY TO PORT ESSINGTON.

A distance of upwards of 3000 miles.

#### BY DR. LUDWIG LEICHHARDT.

N.B. A large 3 sheet Map of the Route by J. Arrowsmith is published, and to be had separately in a Case, price 9s.

#### OPINIONS OF THE PRESS.

- "A work of unquestionable merit and utility, and its autior's name will justly stand high upon the honourable list of able and enterprising men, whose courage, perseverance, and literary abilities have contributed so largely to our knowledge of the geography and productions of our distant southern colonies."—Blackwood's Mag.
- "For the courage with which this lengthened and perilous journey was undertaken, the skill with which it was directed, and the perseverance with which it was performed, it is almost unrivulled in the annals of exploring enterprise. It richly deserves attention."—Britannia.
- "The narrative in which he relates the results of this remarkable journey, and the extraordinary fatigues and privations endured by himself and his fellow travellers, is not merely valuable for its facts, but full of absorbing interest as a journal of perilons adventures."—Atlas.
- "The volume before us comprises the narrative of one of the most remarkable enterprises ever planned by man's sagacity and executed by man's courage and endurance. To our minds there is in every point of view an inexpressible charm in such a book as this. It not merely narrates to us the opening of a new material world for human enterprise and selentific investigation, but it makes more clearly known to us the wondrous powers and capacities of human nature. We recommend it to our readers as a work scarcely less remarkable for the extraordinary enterprise recorded in it, than for the simplicity and modesty with which it is related."—Morning Herald.
- "The result of his enterprise was thoroughly successful. It has added not a little to our existing stock of knowledge in the various departments of natural history, and has made discovery in districts before untrodden, of an almost boundiess extent of fertile country."—Examiner.
- "The most striking feature in the expedition is its successful accomplishment, which is of itself sufficient to place Dr. L. in the first rank of travellers. How much Dr. L. has added to geographical discovery can only be felt by an examination of the admirable maps which accompany the volume. These have been deduced on a large scale from the traveller's sketches by Mr. Arrowsmith, and engraved with a distinctness of execution, and a brief fulness of descriptive remark which leave nothing to be desired."

Lately published, in 2 vols. 8vo. cloth, with 8 Maps and Churts, and 57 Illustration BY COMMAND OF THE LORDS COMMISSIONERS OF THE ADMIRALTY.

#### DISCOVERIES IN AUSTRALIA

OF THE

VICTORIA, ADELAIDE, ALBERT, AND FITZROY RIVERS, AND EXPEDITIONS INTO THE INTERIOR:

DUBING THE

VOYAGE OF H.M.S. BEAGLE.

BETWEEN THE YEARS 1837 AND 1843: ALSO

A NARRATIVE OF THE VISITS OF H.M.S. BRITOMART. COMMANDER OWEN STANLEY, R.N., F.R.S.

TO THE ISLANDS IN THE ARAFURA SEA.

BY CAPT. J. LORT STOKES, R.N.

"The whole narrative is so captivating, that we expect to find the work as much in demand at circulating libraries as at institutions of graver pretensions."-Colon. Gaz.

"We have to thank Capt. Stokes for a most valuable work, one that will place his name by the side of Vancouver, Tasman, Dampler, and Cook."-New Quar. Review.

"The science of Navigation owes a deep debt to Captain Stokes. The information contained in the present volumes must render them an invaluable companion to any ship performing a voyage to that part of the world."-Foreign Quarterly Review.

" Every part of it is full of matter, both for the general and scientific reader. With the acts of throwing the lead, taking angles, &c. lively anecdotes and pleasing ideas are constantly associated, so that we very much doubt whether any reader will lay aside the book, large as it is, without regret. In some parts you have all the breathless excitement of a voyage of discovery, and sail up new rivers, and explore new lands, while elsewhere your thoughts are directed to the tracks of commerce and political speculation. Altogether the work is a charming specimen of nautical litera-ture, written in a pure, flexible, terse, and elegant style, and bespeaks everywhere in the author a mind endued with very high moral and intellectual qualities."-Fraser's Mag.

"While these volumes must prove of great value to the maritime profession, to the geographer, and to emigrants, they cannot fail to be perused with Interest by readers in general."-Athenœum.

"We cannot, in noticing these two ably written and interesting volumes, insist too strongly upon their importance alike to the mariner, the geographer, and the general reader. The author is a man of considerable merit, a shrewd observer of men and things, and who was fitted by nature and inclination to conduct these researches into the vast unknown continent whither he proceeded with enterprise and spirit. These volumes contain a fund of interesting matter, and we warmly recommend this valuable addition to our literary and scientific stores to the attention of the public."

"The contents of these volumes, rich, varied and full of interest, will be their best recommendation. For scientific accuracy, they will be highly valued by the geographer and navigator, while they will be read for merc amusement by the public at large.

Sunday Times.

7 Illustration

TY.

RIVERS,

ITOMART,

A.

work as much in s."—Colon. Gaz. hat will place his o Quar. Review.

The information

ompanion to any

rly Review.

fic reader. With nd pleasing ideas ny reader will lay ve all the breath-and explore new f commerce and f nautical literateverywhere in the "--Fraser's Mag.

profession, to the sterest by readers

lumes, insist too, and the general rver of men and e researches into nd spirit. These mend this valuaf the public."

Sentinel.
will be their best
y the geographer
blic at large."

Sunday Times.

#### THE EASTERN ARCHIPELAGO.

By Permission of the Lords Commissioners of the Admiralty.

Now ready, in 2 vols. 8vo. with numerous Maps, Plates, and Woodcuts,

#### NARRATIVE

OF THE

#### SURVEYING VOYAGE OF H.M.S. FLY,

UNDER THE COMMAND OF

CAPTAIN BLACKWOOD, R.N.

IN TORRES STRAIT, NEW GUINEA, AND OTHER ISLANDS
IN THE EASTERN ARCHIPELAGO;

TOGETHER

WITH AN EXCURSION INTO THE INTERIOR

OF THE

EASTERN PART OF THE ISLAND OF JAVA,

DURING THE YEARS 1842 TO 1846.

BY J. BEETE JUKES, M.A.

NATURALIST TO THE EXPEDITION.

#### OPINIONS OF THE PRESS.

"We must congratulate Mr. Jukes on the value of his publication. Scientific without being abstruse, and picturesque without being extravagant, he has made his volumes a striking and graceful addition to our knowledge of countries highly interesting in themselves, and assuming hourly importance in the eyes of the people of England."—Blackwood's Magazine.

"To transcribe the title-page of this book is sufficient to attract public eurlosity towards it—to peruse the book itself is to be rewarded with the knowledge of a mass of information in which complete confidence can be reposed, for, from the first page to the last, it is apparent that the main object with Mr. Jukes is to tell all that he knows and believes to be true, rather than to win fuvour from his readers by his manner of telling it. There is not a pretty phrase, an exaggeration, nor an invention in the two volumes of Mr. Jakes; all is plain unadorned fact, and because it is so, is deserving, not merely of perusal, but of study. Such are the recommendations of Mr. Jakes' pages to the public, and all who desire to see truth united with novelty will peruse them."—Morning Herald.

"Mr. Jukes has been most judicious in his selection of topics whereon to dwell in his narrative, and he describes with great vivacity and picturesque power. There is much novelty and freshness in his book, and much valuable information."

Daily News.

"There are very few pages in the work which are not readable and entertaining."

Marving Post.

"Captain Blackwood having waived his right of authorship, the narrative of the voyage has been undertaken by Mr. Jukes, favourably known by an agreeable and informing book on Newfoundland, nor will the present work detract from his reputation. The narrative is well planned, pleasantly written, and full of matter."

"A great deal was seen, and Geography, Topography, Geology, Natural History, Ethnology, Philology, and Commerce may all be benefited by the work before us."

"Mr. Jukes has performed his portion of the work with great ability, sparing no pains in the working up of his abundant material, so as to make it a book of science, as well as a book of amusement."—Critic.

"Although a professed man of science, he has described what he saw in a lucid and untechnical manner, so that his work will be found interesting to the ordinary reader, while it is equally valuable to the scientific. The amount of information conveyed is very great."—Midland Herald.

In 2 vols. 8vo. with Maps and numerous Plates,

#### JOURNALS OF EXPEDITIONS OF DISCOVERY

INTO

#### CENTRAL AUSTRALIA,

AND

OVERLAND FROM ADELAIDE TO KING GEORGE'S SOUND,

IN THE YEARS 1840-1;

Sent by the Colonists of South Australia,

WITH THE SANCTION AND SUPPORT OF THE GOVERNMENT:

#### INCLUDING

An Account of the Manners and Customs of the Aborigines, and the state of their relations with Europeans.

#### BY EDWARD JOHN EYRE,

RESIDENT MAGISTRATE, MURRAY BIVER, NOW LIEUT.-GOVERNOR OF NEW EXALAND.

- \* \* The Founder's Medal of the Royal Geographical Society was awarded to Mr. Eyre for the discovery of Lake Torrens, and explorations of far greater extent in Australia than any other traveller, a large portion never having been previously traversed by civilized man.
- "His narrative of what he did and overcame, is more like the stirring stories of Park and Bruce than the tame and bookish diffuseness of modern travellers. Nothing short of a perusal of the volumes can enable our readers to appreciate this book."—Spectator.
- "We might easily extract much more from Mr. Eyre's volumes of interest to the reader, but our limits circumscribe us. We therefore bid farewell to them, with the recommendation to the public, not to overlook a work which, though it records the failure of a great enterprize, is yet full of matter, which proclaims it of value."

  Atlas.
- "Mr. Eyre writes with the plain unaffected earnestness of the best of the old travellers."—Examiner.
  - "An intensely interesting book."-Tablet.
- "We must now close these interesting volumes, not, however, without expressing our high approval both of the matter they contain, and of the manner of their compilation. We rise from the perusal of them with a feeling similar to that which follows the enjoyment of a pleasant work of fiction."—Critic.

reet.

VERY

A,

s sound,

NMENT:

and the state

EKALAND.

was awarded of fur greater er having been

rring stories of tern travellers. appreciate this

interest to the them, with the ugh it records is it of value."

Atlas.

est of the old

out expressing of their comto that which In 1 vol. 8vo. cloth, with large Map by Arrowsmith, and numerous illustrations,

#### SOUTH AUSTRALIA AND ITS MINES,

With an Historical Shetch of the Colony, under its several Administrations, to the Period of Captain Grey's Departure.

#### BY FRANCIS DUTTON.

"The best work which has yet issued from the press, descriptive of the resources and management of this thriving colony."—Mining Journal.

"We have here a well-timed book. South Australia and its Mines are now objects of great interest; and Mr. Dutton's plain, unadorned recital, contains just what the intending emigrant, or the mercantile inquirer, will rejoice at having placed within his reach."—Colonial Gazette.

#### COLONIZATION;

#### PARTICULARLY IN SOUTHERN AUSTRALIA,

WITH SOME REMARKS ON SMALL FARMS AND OVER POPULATION.
BY MAJOR-GENERAL SIR CHARLES JAMES NAPIER, K.C.B.

Author of "The Colonies; particularly the Ionian Islands"

In 1 vol. 8vo. price 7s. boards.

"We earnestly recommend the book to all who feel an interest in the welfare of the people."—Sun.

In 1 vol. post 8vo. price 5s. 6d.

### HINTS FOR AUSTRALIAN EMIGRANTS,

WITH

ENGRAVINGS AND EXPLANATORY DESCRIPTIONS
OF THE WATER RAISING WHEELS,

AND MODES OF IRRIGATING LAND IN SYRIA, EGYPT, SOUTH AMERICA, ETC.

### BY PETER CUNNINGHAM,

SURGEON, R.N.

Author of " Two Years in New South Wales," &c.

"The mere name of Mr. Cunningham affords an ample guarantee for the value of any work to which it may be prefixed; and, "to all whom it may concern," we can confidently recommend this remarkably neat little volume as replete with practical information. Its numerous illustrative engravings in wood are executed in a very superior style."—Naval and Military Gazette, October 23rd, 1841.

In 1 vol. 8vo. Map and Plates, cloth, price 12s.

#### AUSTRALIA,

FROM PORT MACQUARIE TO MORETON BAY,

WITH

Descriptions of the Natives, their Manners and Customs, the Geology,

Natural Productions, Fertility, and Resources of that Region.

First explored and surveyed by order of the Colonial Government.

#### BY CLEMENT HODGKINSON.

"The work before our consideration contains certain details connected with the portion of Australia, described in it, which will prove of first-rate importance to the colonist and emigrant, since they are evidently derived from practical experience. Throughout this unpretending little work we trace great honesty of purpose, and a disposition to state no more than the bare facts as they presented themselves."

New Quarterly Review.

Just published, in 2 vols. 8vo. with a large Map,

### AN HISTORICAL.

### POLITICAL AND STATISTICAL ACCOUNT

OF THE

## ISLAND OF CEYLON.

BY CHARLES PRIDHAM, Esq.

AUTHOR OF

"THE MAURITIUS AND ITS DEPENDENCIES."

"—— All these events will be found fully set forth in the volumes under notice, which are certainly far superior as a history of Ceylon to any other that has yet appeared. The reader will also find in these pages curious and original information respecting the habits, manners and customs of the Cingalese, which he may look for in vain in similar publications. Every portion of this valuable work teems with information of a precise and important character."—Observer.

"Those who seek information on the subject of Ceylon, will find his book a great storehouse of facts."—Economist.

treet.

Y,

the Geology, egion.

vernment.

pected with the portance to the cal experience. purpose, and a selves."

rly Review.

COUNT

Q.

under notice, that has yet al information may look for k teems with

book a great

JUST PUBLISHED,

## A SERIES OF TEN COLOURED VIEWS,

TAKEN DURING THE ARCTIC EXPEDITION OF HER MAJESTY'S SHIPS

## ENTERPRISE and INVESTIGATOR,

UNDER THE COMMAND OF

CAPTN. SIR JAMES C. ROSS, Kt. F. R. S.,

IN SEARCH OF

CAPTN. SIR JOHN FRANKLIN, Kt. K.C.H.,

## Drawn by Lieut. W. H. BROWNE, R.N.

LATE OF H. M. S. ENTERPRISE,

With a Summary of the Arctic Expeditions in search of Sir John Franklin.

Dedicated, by Special Permission,

TO THE LORDS COMMISSIONERS OF THE ADMIRALTY.

Price, in a Cover ...... 16s.
Handsomely bound ..... 21s.

LONDON.

ACKERMANN & CO., 96, STRAND,

By Appointment to H. M. THE QUEEN, H. R. H. PRINCE ALBERT, H. R. H. THE DUCHESS OF KENT, and the ROYAL FAMILY.

## OPINIONS OF THE PRESS.

THE extreme interest evinced by the public would be likely to secure a welcome for these views if their execution had been less felicitous than it is. The Party arriving at the Southern Depôt is footfally grand.
is fearfully grand.————————————————————————————————————
Such are these ten extraordinary views; revealing scenes which are enough to appal the stoutest hearts. We seem to ask of these mountains of thick-ribbed ice "are our countrymen hidden from us by your fantastic forms?" &c.——
LITERARY GAZETTE.
We do not remember ever being so powerfully impressed with the sublimity of portfolio drawings as with some of these views of the icy Polar Regions of the trackless North.
United Service Gazette.
————We do not speak of it as a work of art merely, but of the evident truth of delineation, of local colouring, and atmospheric effects.————————————————————————————————————
This is a work which will no doubt meet with general patronage—giving a vivid idea of the frozen regions.
Bell's Life.
Ten of the most interesting views which scenery can furnish.
ATLAS.
Perhaps the most attractive, as well as most effective, is Noon in Mid-Winter, and conveys the most solemn nctions of the Polar Regions. This portfolio is the novelty of the season.
CRITIC.

ic would be ion had been athern Depôt

ealing scenes em to ask of men hidden

ly impressed these views


erely, but of atmospheric

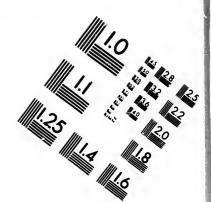
vith general

scenery can

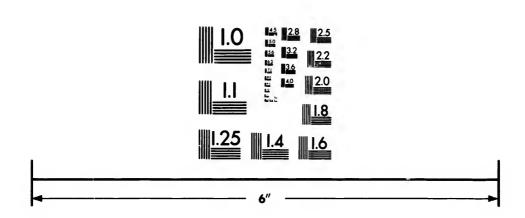
effective, is tions of the n.———

[P. T. over.]





# IMAGE EVALUATION TEST TARGET (MT-3)



Photographic Sciences Corporation

23 WEST MAIN STREET WEBSTER, N.Y. 14580 (716) 872-4503

STATE OF THE STATE



